## VIRGINIA DEPARTMENT OF TAXATION

## ANNUAL REPORT

## FISCAL YEAR 2005



## VIRGINIA DEPARTMENT OF TAXATION

#### ANNUAL REPORT

## FISCAL YEAR 2005

Report of the Tax Commissioner to the Governor of the Commonwealth of Virginia

The Honorable Mark R. Warner, Governor

The Honorable John M. Bennett, Secretary of Finance

Kenneth W. Thorson, Tax Commissioner

## **Table of Contents**

Net Revenue Collections and Expenditures
Net Revenue Collections and Department of Taxation Expenditures
Collections by Tax subject
Section 1 - Individual Income Tax
Table 1.1 - Individual Income Tax Liability
Table 1.2 - Virginia Adjusted Gross Income (VAGI), Total Exemptions, and Total Taxable Income
Table 1.3 - Total Deductions
Table 1.4 - Number and Class of Returns by VAGI Class
Table 1.5 - Number and Class of Exemptions by VAGI Class
Table 1.6 - VAGI by Locality and Income Level
Table 1.7 - Total Exemptions, Deductions, and Number of Returns by Filing Status and Locality
Table 1.8 - Total Net Taxable Income, Amount Taxed at Each Tax Rate, and Total Income Tax Liability by Locality
Table 1.9 - Set-Off Debt Transferred to Agencies
Table 1.10 - Refund Match Totals
Table 1.11 - Refund Check-Offs
Section 2 - Corporate Income Tax
Table 2.1 - Corporate Income Tax Liability
Table 2.2 - Number of Corporate Returns, Taxable Income and Tax Liability

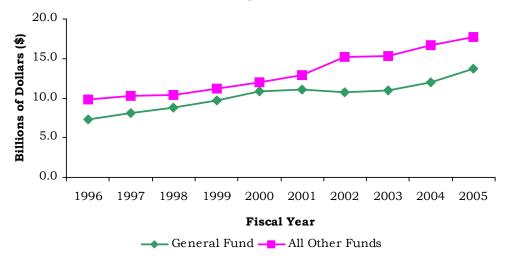
## Table of Contents, continued

Section 3 – Retail Sales and Use Tax	
Table 3.1 - State and Local Retail Sales and Use Tax Collections	29
Table 3.2 - Taxable Sales by Category	30
Table 3.3 - Taxable Sales, Five Most Recent Taxable Years	32
Table 3.4 - Sales Tax Distribution by Locality	33
Table 3.5 - Motor Fuel Sales Tax, Five Most Recent Fiscal Years	35
Section 4 - Other State Taxes	
Table 4.1 - Miscellaneous Tax Collections - General Fund	36
Table 4.2 - Miscellaneous Tax Collections - Special Funds	37
Table 4.3 - Bank Franchise Tax Assessment Statement	39
Table 4.4 - Bank Franchise Tax Net Revenue Collections	39
Table 4.5 - Recordation Tax and Deeds of Conveyance Revenue  Collections by Locality	40
Section 5 - Local Property Taxes	
Table 5.1 - Assessed Values, Levies Assessed, and Average Tax Rates	43
Table 5.2 - Real Estate Fair Market Value (FMV), Fair Market Value  Taxable, and Local Levy by Locality	44
Table 5.3 - Comparison of Tax Exempt Value to Total Fair Market Value (FMV) of Real Estate by Locality	47

## **Net Revenue Collections**

	Fiscal Year	Fiscal Year	
	2004	2005	% Change
By the Commonwealth of Virginia			
General Fund	\$11,953,812,000	\$13,754,847,000	15.07%
All Other Funds	16,713,745,000	17,723,226,000	6.04%
Total Commonwealth Collections	\$28,667,557,000	\$31,478,073,000	9.80%
By the Department of Taxation			
General Fund	\$10,705,216,000	\$12,671,078,000	18.36%
All Other Funds	462,020,000	508,484,000	10.06%
Total Department Collections	\$11,167,236,000	\$13,179,562,000	18.02%
By Other Agencies			
General Fund	\$1,248,596,000	\$1,083,769,000	-13.20%
All Other Funds	16,251,725,000	17,214,742,000	5.93%
Total from Other Agencies	\$17,500,321,000	\$18,298,511,000	4.56%

#### Commonwealth of Virginia Net Revenue Collections



## Department of Taxation General Fund Expenditures

	Fiscal Year	Fiscal Year
Budget Programs	2004	2005
Revenue Administrative Services	\$40,619,464	\$44,991,265
Research Services	1,853,499	1,678,580
Tax Value Assistance to Localities*	496,381	622,501
Administrative and Support Services**	21,704,571	35,286,333
Total	\$64,673,915	\$82,578,679
Cost per \$100 of collections	\$0.59	\$0.63

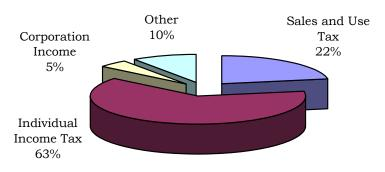
<sup>\*</sup> The Tax Department is the custodian of the funds appropriated to the State Land Advisory Council (SLEAC) and makes expenditures on behalf of SLEAC. These expenditures are not included in the figures to the left. FY 2005 expenditures on behalf of SLEAC were \$60,000.

<sup>\*\*</sup> In 2004 approximately \$14 million were spent on the new IT system through appropriations from the Partnership Fund. Beginning in 2005 this funding shifted to the General Fund.

## **Collections by Tax Subject**

Revenues *	Fiscal Year 2004	Fiscal Year 2005	% Change
General Fund (GF) Revenues			
Bank franchise (state share)	\$10,324,000	\$10,217,000	-1.04%
Corporation income	425,716,000	616,690,000	44.86%
Individual income **	7,192,570,000	8,352,366,000	16.12%
Estate (inheritance, gift, and estate)	149,648,000	149,962,000	0.21%
Recordation and deeds of conveyance	331,323,000	572,140,000	72.68%
Suits, wills and administration	5,315,000	5,481,000	3.12%
State sales, use, and vending (GF part)	2,562,446,000	2,946,217,000	14.98%
Tobacco products ***	16,118,000	6,329,000	-60.73%
Watercraft sales and use	6,540,000	7,101,000	8.58%
Railroad and Car line companies	5,216,000	5,208,000	-0.15%
<b>Total Department GF Revenues</b>	\$10,705,216,000	\$12,671,078,000	18.36%
All Other Funds Revenues			
Aircraft sales and use	\$5,979,000	\$6,944,000	16.14%
Egg excise	161,000	182,000	13.04%
Forest products	1,661,000	1,715,000	3.25%
Peanut excise	92,000	169,000	83.70%
Soybeans	515,000	240,000	-53.40%
Transportation sales tax (SF part)	415,042,000	449,867,000	8.39%
Misc. Revenues (Transp. District)	90,000	126,000	40.00%
Tire tax	4,454,000	5,224,000	17.29%
Sales tax on fuel	32,557,000	41,950,000	28.85%
Corn excise	263,000	306,000	16.35%
Small grains tax	102,000	136,000	33.33%
Sheep	11,000	12,000	9.09%
Litter tax	792,000	1,290,000	62.88%
Soft drink excise	210,000	202,000	-3.81%
Cotton	91,000	121,000	32.97%
<b>Total Department Other Fund Revenues</b>	\$462,020,000	\$508,484,000	10.06%
Aggregate (All Funds)	\$11,167,236,000	\$13,179,562,000	18.02%

## Collection of Revenues Administered by the Department, FY 2005



<sup>\*</sup> Note that these revenues do not include the local sales tax, interest and penalties collected, and other miscellaneous revenues.

Figures may not sum to totals because of rounding.

<sup>\*\*</sup> Individual income tax includes individual income tax, individual estimated income tax, fiduciary income tax, and employer income tax withholding.

<sup>\*\*\*</sup> Revenue from tobacco taxes were dedicated to a special fund effective September 1, 2004. See tables 4.1 and 4.2 for more information.

Table 1.1
Individual Income Tax Liability
Taxable Years 1994-2003

Taxable Year	Amount
1994	\$3,661,494,210
1995	\$3,896,868,148
1996	\$4,252,362,798
1997	\$4,743,518,353
1998	\$5,414,155,539
1999	\$6,091,217,783
2000	\$6,552,218,036
2001	\$6,371,012,545
2002	\$6,437,586,719
2003	\$6,816,462,132



Table 1.2

Virginia Adjusted Gross Income, Total Exemptions, Total

Taxable Income, Total Tax Liability, and Average Tax Rate

Taxable Year 2003

Adjusted (	Gross asses		Total Adjusted Gross Income	Exemptions Claimed (\$)	Total Taxable Income	Total Tax Liability	Average Tax Rate
\$0	to	\$999	\$25,196,437	\$301,097,841	\$2,768,705	\$55,401	2.00%
\$1,000	to	\$1,999	94,356,097	61,890,377	6,946,280	138,959	2.00%
\$2,000	to	\$2,999	167,906,606	69,172,137	9,646,886	192,993	2.00%
\$3,000	to	\$3,999	230,015,256	70,965,552	11,669,245	237,561	2.04%
\$4,000	to	\$4,999	289,872,743	71,392,403	16,911,871	363,042	2.15%
\$5,000	to	\$5,999	345,172,033	72,265,512	95,800,421	2,000,736	2.09%
\$6,000	to	\$6,999	389,540,807	71,927,610	135,933,466	2,888,841	2.13%
\$7,000	to	\$7,999	438,372,762	73,330,271	174,597,148	3,961,277	2.27%
\$8,000	to	\$8,999	468,313,963	71,642,598	212,869,705	5,188,228	2.44%
\$9,000	to	\$9,999	501,611,196	70,987,731	247,360,169	6,628,987	2.68%
\$10,000	to	\$10,999	554,138,940	74,146,803	289,749,589	8,497,862	2.93%
\$11,000	to	\$11,999	587,644,442	72,288,244	325,326,754	10,269,622	3.16%
\$12,000	to	\$12,999	620,503,558	71,112,650	358,781,344	11,968,210	3.34%
\$13,000	to	\$13,999	668,474,385	71,848,951	400,195,800	13,944,732	3.48%
\$14,000	to	\$14,999	714,409,572	72,028,813	441,817,337	15,964,932	3.61%
\$15,000	to	\$19,999	4,150,687,193	353,323,688	2,746,007,727	106,812,485	3.89%
\$20,000	to	\$24,999	4,828,787,387	328,385,470	3,404,260,054	142,759,345	4.19%
\$25,000	to	\$29,999	5,261,767,725	299,220,055	3,840,502,631	170,665,663	4.44%
\$30,000	to	\$34,999	5,505,754,774	269,790,352	4,120,331,354	190,190,242	4.62%
\$35,000	to	\$39,999	5,617,931,491	247,132,463	4,271,650,237	202,039,306	4.73%
\$40,000	to	\$44,999	5,574,936,029	226,961,955	4,279,569,610	205,586,781	4.80%
\$45,000	to	\$49,999	5,541,572,933	211,063,324	4,301,817,801	209,213,313	4.86%
\$50,000	to	\$74,999	25,944,272,809	842,770,109	20,550,612,300	1,026,539,848	5.00%
\$75,000	to	\$99,999	21,344,179,451	550,935,489	17,282,520,394	892,933,383	5.17%
\$100,000	and	Over	74,599,011,223	856,209,647	65,063,300,635	3,587,420,383	5.51%
TOTALS			\$164,464,429,812	\$5,481,890,045	\$132,590,947,463	\$6,816,462,132	5.14%

- The tax rate is 2% for taxable income of \$3,000 or less; 3% for taxable income \$3,001 to \$5,000; 5% for income \$5,001 to \$17,000; and 5.75% for income over \$17,000.
- All revenue is deposited to the state General Fund.
- Average tax rate is the total tax liability divided by the total taxable income.

**Table 1.3**Itemized, Standard and Total Deductions
Taxable Year 2003

Adjusted C	iros: asse		Itemized Deductions Claimed (\$)	Standard Deductions Claimed (\$)	Total Deductions Claimed (\$)
\$0	to	\$999	\$1,531,117,220	\$446,108,962	\$1,977,226,182
\$1,000	to	\$1,999	493,131,428	130,793,362	\$623,924,790
\$2,000	to	\$2,999	1,291,115,841	154,707,793	\$1,445,823,634
\$3,000	to	\$3,999	167,481,824	164,206,674	\$331,688,498
\$4,000	to	\$4,999	220,683,141	163,696,895	\$384,380,036
\$5,000	to	\$5,999	110,153,222	164,960,495	\$275,113,717
\$6,000	to	\$6,999	214,057,591	158,645,612	\$372,703,203
\$7,000	to	\$7,999	61,847,680	156,682,231	\$218,529,911
\$8,000	to	\$8,999	66,265,635	148,172,842	\$214,438,477
\$9,000	to	\$9,999	67,712,610	142,932,383	\$210,644,993
\$10,000	to	\$10,999	71,744,298	143,170,837	\$214,915,135
\$11,000	to	\$11,999	75,823,403	138,678,684	\$214,502,087
\$12,000	to	\$12,999	76,329,953	134,323,671	\$210,653,624
\$13,000	to	\$13,999	80,648,049	134,110,591	\$214,758,640
\$14,000	to	\$14,999	82,686,015	133,369,084	\$216,055,099
\$15,000	to	\$19,999	474,786,349	632,997,341	\$1,107,783,690
\$20,000	to	\$24,999	566,405,327	548,060,568	\$1,114,465,895
\$25,000	to	\$29,999	671,123,440	456,459,827	\$1,127,583,267
\$30,000	to	\$34,999	742,565,769	376,604,048	\$1,119,169,817
\$35,000	to	\$39,999	791,978,477	311,830,912	\$1,103,809,389
\$40,000	to	\$44,999	816,501,834	253,938,030	\$1,070,439,864
\$45,000	to	\$49,999	867,900,966	213,126,284	\$1,081,027,250
\$50,000	to	\$74,999	3,913,660,032	580,694,402	\$4,494,354,434
\$75,000	to	\$99,999	3,287,249,476	160,876,387	\$3,448,125,863
\$100,000	and	Over	8,533,447,164	65,676,003	\$8,599,123,167
TOTALS			\$25,276,416,744	\$6,114,823,918	\$31,391,240,662

Table 1.4

## Number and Class of Returns by

## Virginia Adjusted Gross Income Class

Taxable Year 2003

Adjus Incom			Single Returns	Married Joint Returns	Married Separate Returns	Married Combined Returns	Total Number of Returns
\$0	to	\$999	106,309	73,723	11,009	299	191,340
\$1,000	to	\$1,999	51,776	7,414	3,271	93	62,554
\$2,000	to	\$2,999	56,439	7,378	3,199	121	67,137
\$3,000	to	\$3,999	55,046	7,395	3,207	128	65,776
\$4,000	to	\$4,999	53,583	7,595	3,146	134	64,458
\$5,000	to	\$5,999	52,040	7,648	3,020	158	62,866
\$6,000	to	\$6,999	49,167	7,755	2,896	173	59,991
\$7,000	to	\$7,999	47,394	8,180	2,742	175	58,491
\$8,000	to	\$8,999	43,985	8,219	2,710	223	55,137
\$9,000	to	\$9,999	41,633	8,382	2,618	194	52,827
\$10,000	to	\$10,999	41,182	8,807	2,570	235	52,794
\$11,000	to	\$11,999	39,575	8,725	2,603	223	51,126
\$12,000	to	\$12,999	38,165	8,741	2,513	233	49,652
\$13,000	to	\$13,999	37,833	8,986	2,459	248	49,526
\$14,000	to	\$14,999	37,350	9,217	2,453	256	49,276
\$15,000	to	\$19,999	176,392	47,553	12,401	1,227	237,573
\$20,000	to	\$24,999	152,749	49,361	11,743	1,224	215,077
\$25,000	to	\$29,999	128,342	51,474	10,692	1,179	191,687
\$30,000	to	\$34,999	106,343	52,867	9,331	1,138	169,679
\$35,000	to	\$39,999	86,283	54,876	7,793	1,098	150,050
\$40,000	to	\$44,999	68,066	56,183	6,068	1,031	131,348
\$45,000	to	\$49,999	53,721	57,493	4,648	930	116,792
\$50,000	to	\$74,999	139,946	266,049	12,590	3,576	422,161
\$75,000	to	\$99,999	49,590	191,380	4,339	2,085	247,394
\$100,000	and	Over	41,471	310,083	4,664	2,965	359,183
TOTALS			1,754,380	1,325,484	134,685	19,346	3,233,895

Separate 4% \_\_\_\_\_Combined 1%

Joint 41%

Single 54%

Table 1.5

Number and Class of Exemptions by Virginia Adjusted Gross Income Class

Adjust							Total Number
Income	e Cla	asses	Personal	Dependent	Age	Blindness	of Exemptions
\$0	to	\$999	266,436	21,137	138,808	1,753	428,134
\$1,000	to	\$1,999	70,346	9,369	10,296	179	90,190
\$2,000	to	\$2,999	74,894	12,220	10,298	186	97,598
\$3,000	to	\$3,999	73,545	14,510	10,250	185	98,490
\$4,000	to	\$4,999	72,451	15,865	9,886	164	98,366
\$5,000	to	\$5,999	70,908	17,072	9,985	166	98,131
\$6,000	to	\$6,999	68,122	18,960	9,790	186	97,058
\$7,000	to	\$7,999	67,002	21,306	9,448	215	97,971
\$8,000	to	\$8,999	63,725	21,902	9,453	158	95,238
\$9,000	to	\$9,999	61,543	23,322	8,805	177	93,847
\$10,000	to	\$10,999	61,975	26,910	8,507	160	97,552
\$11,000	to	\$11,999	60,189	26,221	8,210	178	94,798
\$12,000	to	\$12,999	58,734	26,417	7,746	169	93,066
\$13,000	to	\$13,999	58,857	27,012	7,600	165	93,634
\$14,000	to	\$14,999	58,873	27,363	7,332	149	93,717
\$15,000	to	\$19,999	286,838	136,626	32,831	646	456,941
\$20,000	to	\$24,999	266,015	128,271	27,215	570	422,071
\$25,000	to	\$29,999	244,641	114,796	22,947	476	382,860
\$30,000	to	\$34,999	223,964	100,307	19,398	407	344,076
\$35,000	to	\$39,999	206,260	90,963	16,991	315	314,529
\$40,000	to	\$44,999	188,741	85,422	13,989	247	288,399
\$45,000	to	\$49,999	175,385	80,232	11,896	215	267,728
\$50,000	to	\$74,999	692,329	334,337	37,924	851	1,065,441
\$75,000	to	\$99,999	441,049	234,625	18,376	403	694,453
\$100,000	and	Over	672,501	372,832	33,576	576	1,079,485
TOTALS			4,585,323	1,987,997	501,557	8,896	7,083,773




Table 1.6

## Virginia Adjusted Gross Income by Locality / Income Level

## Taxable Year 2003

#### Adjusted Gross Income:

•		\$5,000 to	\$10,000 to	\$15,000 to	\$20,000 to	\$25,000 to
County	\$0 to \$4,999	\$9,999	\$14,999	\$19,999	\$24,999	\$29,999
Accomack	\$4,396,915	\$13,048,761	\$19,397,587	\$30,131,556	\$27,195,125	\$24,747,848
Albemarle	8,068,316	18,909,515	28,430,785	39,992,231	50,095,316	53,787,657
Alleghany	1,886,100	4,727,068	7,314,717	9,830,425	11,049,921	10,816,461
Amelia	1,330,984	3,520,783	5,433,840	7,591,742	9,091,519	10,015,258
Amherst	2,992,563	9,070,727	13,963,496	19,987,598	22,054,088	23,903,774
Appomattox	1,682,097	4,152,424	6,479,049	8,452,444	10,666,534	10,614,276
Arlington	16,118,328	50,339,502	84,116,072	118,150,957	143,825,624	164,681,931
Augusta	6,921,980	18,497,753	27,157,493	36,502,229	48,577,668	54,303,542
Bath	634,990	1,765,506	2,759,949	4,653,287	4,922,402	5,358,523
Bedford	6,162,019	16,786,431	24,096,187	33,169,700	43,084,677	41,570,030
Bland	671,397	2,005,200	2,904,885	3,380,550	4,145,595	4,996,333
Botetourt	3,119,203	7,013,517	10,637,996	15,364,226	17,663,643	19,654,587
Brunswick	1,828,367	5,254,252	8,799,057	11,675,954	13,432,094	15,531,088
Buchanan	2,699,973	7,601,833	10,983,435	11,556,804	12,367,175	13,844,534
Buckingham	1,352,645	3,433,917	6,350,940	9,448,515	13,337,866	13,771,151
Campbell	5,146,293	14,719,421	22,340,846	31,449,640	37,833,025	39,527,950
Caroline	2,332,514	6,766,340	10,314,732	14,427,295	18,036,682	21,106,702
Carroll	3,066,892	8,461,438	13,902,919	20,394,292	21,746,270	22,655,671
Charles City	739,567	2,032,153	3,433,124	5,402,517	5,653,367	6,444,304
Charlotte	1,339,420	4,068,784	6,337,429	8,929,037	10,105,239	9,183,492
Chesterfield	28,308,615	67,163,418	90,117,958	120,979,830	150,679,309	183,337,029
Clarke	1,208,690	3,134,990	4,845,212	6,306,308	7,641,393	8,563,399
Craig	496,586	1,268,775	2,086,991	3,315,595	3,803,743	4,815,313
Culpeper	3,659,110	10,663,286	14,611,803	19,639,482	25,212,921	28,307,365
Cumberland	916,749	2,717,841	4,401,836	5,823,049	7,131,630	8,186,128
Dickenson	1,685,569	4,349,829	6,523,798	7,900,694	9,194,662	10,954,050
Dinwiddie	2,096,836	7,178,003	10,538,717	14,279,905	18,318,632	20,633,835
Essex	1,295,123	3,295,168	5,437,992	7,396,775	8,632,017	9,418,008
Fairfax	92,124,459	225,078,235	329,339,507	431,882,182	531,572,137	618,194,816
Fauquier	5,414,231	14,131,450	18,635,270	25,317,901	29,496,458	34,789,684
Floyd	1,290,329	4,151,433	5,599,890	8,314,222	10,848,619	11,573,442
Fluvanna	1,675,777	5,313,943	7,282,599	11,759,099	14,801,720	17,463,743
Franklin	5,354,108	14,909,894	22,590,544	32,715,840	42,497,554	41,015,744
Frederick	6,966,049	17,249,146	24,271,320	34,041,563	43,219,514	49,114,453
Giles	1,803,522	4,814,801	7,725,661	9,573,334	11,871,919	12,695,360
Gloucester	3,804,807	10,761,030	16,532,725	19,857,975	22,266,102	24,898,335
Goochland	1,614,880	4,240,722	5,689,813	7,683,245	10,368,663	11,824,083
Grayson	2,006,798	4,830,957	8,752,321	12,594,640	12,146,903	13,196,019
Greene	1,356,649	3,970,232	5,869,008	9,070,044	10,272,999	12,119,615
Greensville	1,473,650	4,452,321	7,264,725	8,818,619	11,789,800	15,467,586
Halifax	4,256,562	12,227,889	17,852,011	25,354,193	27,781,163	26,203,735
Hanover	9,136,204	20,947,077	28,341,311	37,118,789	45,467,672	54,625,602
Henrico	27,605,142	71,463,531	107,690,515	142,894,237	184,661,213	221,587,457
Henry	7,248,162	21,054,336	33,262,832	48,371,054	51,366,652	46,281,450
Highland	279,006	889,924	1,295,999	1,729,098	1,569,124	2,041,892

Virginia Adjusted Gross Income by Locality / Income Level

					come:	Adjusted Gross In
	Total Adjusted	\$100,000 and	\$75,000 to	\$50,000 to	\$40,000 to	\$30,000 to
County	Gross Income	Over	\$99,999	\$74,999	\$49,999	\$39,999
Accomack	\$409,330,463	\$88,660,109	\$42,349,630	\$76,506,979	\$39,238,048	\$43,657,905
Albemarle	2,268,065,132	1,300,301,132	249,092,501	286,791,256	116,393,004	116,203,419
Alleghany	245,929,173	44,293,053	39,272,929	67,840,908	25,577,057	23,320,534
Amelia	183,784,194	34,883,346	28,575,952	42,865,064	20,221,554	20,254,152
Amherst	412,827,658	58,489,697	63,033,893	104,638,445	47,360,924	47,332,453
Appomattox	186,521,250	28,578,968	29,400,966	46,632,782	19,147,220	20,714,490
Arlington	7,313,376,772	4,059,734,875	820,013,010	994,067,910	442,906,288	419,422,275
Augusta	1,122,120,652	237,557,057	173,576,029	284,599,878	117,699,055	116,727,968
Bath	79,631,252	18,937,514	7,909,751	15,561,593	8,621,081	8,506,656
Bedford	1,158,940,586	360,509,524	188,159,881	252,271,288	97,818,159	95,312,690
Bland	112,508,106	46,574,819	7,840,418	20,673,704	10,169,279	9,145,926
Botetourt	600,329,825	192,172,762	109,737,171	135,701,763	47,267,931	41,997,026
Brunswick	191,497,710	39,599,206	17,090,264	37,541,961	17,927,659	22,817,808
Buchanan	238,377,287	43,690,228	24,435,411	55,648,815	27,538,809	28,010,270
Buckingham	158,308,323	21,242,896	16,780,520	34,831,210	17,548,847	20,209,816
Campbell	726,534,243	128,521,122	113,111,596	175,395,187	79,774,876	78,714,287
Caroline	380,191,533	75,835,641	62,539,794	88,904,431	38,605,228	41,322,174
Carroll	320,166,962	39,249,857	30,372,090	71,700,430	45,252,991	43,364,112
Charles City	122,238,651	30,520,917	18,654,381	24,791,975	12,035,508	12,530,838
Charlotte	134,895,799	18,363,651	13,946,607	29,982,165	15,095,683	17,544,292
Chesterfield	6,414,174,541	2,589,467,034	1,116,418,947	1,187,177,847	456,079,165	424,445,389
Clarke	314,116,474	141,464,796	51,369,927	51,084,875	20,561,166	17,935,718
Craig	69,704,972	8,720,761	10,562,278	17,755,755	9,139,919	7,739,256
Culpeper	748,619,392	265,000,528	127,779,425	142,530,009	55,571,278	55,644,185
Cumberland	107,972,254	16,595,355	12,444,552	24,482,782	12,682,981	12,589,351
Dickenson	145,690,606	14,815,219	14,212,229	35,210,399	21,156,631	19,687,526
Dinwiddie	382,424,359	71,576,621	62,509,095	94,837,491	38,660,986	41,794,238
Essex	149,400,170	35,609,134	17,704,745	29,542,678	13,724,107	17,344,423
Fairfax	37,750,370,392	24,596,990,749	3,967,153,133	3,941,504,937	1,565,383,257	1,451,146,980
Fauquier	1,919,287,962	1,118,907,908	255,314,905	245,339,407	89,344,851	82,595,897
Floyd	182,739,808	28,278,751	19,707,051	47,324,393	22,606,946	23,044,732
Fluvanna	398,927,863	98,196,404	65,761,383	101,235,821	37,070,849	38,366,525
Franklin	747,446,120	194,449,277	92,320,688	153,239,091	74,371,338	73,982,042
Frederick	1,363,205,986	448,500,100	219,754,264	292,173,127	116,389,686	111,526,764
Giles	216,784,492	27,360,330	25,320,416	58,446,562	28,219,009	28,953,578
Gloucester	603,413,017	150,778,974	102,993,543	141,209,383	58,764,188	51,545,955
Goochland	658,241,772	434,913,393	64,224,667	67,301,134	26,211,380	24,169,792
Grayson	181,649,694	28,464,918	11,694,850	38,613,462	24,637,883	24,710,943
Greene	267,107,891	50,822,416	45,340,147	73,493,538	27,671,267	27,121,976
Greensville	144,496,397	15,937,378	12,965,368	30,742,207	14,384,923	21,199,820
Halifax	409,589,007	67,763,232	45,066,061	88,818,815	45,285,094	48,980,252
Hanover	2,257,275,305	965,362,904	432,343,557	409,151,425	130,750,878	124,029,886
Henrico	6,518,690,298	2,875,824,677	869,646,586	1,057,445,332	468,575,685	491,295,923
Henry	693,871,701	123,854,558	68,170,462	141,719,438	71,379,170	81,163,587
Highland	34,300,152	9,666,222	3,033,266	6,456,852	3,489,247	3,849,522

Virginia Adjusted Gross Income by Locality / Income Level

## Taxable Year 2003

#### Adjusted Gross Income:

Isle of Wight	Carrates	\$0 to \$4,999	\$5,000 to \$9,999	\$10,000 to \$14,999	\$15,000 to \$19,999	\$20,000 to \$24,999	\$25,000 to \$29,999
James City         5,954,813         14,299,220         29,846,787         27,410,295         29,907,758         31,763,4           King and Quen         758,876         2,120,334         2,852,763         4,992,375         5,072,482         4,290,293           King William         1,271,977         3,320,026         5,370,124         6,945,433         10,718,729         12,203,34           Lee         2,544,503         7,166,465         11,319,622         13,161,607         12,305,016         13,436,0           Louisa         2,661,479         7,346,533         11,270,254         15,670,772         20,214,891         22,318,3           Louisa         2,661,479         7,346,533         11,270,254         15,676,072         20,214,891         29,581           Louisa         1,336,114         3,473,197         3,500,913         7,098,983         8,843,938         10,170,8           Mathews         1,023,453         2,634,561         4,021,132         5,045,995         5,644,499         6,113,99,306         19,107,387         2,339,9992         25,118,3           Middlesex         1,429,01         3,417,975         4,532,03         3,977,629         1,768,755         7,667,764           Mecklenburg         4,928,716         4,322,33	County			•			
King and Queen         758,476         2,120,334         2,852,763         4,092,375         5,072,462         4,999,2           King George         1,627,497         3,320,026         5,371,124         6,945,433         9,433,141         9,613,7           Lancaster         1,364,936         4,267,966         6,539,874         8,995,875         9,384,234         8,336,0           Loudoun         16,929,117         39,568,932         55,032,488         75,801,093         95,611,875         112,039,3           Louisa         2,561,479         7,346,533         11,270,254         15,476,072         20,214,891         22,181,8           Lunenburg         1,338,833         3,907,275         6,061,395         8,223,101         9,178,310         9,079,1           Mathews         1,023,453         2,634,561         4,021,132         5,045,995         5,644,494         6,044,9           Mecklenburg         4,029,766         11,399,396         4,917,0387         23,394,732         23,959,892         25,118,3           Middleacx         1,249,401         3,417,975         4,437,203         6,632,785         7,070,75           Mortiganery         9,128,516         25,000,073         3,219,816         9,571,934         47,367,500	-						
King Goorge         1,627,497         4,633,611         6,382,815         9,003,893         10,718,729         12,203,3           King William         1,271,977         3,320,026         6,537,0124         6,945,443         9,431,41         9,613,7           Lee         2,544,563         7,166,465         11,319,622         13,161,697         12,305,016         13,436,0           Loudoun         16,99,117         30,568,932         55,032,488         75,801,093         9,561,875         112,038,0           Louisa         2,561,479         7,346,533         11,270,254         15,476,072         20,214,891         22,181,3           Louisa         1,336,114         3,473,197         5,503,488         8,232,101         9,178,310         9,079,1           Matison         1,336,114         3,473,197         5,500,013         7,088,983         8,843,938         10,178,8           Mathews         1,023,433         2,634,561         4,021,132         5,045,995         5,644,494         6,049,89           Mecklenburg         1,029,766         11,399,396         19,107,387         23,394,732         23,959,892         25,118,3           Middlesex         1,248,616         25,020,073         33,219,816         49,571,934         47,367,502							
King William         1,271,977         3,320,026         5,370,124         6,945,433         9,433,141         9,613,7           Lan caster         1,364,936         4,207,966         6,639,874         8,995,875         3,934,254         8,366,00           Lee         2,544,563         7,166,465         11,319,622         13,161,697         12,305,016         13,436,00           Loudou         16,929,117         39,568,932         55,032,488         75,801,093         95,651,875         112,039,36           Louisa         2,561,479         7,346,533         11,270,254         15,476,072         20,214,891         22,181,3           Loundous         1,358,1833         3,907,275         6,661,395         8,223,101         9,178,310         9,079,18           Mathews         1,023,483         2,634,561         4,021,132         5,045,995         5,644,494         6,049,976           McKelenburg         4,029,766         11,309,396         19,073,87         23,304,975         5,649,979         2,516,959,982         25,118,3           Midlesex         1,249,401         3,417,975         4,437,203         6,632,785         7,071,955         7,667,7           New Kent         1,400,104         3,531,280         4,970,013         6,727,191	- ·						
Lancaster							
Lee         2,544,563         7,166,465         11,319,622         13,161,607         12,305,016         13,436,02           Louisia         2,561,479         7,346,533         11,270,254         15,476,072         20,214,891         122,181,3           Louisia         1,358,833         3,907,275         6,061,395         8,223,101         9,178,310         9,079,11           Madison         1,336,114         3,473,197         5,000,913         7,098,983         8,434,938         10,170,8           Mathews         1,023,453         2,634,561         4,021,132         5,045,995         5,644,494         6,044,99           Mckelkenburg         4,029,766         11,399,396         19,107,387         23,947,32         25,644,994         6,044,99           Middlesex         1,249,401         3,417,975         4,437,203         6,632,785         7,071,955         7,067,77           Morlson         1,488,785         4,381,694         6,313,981         9,374,629         11,768,754         12,767,5           New Kent         1,460,104         3,531,280         4,970,013         6,727,191         8,156,744         9,485,4           Northumberland         1,589,567         4,194,880         6,540,867         8,312,164         8,618,531							
Loudoun         16,929,117         39,568,932         55,032,488         75,801,093         95,651,875         12,203,881           Louisa         2,561,479         7,346,533         11,270,254         15,476,072         20,214,891         22,181,3           Lunenburg         1,356,833         3,907,275         6,061,395         8,223,101         9,178,310         9,079,1           Madison         1,336,114         3,473,197         5,300,913         7,098,983         8,843,938         10,170,8           Mecklenburg         4,023,766         11,399,396         19,107,387         23,394,732         23,395,892         25,118,3           Middlesex         1,249,401         3,417,975         4,437,203         6,632,785         7,071,555         7,067,7           Netson         1,488,785         4,381,694         6,313,981         9,374,629         11,768,754         12,767,5           New Kent         1,460,104         3,531,280         4,970,013         6,727,101         8,166,744         9,485,4           Northamberland         1,585,657         7,534,879         11,531,313         9,686,913         10,642,923         12,737,2           Orange         2,833,850         7,934,879         11,531,313         16,789,244         21,242,964							
Louisa         2, 561, 479         7, 346, 533         11, 270, 254         15, 476, 072         20, 214, 891         22, 181, 3           Lunenburg         1,358, 833         3,907, 275         6,061, 395         8,23, 310         9,178, 310         9,079, 11           Mathews         1,023, 453         2,634, 561         4,021, 132         5,045, 995         5,644, 494         6,044, 99           Mecklenburg         4,029,766         11,309, 396         19,107, 387         23,347, 32         5,044, 994         6,044, 99           Middlesex         1,249, 401         3,417, 975         4,437, 203         6,632,785         7,071, 955         7,067, 75           Nelson         1,488,785         4,381,694         6,313,981         9,374,629         11,768,754         12,767,51           New Kent         1,460,104         3,531,280         4,970,013         6,727,191         8,156,744         9,485,4           Northumberland         1,589,567         4,194,880         6,540,867         8,312,164         8,618,531         9,137,4           Nortimuberland         1,589,567         4,194,880         6,540,867         8,312,164         8,618,531         9,137,4           Notimoway         1,667,794         4,522,868         8,115,513         9,686,913 </td <td></td> <td></td> <td></td> <td></td> <td></td> <td></td> <td></td>							
Lunenburg         1,338,833         3,907,275         6,061,395         8,223,101         9,178,310         9,079,10           Madison         1,336,114         3,473,197         5,300,913         7,098,983         8,843,938         10,170,8           Mathews         1,023,453         2,634,561         4,021,132         5,045,995         5,644,494         6,044,99           Mecklen burg         4,029,766         11,399,396         19,107,387         23,394,732         23,959,892         25,118,3           Middlesex         1,249,401         3,411,975         4,437,203         6,632,785         7,071,955         7,067,75           Montgomery         9,128,516         25,020,073         33,219,816         49,571,934         47,367,502         49,379,61           Nelson         1,488,785         4,381,694         6,313,981         9,374,629         11,768,754         12,767,51           New Kent         1,460,104         3,531,280         4,970,013         6,727,191         8,155,744         9,485,4           Northamberland         1,582,500,255         7,540,577         9,802,422         9,248,631         8,455,0           Northamberland         1,667,794         4,542,868         8,113,513         10,686,913         10,642,923         12,1							
Madison         1,336,114         3,473,197         5,300,913         7,099,983         8,843,398         10,170,8           Mathews         1,023,453         2,634,561         4,021,132         5,045,995         5,644,494         6,044,9           Mcklehung         4,029,766         11,399,396         19,107,387         23,394,732         23,959,892         25,118,33           Middlesex         1,249,401         3,417,975         4,437,203         6,632,785         7,071,955         7,067,7           Montgomery         9,128,516         25,020,073         33,2180         4,970,013         6,727,191         8,156,744         9,485,4           New Kent         1,460,104         3,531,280         4,970,013         6,727,191         8,156,744         9,485,4           Northumberland         1,588,567         4,194,880         6,540,867         8,312,164         8,618,531         9,137,4           Orange         2,833,850         7,934,879         11,631,133         16,789,214         21,242,964         24,204,524           Page         2,740,211         7,605,946         12,991,645         17,439,306         20,629,987         19,830,9           Patrick         2,147,022         5,691,731         8,414,880         13,345,688 <th< td=""><td></td><td></td><td></td><td></td><td>•</td><td></td><td></td></th<>					•		
Mathews         1,023,453         2,634,561         4,021,132         5,045,995         5,644,494         6,044,90           Mecklenburg         4,029,766         11,399,396         19,107,387         23,394,732         23,959,892         25,118,3           Middlesex         1,249,401         3,417,975         4,437,203         6,632,785         7,071,955         7,067,77           Montgomery         9,128,516         25,020,073         33,219,816         49,571,934         47,367,502         49,379,6           New Kent         1,460,104         3,531,280         4,970,013         6,727,191         8,156,744         9,485,4           Northampton         1,792,111         5,520,625         7,540,577         9,802,422         9,248,631         8,545,0           Northampton         1,667,794         4,542,868         6,540,667         8,312,164         8,618,531         9,137,4           Yeage         2,740,211         7,605,946         12,091,645         17,439,306         20,062,987         19,830,9           Page         2,740,211         7,605,946         12,091,645         17,439,306         20,062,987         19,830,9           Page         2,740,211         7,605,946         31,135,659         43,647,949         12,222,964							
Mecklenburg         4,029,766         11,399,396         19,107,387         23,394,732         23,959,892         25,118,3           Middlesex         1,249,401         3,417,975         4,437,203         6,632,785         7,071,955         7,067,7           Nelson         1,488,785         4,381,694         6,313,981         9,374,629         11,768,754         12,767,5           New Kent         1,460,104         3,531,280         4,970,013         6,727,191         18,165,744         9,485,4           Northampton         1,792,111         5,520,625         7,540,577         9,802,422         9,248,631         8,545,0           Northumberland         1,588,567         4,194,880         6,540,867         8,312,164         8,618,531         9,137,4           Nottoway         1,667,794         4,542,868         8,113,513         9,686,913         10,642,923         12,130,2           Orange         2,833,850         7,934,879         11,631,313         16,789,214         21,242,964         24,204,5           Page         2,740,211         7,605,946         12,091,645         17,439,306         20,602,987         19,801,99           Patrick         2,147,092         5,607,313         8,441,880         13,345,688         15,590,396							
Middlesex         1,249,401         3,417,975         4,437,203         6,632,785         7,071,955         7,067,77           Montgomery         9,128,516         25,020,073         33,219,816         49,571,934         47,367,502         49,379,65           New Kent         1,468,785         4,381,694         6,313,981         9,374,629         11,768,754         12,767,55           New Kent         1,460,104         3,531,280         4,970,013         6,727,191         8,156,744         9,485,4           Northampton         1,792,111         5,520,625         7,546,577         9,802,422         9,248,631         8,545,00           Northumberland         1,568,567         4,194,880         6,540,867         8,312,164         8,618,531         9,137,4           Notroway         1,667,794         4,542,868         8,113,513         9,686,913         10,642,923         12,130,22           Page         2,740,211         7,605,946         12,091,645         17,439,306         20,062,987         19,830,9           Patrick         2,147,092         5,769,713         8,441,880         13,345,688         15,590,396         13,086,74           Pitistylvania         6,850,762         19,978,964         31,135,619         43,697,491         12,044,							
Montgomery         9,128,516         25,020,073         33,219,816         49,571,934         47,367,502         49,379,65           Nelson         1,488,785         4,381,694         6,313,981         9,374,629         11,768,754         12,767,55           New Kent         1,460,104         3,531,280         4,970,013         6,727,191         8,156,744         9,485,4           Northampton         1,792,111         5,520,625         7,540,577         9,802,422         9,248,631         8,313,01           Nottoway         1,667,794         4,542,868         8,113,513         9,686,913         10,642,923         12,130,2           Orange         2,833,850         7,934,879         11,631,313         16,789,214         21,242,964         24,204,5           Page         2,740,211         7,605,946         12,201,645         17,439,306         20,062,987         19,830,9           Patrick         2,147,092         5,769,713         8,441,880         13,345,688         15,590,396         13,069,7           Pitteylvania         6,850,762         19,978,964         31,135,669         43,697,491         48,964,151         48,745,286           Prince George         2,904,74         7,517,194         115,149,33         14,160,123         16,538,8	-						
New Kent							
New Kent         1,460,104         3,531,280         4,970,013         6,727,191         8,156,744         9,485,44           Northampton         1,792,111         5,520,625         7,540,677         9,802,422         9,248,631         8,545,00           Nottoway         1,667,794         4,542,868         8,113,513         9,686,913         10,642,923         12,130,22           Orange         2,833,850         7,934,879         11,631,313         16,789,214         21,242,964         24,204,57           Page         2,740,211         7,605,946         12,091,645         17,439,014         21,242,964         24,204,57           Patrick         2,147,092         5,769,713         8,441,800         13,345,688         15,590,396         13,069,79           Pittsylvania         6,850,762         19,978,964         31,135,669         43,697,491         48,964,151         48,745,33           Powhatan         1,983,138         4,780,755         7,225,809         9,361,148         12,094,730         14,086,66           Prince Edward         1,825,759         5,817,673         8,777,803         10,964,317         12,044,730         14,086,66           Prince George         2,908,474         7,517,194         11,514,933         14,160,123							49,379,620
Northampton         1,792,111         5,520,625         7,540,577         9,802,422         9,248,631         8,545,0           Northumberland         1,588,567         4,194,880         6,540,867         8,312,164         8,618,531         9,137,4           Nottoway         1,667,794         4,542,868         8,113,513         9,686,913         10,642,923         12,130,22           Orange         2,833,850         7,934,879         11,631,313         16,789,214         21,242,964         24,204,55           Page         2,740,211         7,605,946         12,091,645         17,439,306         20,062,987         19,830,9           Patrick         2,147,092         5,769,713         8,441,880         13,345,688         15,590,396         13,069,77           Pittsylvania         6,850,762         19,978,964         31,335,669         43,697,491         48,964,151         48,745,33           Pow hatan         1,983,138         4,780,755         7,225,809         9,361,186         12,395,900         13,628,68           Prince Edward         1,825,759         5,817,673         8,777,803         10,964,317         12,044,730         14,086,61           Prince William         28,013,292         10,235,230         15,959,451         24,340,359							
Northumberland         1,588,567         4,194,880         6,540,867         8,312,164         8,618,531         9,137,4           Nottoway         1,667,794         4,542,868         8,113,513         9,686,913         10,642,923         12,130,22           Orange         2,833,850         7,934,879         11,631,313         16,789,214         21,242,964         24,204,55           Page         2,740,211         7,605,946         12,091,645         17,439,306         20,062,987         19,830,9           Patrick         2,147,092         5,769,713         8,441,880         13,345,688         15,590,396         13,069,77           Pittistylvania         6,850,762         19,98,964         31,135,669         43,679,491         48,964,151         48,745,33           Powhatan         1,983,138         4,780,755         7,225,809         9,361,186         12,395,900         13,628,6           Prince Edward         1,825,759         5,817,673         8,777,803         10,964,317         12,044,730         14,086,6           Prince Edward         1,822,759         5,817,673         8,777,803         10,964,317         12,044,730         14,086,6           Prince William         28,013,225         7,3058,276         106,747,989         137,636,315							9,485,449
Nottoway         1,667,794         4,542,868         8,113,513         9,686,913         10,642,923         12,130,22           Orange         2,833,850         7,934,879         11,631,313         16,789,214         21,242,964         24,204,57           Page         2,740,211         7,605,946         12,091,645         17,483,306         20,062,987         19,830,9           Patrick         2,147,092         5,769,713         8,441,880         13,345,688         15,590,396         13,069,7           Pittsylvania         6,850,762         19,978,964         31,135,669         43,697,491         48,964,151         48,745,3           Powhatan         1,825,759         5,817,673         8,777,803         10,964,317         12,044,730         14,086,66           Prince Edward         1,825,759         5,817,673         8,777,803         10,964,317         12,044,730         14,086,66           Prince George         2,908,474         7,517,194         11,514,933         14,160,123         16,538,891         16,501,22           Prince William         3,727,082         10,235,230         15,959,451         24,340,359         24,310,782         24,92,66           Rappahannock         738,117         2,219,565         2,842,458         4,280,861	-						8,545,099
Orange         2,833,850         7,934,879         11,631,313         16,789,214         21,242,964         24,204,55           Page         2,740,211         7,605,946         12,091,645         17,439,306         20,062,987         19,830,99           Patrick         2,147,092         5,769,713         8,441,880         13,345,688         15,590,396         13,069,7           Pittsylvania         6,850,762         19,978,964         31,135,669         43,697,491         48,964,151         48,745,3           Powhatan         1,983,138         4,780,755         7,225,809         9,361,186         12,395,900         13,628,6           Prince Edward         1,825,759         5,817,673         8,777,803         10,964,317         12,044,730         14,086,6           Prince George         2,908,474         7,517,194         11,514,933         14,160,123         16,538,891         16,501,2           Prince William         28,013,925         73,058,276         106,747,999         137,636,315         172,424,833         210,322,2           Pulaski         3,727,082         10,235,230         15,955,451         24,340,359         24,310,782         24,192,66           Rappahannock         738,117         2,219,565         2,842,458         4,280,861	Northumberland	1,588,567		6,540,867			9,137,412
Page         2,740,211         7,605,946         12,091,645         17,439,306         20,062,987         19,830,9           Patrick         2,147,092         5,769,713         8,441,880         13,345,688         15,590,396         13,069,75           Pititsylvania         6,850,762         19,978,964         31,135,669         43,697,491         48,964,151         48,745,33           Powhatan         1,983,138         4,780,755         7,225,809         9,361,186         12,395,900         13,628,61           Prince Edward         1,825,759         5,817,673         8,777,803         10,964,317         12,044,730         14,086,62           Prince George         2,908,474         7,517,194         11,514,933         14,160,123         16,503,891         16,501,22           Prince William         28,013,925         73,058,276         106,747,989         137,636,315         172,424,833         210,322,22           Pulaski         3,727,082         10,235,230         15,959,451         24,340,359         24,310,782         24,192,60           Rappahannock         738,117         2,219,565         2,842,458         4,280,661         4,609,072         5,101,1           Richmond         1,73,665         4,454,332         33,611,528         45,320,846<					9,686,913	10,642,923	12,130,221
Patrick         2,147,092         5,769,713         8,441,880         13,345,688         15,590,396         13,069,78           Pittsylvania         6,850,762         19,978,964         31,135,669         43,697,491         48,964,151         48,745,33           Powhatan         1,983,138         4,780,755         7,225,809         9,361,186         12,395,900         13,628,66           Prince Edward         1,825,759         5,817,673         8,777,803         10,964,317         12,044,730         14,086,66           Prince George         2,908,474         7,517,194         11,514,933         14,160,123         16,538,891         16,501,22           Prince William         28,013,925         73,058,276         106,747,989         137,636,315         172,424,833         210,322,2           Rulaski         3,727,082         10,235,230         15,959,451         24,340,359         24,310,782         24,92,66           Rappahannock         738,117         2,219,565         2,842,458         4,280,861         4,690,972         5,101,1           Richmond         1,773,665         4,454,332         5,364,564         7,068,132         7,597,440         7,615,66           Roanoke         10,110,089         24,154,135         33,611,528         45,320,846<	Orange	2,833,850	7,934,879	11,631,313	16,789,214	· ·	24,204,569
Pittsylvania         6,850,762         19,978,964         31,135,669         43,697,491         48,964,151         48,745,37           Powhatan         1,983,138         4,780,755         7,225,809         9,361,186         12,395,900         13,628,60           Prince Edward         1,825,759         5,817,673         8,777,803         10,964,317         12,044,730         14,086,60           Prince George         2,908,474         7,517,194         11,514,933         14,160,123         16,538,891         16,501,22           Prince William         28,013,925         73,058,276         106,747,989         137,636,315         172,424,833         210,322,22           Pulaski         3,727,082         10,235,230         15,959,451         24,340,359         24,310,782         24,192,66           Rappahannock         738,117         2,219,565         2,884,458         4,280,861         4,690,972         5,101,1           Richmond         1,773,665         4,454,332         5,364,564         7,068,132         7,597,440         7,615,6           Rockbridge         2,372,204         5,938,804         9,584,922         13,798,959         15,988,330         15,185,4           Rockingham         7,271,753         19,522,710         29,163,564         44,709	Page	2,740,211		12,091,645	17,439,306	20,062,987	19,830,913
Powhatan         1,983,138         4,780,755         7,225,809         9,361,186         12,395,900         13,628,60           Prince Edward         1,825,759         5,817,673         8,777,803         10,964,317         12,044,730         14,086,60           Prince George         2,908,474         7,517,194         11,514,933         14,160,123         16,538,891         16,501,22           Prince William         28,013,925         73,058,276         106,747,989         137,636,315         172,424,833         210,322,22           Pulaski         3,727,082         10,235,230         15,959,451         24,340,359         24,310,782         24,192,66           Rappahannock         738,117         2,219,565         2,842,458         4,280,861         4,690,972         5,101,1           Richmond         1,773,665         4,454,332         5,364,564         7,068,132         7,597,440         7,615,66           Roanoke         10,110,089         24,154,135         33,611,528         45,320,846         57,135,078         62,001,2           Rockbridge         2,372,204         5,938,804         9,584,922         13,798,959         15,988,330         15,185,4           Rockinjaham         7,271,753         19,522,710         29,163,564         44,780,88	Patrick	2,147,092	5,769,713	8,441,880	13,345,688	15,590,396	13,069,780
Prince Edward         1,825,759         5,817,673         8,777,803         10,964,317         12,044,730         14,086,61           Prince George         2,908,474         7,517,194         11,514,933         14,160,123         16,538,891         16,501,21           Prince William         28,013,925         73,058,276         106,747,989         137,636,315         172,424,833         210,322,22           Pulaski         3,727,082         10,235,230         15,959,451         24,340,359         24,310,782         24,192,66           Rappahannock         738,117         2,219,565         2,842,458         4,280,861         4,690,972         5,101,1           Richmond         1,773,665         4,454,332         5,364,564         7,068,132         7,597,440         7,615,6           Roanoke         10,110,089         24,154,135         33,611,528         45,320,846         57,135,078         62,001,2           Rockbridge         2,372,204         5,938,804         9,584,922         13,798,959         15,988,330         15,185,4           Rockingham         7,271,753         19,522,710         29,163,564         44,709,889         57,917,627         57,503,7           Russell         2,944,508         8,455,930         13,012,803         14,872,768<	Pittsylvania	6,850,762	19,978,964	31,135,669	43,697,491	48,964,151	48,745,375
Prince George         2,908,474         7,517,194         11,514,933         14,160,123         16,538,891         16,501,20           Prince William         28,013,925         73,058,276         106,747,989         137,636,315         172,424,833         210,322,22           Pulaski         3,727,082         10,235,230         15,959,451         24,340,359         24,310,782         24,192,66           Rappahannock         738,117         2,219,565         2,842,458         4,280,861         4,690,972         5,101,1           Richmond         1,773,665         4,454,332         5,364,564         7,068,132         7,597,440         7,615,6           Roanoke         10,110,089         24,154,135         33,611,528         45,320,846         57,135,078         62,001,2           Rockbridge         2,372,204         5,938,804         9,584,922         13,798,959         15,988,330         15,185,4           Rockingham         7,271,753         19,522,710         29,163,564         44,709,889         57,917,627         575,503,7           Russell         2,944,508         8,455,930         13,012,803         14,872,768         17,992,891         22,123,33           Scott         2,482,102         6,891,310         9,788,132         12,871,051	Pow hatan	1,983,138	4,780,755	7,225,809	9,361,186	12,395,900	13,628,608
Prince William         28,013,925         73,058,276         106,747,989         137,636,315         172,424,833         210,322,22           Pulaski         3,727,082         10,235,230         15,959,451         24,340,359         24,310,782         24,192,66           Rappahannock         738,117         2,219,565         2,842,458         4,280,861         4,690,972         5,101,1           Richmond         1,773,665         4,454,332         5,364,564         7,068,132         7,597,440         7,615,66           Roanoke         10,110,089         24,154,135         33,611,528         45,320,846         57,135,078         62,001,22           Rockbridge         2,372,204         5,938,804         9,584,922         13,798,959         15,988,330         15,185,4           Rockingham         7,271,753         19,522,710         29,163,564         44,709,889         57,917,627         57,503,7           Russell         2,944,508         8,455,930         13,012,803         14,872,768         17,992,891         22,123,3           Scott         2,482,102         6,891,310         9,788,132         12,871,051         14,474,672         16,934,43           Shenandoah         4,081,833         11,310,564         15,616,383         23,773,639	Prince Edward	1,825,759	5,817,673	8,777,803	10,964,317	12,044,730	14,086,605
Pulaski         3,727,082         10,235,230         15,959,451         24,340,359         24,310,782         24,192,66           Rappahannock         738,117         2,219,565         2,842,458         4,280,861         4,690,972         5,101,1           Richmond         1,773,665         4,454,332         5,364,564         7,068,132         7,597,440         7,615,6           Roanoke         10,110,089         24,154,135         33,611,528         45,320,846         57,135,078         62,001,2           Rockbridge         2,372,204         5,938,804         9,584,922         13,798,959         15,988,330         15,185,44           Rockingham         7,271,753         19,522,710         29,163,564         44,709,889         57,917,627         57,503,7           Russell         2,944,508         8,455,930         13,012,803         14,872,768         17,992,891         22,123,3           Scott         2,482,102         6,891,310         9,788,132         12,871,051         14,474,672         16,934,48           Smyth         4,000,641         10,562,630         15,655,033         20,476,524         24,063,087         27,955,3           Southampton         1,753,008         5,247,739         7,619,218         10,706,179         11,514,87	Prince George	2,908,474	7,517,194	11,514,933	14,160,123	16,538,891	16,501,207
Rappahannock         738,117         2,219,565         2,842,458         4,280,861         4,690,972         5,101,1           Richmond         1,773,665         4,454,332         5,364,564         7,068,132         7,597,440         7,615,66           Roanoke         10,110,089         24,154,135         33,611,528         45,320,846         57,135,078         62,001,21           Rockbridge         2,372,204         5,938,804         9,584,922         13,798,959         15,988,330         15,185,44           Rockingham         7,271,753         19,522,710         29,163,564         44,709,889         57,917,627         57,503,77           Russell         2,944,508         8,455,930         13,012,803         14,872,768         17,992,891         22,123,33           Scott         2,482,102         6,891,310         9,788,132         12,871,051         14,474,672         16,934,43           Shenandoah         4,081,833         11,310,564         15,616,838         23,773,639         29,699,656         34,474,83           Smyth         4,000,641         10,562,630         15,655,033         20,476,524         24,063,087         27,955,33           Southampton         1,753,008         5,247,739         7,619,218         10,706,179         1	Prince William	28,013,925	73,058,276	106,747,989	137,636,315	172,424,833	210,322,241
Richmond         1,773,665         4,454,332         5,364,564         7,068,132         7,597,440         7,615,66           Roanoke         10,110,089         24,154,135         33,611,528         45,320,846         57,135,078         62,001,22           Rockbridge         2,372,204         5,938,804         9,584,922         13,798,959         15,988,330         15,185,4           Rockingham         7,271,753         19,522,710         29,163,564         44,709,889         57,917,627         57,503,7           Russell         2,944,508         8,455,930         13,012,803         14,872,768         17,992,891         22,123,33           Scott         2,482,102         6,891,310         9,788,132         12,871,051         14,474,672         16,934,43           Shenandoah         4,081,833         11,310,564         15,616,838         23,773,639         29,699,656         34,474,8           Smyth         4,000,641         10,562,630         15,616,838         23,773,639         29,699,656         34,474,8           Southampton         1,753,008         5,247,739         7,619,218         10,706,179         11,514,876         14,169,10           Spotsylvania         10,042,453         24,941,677         35,090,633         46,041,394	Pulaski	3,727,082	10,235,230	15,959,451	24,340,359	24,310,782	24,192,601
Roanoke         10,110,089         24,154,135         33,611,528         45,320,846         57,135,078         62,001,22           Rockbridge         2,372,204         5,938,804         9,584,922         13,798,959         15,988,330         15,185,4           Rockingham         7,271,753         19,522,710         29,163,564         44,709,889         57,917,627         57,503,7           Russell         2,944,508         8,455,930         13,012,803         14,872,768         17,992,891         22,123,3           Scott         2,482,102         6,891,310         9,788,132         12,871,051         14,474,672         16,934,4           Shenandoah         4,081,833         11,310,564         15,616,838         23,773,639         29,699,656         34,474,8           Smyth         4,000,641         10,562,630         15,655,033         20,476,524         24,063,087         27,955,33           Southampton         1,753,008         5,247,739         7,619,218         10,706,179         11,514,876         14,169,10           Spotsylvania         10,042,453         24,941,677         35,090,633         46,041,394         54,427,847         63,959,22           Stafford         10,166,899         24,039,092         32,302,058         38,096,543	Rappahannock	738,117		2,842,458	4,280,861	4,690,972	5,101,114
Rockbridge         2,372,204         5,938,804         9,584,922         13,798,959         15,988,330         15,185,44           Rockingham         7,271,753         19,522,710         29,163,564         44,709,889         57,917,627         57,503,77           Russell         2,944,508         8,455,930         13,012,803         14,872,768         17,992,891         22,123,33           Scott         2,482,102         6,891,310         9,788,132         12,871,051         14,474,672         16,934,43           Shenandoah         4,081,833         11,310,564         15,616,838         23,773,639         29,699,656         34,474,83           Smyth         4,000,641         10,562,630         15,655,033         20,476,524         24,063,087         27,955,31           Southampton         1,753,008         5,247,739         7,619,218         10,706,179         11,514,876         14,169,10           Spotsylvania         10,042,453         24,941,677         35,090,633         46,041,394         54,427,847         63,959,22           Stafford         10,166,899         24,039,092         32,302,058         38,906,543         47,085,688         54,189,7           Sussex         1,108,104         3,192,065         5,257,148         7,089,327	Richmond	1,773,665	4,454,332	5,364,564	7,068,132	7,597,440	7,615,667
Rockingham         7,271,753         19,522,710         29,163,564         44,709,889         57,917,627         57,503,7           Russell         2,944,508         8,455,930         13,012,803         14,872,768         17,992,891         22,123,33           Scott         2,482,102         6,891,310         9,788,132         12,871,051         14,474,672         16,934,43           Shenandoah         4,081,833         11,310,564         15,616,838         23,773,639         29,699,656         34,474,83           Smyth         4,000,641         10,562,630         15,655,033         20,476,524         24,063,087         27,955,33           Southampton         1,753,008         5,247,739         7,619,218         10,706,179         11,514,876         14,169,10           Spotsylvania         10,042,453         24,941,677         35,090,633         46,041,394         54,427,847         63,959,22           Stafford         10,166,899         24,039,092         32,302,058         38,096,543         47,085,688         54,189,7           Surry         813,502         2,325,311         3,072,427         4,770,326         5,894,486         5,2212,5           Sussex         1,108,104         3,192,065         5,257,148         7,089,327         7,8	Roanoke	10,110,089	24,154,135	33,611,528	45,320,846	57,135,078	62,001,293
Russell         2,944,508         8,455,930         13,012,803         14,872,768         17,992,891         22,123,33           Scott         2,482,102         6,891,310         9,788,132         12,871,051         14,474,672         16,934,43           Shen andoah         4,081,833         11,310,564         15,616,838         23,773,639         29,699,656         34,474,88           Smyth         4,000,641         10,562,630         15,655,033         20,476,524         24,063,087         27,955,33           South ampton         1,753,008         5,247,739         7,619,218         10,706,179         11,514,876         14,169,10           Spotsylvania         10,042,453         24,941,677         35,090,633         46,041,394         54,427,847         63,959,23           Stafford         10,166,899         24,039,092         32,302,058         38,096,543         47,085,688         54,189,7           Surry         813,502         2,325,311         3,072,427         4,770,326         5,894,486         5,212,5           Sussex         1,108,104         3,192,065         5,257,148         7,089,327         7,844,921         9,824,44           Tazewell         4,914,183         13,784,853         22,003,483         25,762,818         26,12	Rockbridge	2,372,204	5,938,804	9,584,922	13,798,959	15,988,330	15,185,463
Scott         2,482,102         6,891,310         9,788,132         12,871,051         14,474,672         16,934,43           Shenandoah         4,081,833         11,310,564         15,616,838         23,773,639         29,699,656         34,474,88           Smyth         4,000,641         10,562,630         15,655,033         20,476,524         24,063,087         27,955,33           Southampton         1,753,008         5,247,739         7,619,218         10,706,179         11,514,876         14,169,10           Spotsylvania         10,042,453         24,941,677         35,090,633         46,041,394         54,427,847         63,959,23           Stafford         10,166,899         24,039,092         32,302,058         38,096,543         47,085,688         54,189,7           Surry         813,502         2,325,311         3,072,427         4,770,326         5,894,486         5,212,57           Sussex         1,108,104         3,192,065         5,257,148         7,089,327         7,844,921         9,824,44           Tazewell         4,914,183         13,784,853         22,003,483         25,762,818         26,124,215         30,636,93           Warren         3,510,986         9,298,269         14,395,993         16,902,785         22,432,	Rockingham	7,271,753	19,522,710	29,163,564	44,709,889	57,917,627	57,503,776
Shenandoah         4,081,833         11,310,564         15,616,838         23,773,639         29,699,656         34,474,8           Smyth         4,000,641         10,562,630         15,655,033         20,476,524         24,063,087         27,955,33           Southampton         1,753,008         5,247,739         7,619,218         10,706,179         11,514,876         14,169,19           Spotsylvania         10,042,453         24,941,677         35,090,633         46,041,394         54,427,847         63,959,23           Stafford         10,166,899         24,039,092         32,302,058         38,096,543         47,085,688         54,189,7           Surry         813,502         2,325,311         3,072,427         4,770,326         5,894,486         5,212,57           Sussex         1,108,104         3,192,065         5,257,148         7,089,327         7,844,921         9,824,48           Tazewell         4,914,183         13,784,853         22,003,483         25,762,818         26,124,215         30,636,93           Warren         3,510,986         9,298,269         14,395,993         16,902,785         22,432,390         24,151,60           Westmoreland         1,928,586         5,238,914         8,851,220         10,786,093         1	Russell	2,944,508	8,455,930	13,012,803	14,872,768	17,992,891	22,123,389
Smyth         4,000,641         10,562,630         15,655,033         20,476,524         24,063,087         27,955,33           Southampton         1,753,008         5,247,739         7,619,218         10,706,179         11,514,876         14,169,19           Spotsylvania         10,042,453         24,941,677         35,090,633         46,041,394         54,427,847         63,959,23           Stafford         10,166,899         24,039,092         32,302,058         38,096,543         47,085,688         54,189,7           Surry         813,502         2,325,311         3,072,427         4,770,326         5,894,486         5,212,5           Sussex         1,108,104         3,192,065         5,257,148         7,089,327         7,844,921         9,824,4           Tazewell         4,914,183         13,784,853         22,003,483         25,762,818         26,124,215         30,636,93           Warren         3,510,986         9,298,269         14,395,993         16,902,785         22,432,390         24,151,60           Washington         6,356,970         17,497,138         25,431,987         35,064,168         37,720,054         44,651,93           Wise         4,310,135         12,097,458         16,960,675         20,865,912         22,717,2	Scott	2,482,102	6,891,310	9,788,132	12,871,051	14,474,672	16,934,428
South ampton         1,753,008         5,247,739         7,619,218         10,706,179         11,514,876         14,169,19           Spotsylvania         10,042,453         24,941,677         35,090,633         46,041,394         54,427,847         63,959,23           Stafford         10,166,899         24,039,092         32,302,058         38,096,543         47,085,688         54,189,7           Surry         813,502         2,325,311         3,072,427         4,770,326         5,894,486         5,212,5           Sussex         1,108,104         3,192,065         5,257,148         7,089,327         7,844,921         9,824,44           Tazewell         4,914,183         13,784,853         22,003,483         25,762,818         26,124,215         30,636,99           Warren         3,510,986         9,298,269         14,395,993         16,902,785         22,432,390         24,151,60           Washington         6,356,970         17,497,138         25,431,987         35,064,168         37,720,054         44,651,99           Westmoreland         1,928,586         5,238,914         8,851,220         10,786,093         11,479,913         12,918,60           Wise         4,310,135         12,097,458         16,960,675         20,865,912         2	Shenandoah	4,081,833	11,310,564	15,616,838	23,773,639	29,699,656	34,474,839
Spotsylvania         10,042,453         24,941,677         35,090,633         46,041,394         54,427,847         63,959,2           Stafford         10,166,899         24,039,092         32,302,058         38,096,543         47,085,688         54,189,7           Surry         813,502         2,325,311         3,072,427         4,770,326         5,894,486         5,212,5           Sussex         1,108,104         3,192,065         5,257,148         7,089,327         7,844,921         9,824,4           Tazewell         4,914,183         13,784,853         22,003,483         25,762,818         26,124,215         30,636,93           Warren         3,510,986         9,298,269         14,395,993         16,902,785         22,432,390         24,151,63           Washington         6,356,970         17,497,138         25,431,987         35,064,168         37,720,054         44,651,93           Westmoreland         1,928,586         5,238,914         8,851,220         10,786,093         11,479,913         12,918,63           Wise         4,310,135         12,097,458         16,960,675         20,865,912         22,717,208         26,626,33           Wythe         3,275,714         9,330,054         14,757,228         19,418,592         20,553,24	Smyth	4,000,641	10,562,630	15,655,033	20,476,524	24,063,087	27,955,361
Stafford         10,166,899         24,039,092         32,302,058         38,096,543         47,085,688         54,189,7           Surry         813,502         2,325,311         3,072,427         4,770,326         5,894,486         5,212,5           Sussex         1,108,104         3,192,065         5,257,148         7,089,327         7,844,921         9,824,48           Tazewell         4,914,183         13,784,853         22,003,483         25,762,818         26,124,215         30,636,93           Warren         3,510,986         9,298,269         14,395,993         16,902,785         22,432,390         24,151,63           Washington         6,356,970         17,497,138         25,431,987         35,064,168         37,720,054         44,651,93           Westmoreland         1,928,586         5,238,914         8,851,220         10,786,093         11,479,913         12,918,63           Wise         4,310,135         12,097,458         16,960,675         20,865,912         22,717,208         26,626,33           Wythe         3,275,714         9,330,054         14,757,228         19,418,592         20,553,243         21,082,53           York         7,322,298         15,778,237         21,424,984         26,066,377         28,599,988	Southampton	1,753,008	5,247,739	7,619,218	10,706,179	11,514,876	14,169,164
Surry         813,502         2,325,311         3,072,427         4,770,326         5,894,486         5,212,57           Sussex         1,108,104         3,192,065         5,257,148         7,089,327         7,844,921         9,824,44           Tazewell         4,914,183         13,784,853         22,003,483         25,762,818         26,124,215         30,636,90           Warren         3,510,986         9,298,269         14,395,993         16,902,785         22,432,390         24,151,60           Washington         6,356,970         17,497,138         25,431,987         35,064,168         37,720,054         44,651,90           Westmoreland         1,928,586         5,238,914         8,851,220         10,786,093         11,479,913         12,918,60           Wise         4,310,135         12,097,458         16,960,675         20,865,912         22,717,208         26,626,33           Wythe         3,275,714         9,330,054         14,757,228         19,418,592         20,553,243         21,082,53           York         7,322,298         15,778,237         21,424,984         26,066,377         28,599,988         32,681,2	Spotsylvania	10,042,453	24,941,677	35,090,633	46,041,394	54,427,847	63,959,237
Sussex         1,108,104         3,192,065         5,257,148         7,089,327         7,844,921         9,824,44           Tazewell         4,914,183         13,784,853         22,003,483         25,762,818         26,124,215         30,636,93           Warren         3,510,986         9,298,269         14,395,993         16,902,785         22,432,390         24,151,63           Washington         6,356,970         17,497,138         25,431,987         35,064,168         37,720,054         44,651,93           Westmoreland         1,928,586         5,238,914         8,851,220         10,786,093         11,479,913         12,918,63           Wise         4,310,135         12,097,458         16,960,675         20,865,912         22,717,208         26,626,33           Wythe         3,275,714         9,330,054         14,757,228         19,418,592         20,553,243         21,082,53           York         7,322,298         15,778,237         21,424,984         26,066,377         28,599,988         32,681,2	Stafford	10,166,899	24,039,092	32,302,058	38,096,543	47,085,688	54,189,715
Tazewell         4,914,183         13,784,853         22,003,483         25,762,818         26,124,215         30,636,99           Warren         3,510,986         9,298,269         14,395,993         16,902,785         22,432,390         24,151,69           Washington         6,356,970         17,497,138         25,431,987         35,064,168         37,720,054         44,651,98           Westmoreland         1,928,586         5,238,914         8,851,220         10,786,093         11,479,913         12,918,69           Wise         4,310,135         12,097,458         16,960,675         20,865,912         22,717,208         26,626,33           Wythe         3,275,714         9,330,054         14,757,228         19,418,592         20,553,243         21,082,53           York         7,322,298         15,778,237         21,424,984         26,066,377         28,599,988         32,681,2	Surry	813,502	2,325,311	3,072,427	4,770,326	5,894,486	5,212,570
Warren       3,510,986       9,298,269       14,395,993       16,902,785       22,432,390       24,151,6         Washington       6,356,970       17,497,138       25,431,987       35,064,168       37,720,054       44,651,9         Westmoreland       1,928,586       5,238,914       8,851,220       10,786,093       11,479,913       12,918,60         Wise       4,310,135       12,097,458       16,960,675       20,865,912       22,717,208       26,626,33         Wythe       3,275,714       9,330,054       14,757,228       19,418,592       20,553,243       21,082,53         York       7,322,298       15,778,237       21,424,984       26,066,377       28,599,988       32,681,2	Sussex	1,108,104	3,192,065	5,257,148	7,089,327	7,844,921	9,824,489
Washington       6,356,970       17,497,138       25,431,987       35,064,168       37,720,054       44,651,9         Westmoreland       1,928,586       5,238,914       8,851,220       10,786,093       11,479,913       12,918,66         Wise       4,310,135       12,097,458       16,960,675       20,865,912       22,717,208       26,626,33         Wythe       3,275,714       9,330,054       14,757,228       19,418,592       20,553,243       21,082,53         York       7,322,298       15,778,237       21,424,984       26,066,377       28,599,988       32,681,2	Tazewell	4,914,183	13,784,853	22,003,483	25,762,818	26,124,215	30,636,936
Washington       6,356,970       17,497,138       25,431,987       35,064,168       37,720,054       44,651,9         Westmoreland       1,928,586       5,238,914       8,851,220       10,786,093       11,479,913       12,918,69         Wise       4,310,135       12,097,458       16,960,675       20,865,912       22,717,208       26,626,33         Wythe       3,275,714       9,330,054       14,757,228       19,418,592       20,553,243       21,082,53         York       7,322,298       15,778,237       21,424,984       26,066,377       28,599,988       32,681,2	Warren	3,510,986	9,298,269	14,395,993	16,902,785	22,432,390	24,151,645
Westmoreland       1,928,586       5,238,914       8,851,220       10,786,093       11,479,913       12,918,60         Wise       4,310,135       12,097,458       16,960,675       20,865,912       22,717,208       26,626,33         Wythe       3,275,714       9,330,054       14,757,228       19,418,592       20,553,243       21,082,53         York       7,322,298       15,778,237       21,424,984       26,066,377       28,599,988       32,681,2	Washington	6,356,970	17,497,138	25,431,987	35,064,168	37,720,054	44,651,952
Wise       4,310,135       12,097,458       16,960,675       20,865,912       22,717,208       26,626,33         Wythe       3,275,714       9,330,054       14,757,228       19,418,592       20,553,243       21,082,53         York       7,322,298       15,778,237       21,424,984       26,066,377       28,599,988       32,681,23		1,928,586	5,238,914	8,851,220	10,786,093	11,479,913	12,918,695
Wythe       3,275,714       9,330,054       14,757,228       19,418,592       20,553,243       21,082,53         York       7,322,298       15,778,237       21,424,984       26,066,377       28,599,988       32,681,2		4,310,135					26,626,335
York 7,322,298 15,778,237 21,424,984 26,066,377 28,599,988 32,681,2	Wythe						21,082,535
				· ·			32,681,219
	Total Counties	\$492,198,168		\$1,894,694,678	\$2,552,404,743	\$3,052,475,340	\$3,422,088,103

Virginia Adjusted Gross Income by Locality / Income Level

County	Total Adjusted Gross Income	\$100,000 and Over	\$75,000 to \$99,999	\$50,000 to \$74,999	s40,000 to \$49,999	Adjusted Gross Ii \$30,000 to \$39,999
Isle of Wight	\$620,630,540	\$203,290,789	\$115,267,282	\$128,317,231	\$45,946,422	\$42,495,540
James City	1,320,834,537	662,464,046	189,519,987	195,491,561	73,351,971	70,124,965
King and Queen	95,311,468	17,608,384	13,791,083	21,910,464	10,743,044	11,392,800
King George	390,152,554	142,947,130	78,895,982	72,731,306	26,317,224	24,641,062
King William	260,579,424	63,623,665	46,650,034	66,415,137	25,384,026	22,552,128
Lancaster	227,635,560	105,126,347	20,795,425	31,545,568	13,500,155	17,239,088
Lee	212,315,906	28,087,132	19,635,658	47,412,840	27,988,591	29,258,239
Loudoun	7,979,403,259	4,960,705,116	1,103,730,483	917,472,890	320,036,304	282,435,106
Louisa	453,597,148	108,374,027	71,542,537	103,987,463	44,343,888	46,298,686
Lunenburg	142,052,419	34,609,817	14,716,754	27,179,154	11,858,340	15,880,272
Madison	213,024,405	58,764,979	32,150,643	47,076,786	20,298,261	18,509,772
Mathews	163,108,148	61,385,304	20,935,966	32,380,059	11,629,368	12,362,907
Mecklenburg	382,568,933	83,103,763	44,088,842	70,518,584	37,477,370	40,370,866
Middlesex	194,716,402	82,873,355	21,740,231	32,989,004	13,497,120	13,739,630
Montgomery	1,168,209,019	348,492,954	160,827,298	240,370,289	104,495,792	100,335,225
Nelson	233,240,511	61,745,002	31,147,086	47,231,198	23,768,349	23,253,447
New Kent	318,693,613	96,272,930	65,755,716	73,264,217	24,694,068	24,375,901
Northampton	168,396,626	54,651,147	14,902,199	25,394,696	14,061,693	16,937,426
Northum be rland	198,933,264	69,592,974		34,095,144	17,252,030	17,762,860
			21,837,835 22,561,074			
Nottoway	171,530,653 520,107,881	27,522,338		37,243,897	17,976,701	19,442,411
Orange	, ,	150,394,447	78,514,618	110,739,633	47,626,410	48,195,984
Page	309,898,585	44,931,966	36,442,813	72,792,593	37,092,029	38,868,176
Patrick	200,146,985	30,407,033	15,897,732	43,207,979	25,754,047	26,515,645
Pittsylvania	830,073,838	130,327,260	113,649,808	202,792,461	96,691,257	87,240,640
Powhatan	513,383,818	192,155,713	96,810,277	108,056,766	35,659,135	31,326,531
Prince Edward	196,133,170	40,784,292	23,853,419	38,471,856	17,845,845	21,660,871
Prince George	513,822,365	144,338,664	105,079,817	115,868,131	39,199,837	40,195,094
Prince William	7,963,715,760	3,547,758,608	1,311,987,490	1,333,316,216	541,348,108	501,101,759
Pulaski	465,608,267	69,929,233	66,589,714	116,745,436	57,919,693	51,658,686
Rappahannock	165,855,333	71,473,314	21,056,105	30,244,590	12,754,047	10,454,190
Richmond	152,462,302	46,360,020	16,999,907	26,818,909	14,129,939	14,279,727
Roanoke	1,929,269,907	746,466,398	286,668,732	387,230,804	146,373,483	130,197,521
Rockbridge	314,303,717	80,817,370	36,302,896	69,520,831	31,408,225	33,385,713
Rockingham	1,170,266,204	299,902,964	150,249,108	262,238,982	121,885,515	119,900,316
Russell	295,114,197	38,193,571	30,171,356	75,827,711	35,901,416	35,617,854
Scott	251,658,447	34,650,258	24,389,167	57,382,304	36,019,725	35,775,298
Shenandoah	595,563,944	126,953,052	76,935,241	140,061,162	66,142,945	66,514,175
Smyth	367,036,705	47,398,855	36,687,247	85,315,699	45,489,260	49,432,368
Southampton	248,809,472	47,967,165	46,213,270	59,577,394	20,644,100	23,397,359
Spotsylvania	2,289,655,841	838,443,300	435,792,022	463,292,976	165,224,263	152,400,039
Stafford	2,465,929,761	1,117,545,076	461,796,920	408,227,489	144,617,106	127,863,175
Surry	93,524,128	15,823,530	15,987,959	20,490,671	9,578,864	9,554,482
Sussex	117,717,038	18,409,205	13,764,531	24,008,972	12,219,291	14,998,985
Tazewell	561,990,635	151,953,511	61,901,696	112,450,045	55,767,955	56,690,940
Warren	620,928,779	161,791,392	107,898,443	146,153,555	58,532,558	55,860,763
Washington	789,409,253	215,167,124	88,367,410	154,094,929	80,543,523	84,513,998
Westmoreland	234,629,909	58,245,302	32,029,041	47,456,574	21,076,361	24,619,210
Wise	439,960,249	80,802,513	46,194,418	108,896,134	51,169,622	49,319,839
Wythe	359,576,062	57,674,450	36,556,728	86,324,375	45,609,410	44,993,733
York	1,308,002,997	582,583,631	227,844,080	217,250,030	74,296,383	74,155,770
Total Counties	\$120,244,566,134	\$57,707,928,429	\$15,982,828,419	\$18,701,667,199	\$7,711,452,154	\$7,442,070,523

Virginia Adjusted Gross Income by Locality / Income Level

## Taxable Year 2003

#### Adjusted Gross Income:

		\$5,000 to	\$10,000 to	\$15,000 to	\$20,000 to	\$25,000 to
City	\$0 to \$4,999	\$9,999	\$14,999	\$19,999	\$24,999	\$29,999
Alexandria	\$11,872,815	\$37,945,925	\$63,293,835	\$86,538,182	\$106,020,525	\$122,271,192
Bedford	772,830	2,098,945	3,303,119	4,673,087	4,056,524	4,205,141
Bristol	4,546,908	12,651,127	18,741,041	24,246,488	25,313,131	27,671,108
Buena Vista	793,365	2,183,243	3,427,740	4,773,160	6,265,798	6,181,139
Charlottesville	6,481,419	16,180,647	22,707,283	34,117,537	35,833,626	34,138,574
Chesapeake	22,693,440	59,930,949	85,702,748	110,500,304	122,602,582	129,645,179
Colonial Heights	2,158,799	5,733,525	8,478,260	11,446,307	12,526,515	14,387,865
Covington	760,474	2,285,763	3,350,972	4,153,021	4,573,367	5,644,475
Danville	6,769,792	20,300,975	31,206,229	39,197,959	39,536,322	33,796,946
Emporia	877,125	2,392,578	3,833,793	4,594,416	5,042,493	5,803,675
Fairfax	2,585,063	6,556,414	9,775,250	12,362,302	14,903,396	16,781,623
Falls Church	1,391,292	3,332,609	4,409,061	6,035,262	7,951,846	7,864,468
Franklin	1,314,903	3,484,127	4,915,460	6,572,087	7,173,216	5,947,020
Fredericksburg	2,781,649	7,718,610	12,681,109	13,180,849	16,848,900	18,121,280
Galax	1,007,571	2,797,430	4,654,537	5,262,447	5,454,591	4,983,771
Hampton	15,029,707	42,744,739	63,615,433	80,251,125	92,616,242	93,383,326
Harrison burg	4,275,116	11,904,723	16,493,326	24,083,107	28,690,136	23,936,981
Hopew ell	2,565,758	8,615,869	11,296,493	15,370,669	19,001,972	19,239,127
Lexington	585,526	1,850,017	2,769,501	3,078,175	3,657,091	3,423,789
Lynchburg	7,804,154	21,647,767	31,757,739	39,828,266	44,102,730	47,311,929
Manassas	3,629,089	9,655,840	13,970,913	20,422,584	22,634,111	29,362,043
Manassas Park	975,916	2,673,279	4,174,376	5,963,586	8,745,660	9,430,401
Martinsville	2,222,024	6,585,315	10,003,263	12,264,898	12,630,187	10,774,541
New port News	20,508,706	60,916,711	90,255,563	117,551,522	122,435,217	125,201,809
Norfolk	25,612,257	80,909,481	123,477,599	146,537,372	149,856,844	149,094,199
Norton	605,993	1,760,007	2,302,258	2,821,696	2,766,384	2,537,521
Petersburg	4,056,109	12,608,887	20,736,431	28,938,689	31,094,879	32,395,246
Poquoson	1,362,554	2,859,746	3,886,520	4,576,693	5,684,365	5,852,004
Portsmouth	10,595,306	35,144,819	55,059,849	64,697,491	71,563,036	73,839,650
Radford	1,784,157	4,343,539	5,015,436	6,699,250	6,868,853	6,123,296
Richmond	23,274,821	68,808,602	107,071,086	142,325,472	158,858,724	167,806,948
Roanoke	11,436,892	32,912,870	51,755,511	75,736,349	87,818,112	83,381,083
Salem	2,846,163	7,357,816	10,784,775	14,285,250	18,434,348	19,415,209
Staunton	2,461,129	7,327,163	10,513,267	14,696,849	17,460,950	19,208,314
Suffolk	7,601,138	22,520,172	32,844,540	40,960,741	45,158,016	47,353,486
Virginia Beach	47,172,842	128,066,766	186,521,691	237,095,495	269,093,114	288,813,797
Waynesboro	2,377,625	6,531,254	9,803,278	14,857,310	17,968,537	18,974,109
Williamsburg	2,114,539	4,723,551	6,400,402	7,898,729	8,053,240	8,408,478
Winchester	3,319,696	9,294,419	12,720,653	16,798,096	21,995,518	22,659,037
Total Cities	\$271,024,662	\$777,356,219	\$1,163,710,340	\$1,505,392,822	\$1,681,291,098	\$1,745,369,779
Total Counties	\$492,198,168	\$1,284,758,378	\$1,894,694,678	\$2,552,404,743	\$3,052,475,340	\$3,422,088,103
Unassigned	\$44,124,309	\$80,896,164	\$86,765,879	\$92,889,628	\$95,020,949	\$94,309,843
Aggregate	\$807.347.139	\$2,143,010,761	\$3,145,170,897	\$4,150,687,193	\$4,828,787,387	\$5,261,767,725
Aggregate	ΨΟΟΙ,ΟΙΙ,1Ο9	Ψ2,110,010,701	ΨΟ,110,110,091	Ψ1,100,001,190	Ψ1,020,101,301	ψ0,201,101,120

Virginia Adjusted Gross Income by Locality / Income Level

	Total Adjusted	\$100,000 and	\$75,000 to	\$50,000 to	\$40,000 to	\$30,000 to
City	Gross Income	Over	\$99,999	\$74,999	\$49,999	\$39,999
Alexandri	\$4,854,085,075	\$2,624,867,041	\$533,568,745	\$669,381,647	\$304,354,400	\$293,970,768
Bedford	75,523,484	15,927,721	8,476,955	15,475,181	8,196,859	8,337,122
Bristo	348,482,471	66,145,999	29,260,818	58,413,484	36,718,242	44,774,125
Buena Vist	79,827,776	8,018,869	7,115,077	20,049,986	10,127,222	10,892,177
Charlottesvill	751,288,000	311,237,326	71,085,181	99,243,006	53,178,682	67,084,719
Chesapeak	3,743,363,374	1,215,264,253	682,126,350	740,041,634	291,290,508	283,565,427
Colonial Height	303,655,488	73,230,702	47,997,272	65,586,502	30,286,594	31,823,147
Covingtor	73,934,129	6,864,057	8,771,908	18,719,589	8,952,980	9,857,523
Danvill	624,036,578	163,717,964	63,843,054	112,186,816	54,409,693	59,070,828
Empori	72,260,787	19,345,830	5,524,667	9,366,454	6,624,295	8,855,461
Fairfa	686,311,868	365,310,389	85,505,447	96,864,962	37,951,676	37,715,346
Falls Church	488,696,198	320,981,923	47,033,963	51,042,613	19,930,825	18,722,336
Franklin	115,639,053	32,612,868	15,555,444	18,855,226	8,563,233	10,645,469
Fredericksbur	434,301,008	181,572,186	47,734,997	63,774,433	31,768,973	38,118,022
Galax	89,611,494	25,084,848	7,347,780	15,757,973	8,219,404	9,041,142
Hamptor	1,790,189,124	346,540,421	276,637,774	399,049,605	185,164,307	195,156,445
Harrisonbur	448,364,481	129,012,111	47,110,403	76,375,577	39,700,543	46,782,458
Hopew el	262,944,233	30,011,371	33,086,768	57,368,422	31,914,595	34,473,189
Lexington	80,676,412	28,781,669	11,073,707	13,831,132	5,790,374	5,835,431
Lynchbur	950,970,606	327,539,844	113,784,233	156,681,498	76,509,817	84,002,629
Manassa	843,820,180	332,506,552	131,462,323	145,698,747	68,356,276	66,121,702
Manassas Parl	241,943,340	69,652,097	43,167,211	51,799,913	23,928,877	21,432,024
Martinsvill	208,851,893	74,055,208	16,421,642	29,375,627	15,061,545	19,457,643
Newport New	2,393,834,736	533,419,555	328,940,586	516,273,864	235,239,956	243,091,247
Norfoll	2,768,810,690	852,388,337	271,095,144	449,814,507	242,282,273	277,742,677
Nortor	55,034,838	12,921,642	5,914,667	11,198,671	5,963,828	6,242,171
Petersbur	359,342,094	45,493,276	34,042,851	62,872,009	38,970,113	48,133,604
Poquosor	272,681,392	124,233,362	49,996,220	43,801,347	15,732,604	14,695,977
Portsmouth	1,168,161,774	177,054,357	151,650,813	256,179,280	129,223,118	143,154,055
Radford	165,014,698	49,636,247	23,474,176	31,300,038	15,021,321	14,748,385
Richmon	3,803,392,724	1,844,865,829	300,360,081	431,811,881	246,094,061	312,115,219
Roanoke	1,367,120,026	390,352,451	124,465,772	237,048,486	127,952,801	144,259,699
Salen	420,110,178	133,855,450	59,102,770	83,921,093	33,860,041	36,247,263
Stauntor	329,347,627	84,121,238	38,678,727	66,267,100	32,768,156	35,844,734
Suffoll	1,262,895,078	406,542,385	211,871,461	260,153,312	94,157,675	93,732,152
Virginia Beacl	8,316,864,758	3,425,880,648	1,122,602,776	1,369,750,526	601,456,913	640,410,190
Waynesbor	290,645,310	67,256,039	34,825,937	56,653,390	29,090,632	32,307,199
Williamsbur	260,271,855	134,606,606	25,151,012	33,197,919	14,901,706	14,815,673
Wincheste	516,681,847	225,788,645	48,411,601	72,395,515	38,237,814	45,060,853
Total Cities	\$41,318,986,677	\$15,276,697,316	\$5,164,276,313	\$6,967,578,965	\$3,257,952,932	\$3,508,336,231
Total Countie	\$120,244,566,134	\$57,707,928,429	\$15,982,828,419	\$18,701,667,199	\$7,711,452,154	\$7,442,070,523
Unassigne	\$2,900,877,001	\$1,614,385,478	\$197,074,719	\$275,026,645	\$147,103,876	\$173,279,511

**Table 1.7** 

# Total Exemptions, Total Deductions, and Number of Returns by Filing Status by Locality

	Exem	ptions		Number	of Deductions			Status	
						Total		M arried	M arried
County	Number	Amount	Stan dard	Itemized	Total (\$)	Returns	Single	Joint	Nonjoint
Accomack	31,699	\$24,770,486	10,663	3,480	\$79,641,044	14,143	8,332	5,348	463
Albemarle	79,740	62,350,497	18,175	16,531	439,556,039	34,706	17,846	15,812	1,048
Alleghany	16,258	12,899,161	5,530	1,442	37,296,002	6,972	3,254	3,581	137
Amelia	11,918	9,462,710	3,413	1,727	33,868,295	5,140	2,575	2,429	136
Amherst	28,216	22,416,723	8,803	3,617	73,534,905	12,420	6,425	5,697	298
Appomattox	13,517	10,729,526	4,264	1,527	34,345,945	5,791	2,832	2,799	160
Arlington	186,278	140,821,676	57,473	50,173	999,493,762	107,646	74,941	28,256	4,449
Augusta	67,412	53,518,428	19,522	9,677	198,715,459	29,199	13,462	15,015	722
Bath	5,243	4,121,262	1,971	468	13,867,494	2,439	1,280	1,104	55
Bedford	63,166	49,953,300	15,948	10,661	199,673,133	26,609	11,348	14,609	652
Bland	5,691	4,491,012	2,046	410	13,296,900	2,456	1,009	1,358	89
Botetourt	30,746	24,326,049	7,380	5,579	108,232,118	12,959	5,367	7,305	287
Brunswick	14,335	11,329,166	4,884	1,459	35,674,059	6,343	3,888	2,195	260
Buchanan	18,323	14,497,085	7,065	835	38,839,530	7,900	3,410	4,377	113
Buckingham	12,039	9,561,410	4,068	1,228	29,295,410	5,296	2,936	2,191	169
Campbell	47,977	38,098,418	14,858	5,934	151,411,629	20,792	10,412	9,887	493
Caroline	22,545	17,885,185	6,358	3,812	102,662,329	10,170	5,651	4,182	337
Carroll	25,522	20,125,746	9,088	2,091	56,535,103	11,179	4,898	5,891	390
Charles City	6,751	5,350,134	2,088	1,112	22,378,985	3,200	1,837	1,258	105
Charlotte	11,407	8,983,055	3,773	1,076	26,760,940	4,849	2,531	2,148	170
Chesterfield	283,505	223,429,311	55,821	64,724	1,182,694,035	120,545	60,209	56,677	3,659
Clarke	12,980	10,210,405	3,010	2,689	52,080,558	5,699	2,776	2,747	176
Craig	4,840	3,840,370	1,504	574	12,014,717	2,078	918	1,118	42
Culpeper	37,817	29,864,747	9,125	6,901	134,624,761	16,026	7,989	7,587	450
Cumberland	8,098	6,390,602	2,488	1,015	20,984,840	3,503	1,827	1,527	149
Dickenson	12,469	9,905,859	4,788	457	24,200,115	5,245	2,156	3,009	80
Dinwiddie	23,177	18,431,620	6,465	3,786	69,372,904	10,251	5,569	4,347	335
Essex	9,773	7,726,908	3,055	1,412	29,552,293	4,467	2,651	1,685	131
Fairfax	1,032,545	802,960,661	191,680	276,815	6,013,761,412	468,495	249,241	199,884	19,370
Fauquier	62,080	48,849,655	12,198	14,141	367,709,332	26,339	12,476	13,010	853
Floyd	13,013	10,327,147	4,301	1,269	31,443,974	5,570	2,406	3,022	142
Fluvanna	21,800	17,125,156	5,011	4,175	69,273,226	9,186	4,150	4,714	322
Franklin	47,222	37,381,809	14,811	5,930	134,815,148	20,741	9,650	10,486	605
Frederick	68,038	53,404,107	16,828	12,470	274,009,954	29,298	14,142	14,360	796
Giles	15,983	12,645,881	5,639	1,340	36,480,160	6,979	3,203	3,576	200
Gloucester	34,275	27,101,109	8,862	6,102	126,281,676	14,964	7,238	7,178	548
Goochland	18,311	14,504,726	3,770	4,155	146,048,897	7,925	3,527	4,134	264
Grayson	14,879	11,736,727	5,529	1,042	32,724,062	6,571	2,912	3,413	246
Greene	15,431	12,190,837	4,014	2,661	46,263,370	6,675	3,205	3,294	176
Greensville	11,346	9,008,093	3,947	1,316	28,056,913	5,263	3,480	1,417	366
Halifax	32,555	25,734,277	11,046	3,071	105,545,439	14,117	7,671	5,906	540
Hanover	97,028	76,879,909	18,841	21,333	382,297,767	40,174	17,986	21,149	1,039
Henrico	273,912	215,853,832	64,518	59,829	1,151,812,263	124,347	72,112	48,385	3,850
Henry	54,220	42,962,904	19,157	5,224	139,930,010	24,381	12,742	10,548	1,091
Highland	2,313	1,827,624	798	220	7,363,141	1,018	473	519	26

# Total Exemptions, Total Deductions, and Number of Returns by Filing Status by Locality

	Exemptions		Ī	Number	of Deductions		Status		
		*				Total		M arried	M arried
County	Number	Amount	Stan dard	Itemized	Total (\$)	Returns	Single	Joint	Nonjoint
Isle of Wight	31,732	\$25,091,942	7,670	5,968	\$1,258,217,570	13,638	6,516	6,418	704
James City	55,631	43,417,840	11,160	12,085	241,081,698	23,245	10,728	11,642	875
King and Queen	6,155	4,890,616	1,954	821	16,943,917	2,775	1,566	1,147	62
King George	17,978	13,986,929	4,255	3,537	60,188,688	7,792	3,770	3,549	473
King William	13,686	10,885,068	3,325	2,591	45,513,598	5,916	2,865	2,888	163
Lancaster	12,453	9,837,908	3,293	1,989	48,924,140	5,282	2,791	2,328	163
Lee	18,660	14,706,656		1,202	38,266,835	7,867	3,427	4,112	328
Loudoun	238,469	184,780,562		65,705	1,414,838,458	100,436		49,951	3,895
Louisa	26,111	20,687,877	7,247	4,275	80,009,638	11,522	5,709	5,450	363
Lunenburg	10,164	8,083,467		858	23,927,728	4,498	2,522	1,853	123
Madison	12,251	9,711,945		1,724	35,784,119	5,294		2,606	149
Mathews	8,993	7,129,386		1,506	33,238,352	3,748		2,005	121
Mecklenburg	29,336	23,053,786		3,138	72,339,668	13,005	7,262	5,236	507
Middlesex	10,041	7,925,036		1,572	34,789,736	4,368	2,087	2,155	126
Montgomery	65,345	50,838,371	21,218	10,190	703,738,102	31,408	17,139	13,162	1,107
Nelson	13,865	10,942,460		1,998	42,538,241	6,240	3,161	2,912	167
New Kent	15,094	11,981,822		3,358	56,467,819	6,617		3,450	216
Northampton	11,834	9,274,536		1,271	31,675,595	5,292	3,226	1,888	178
Northumberland	12,985	10,260,411	3,572	1,826	41,359,873	5,398	2,644	2,605	149
Nottow ay	13,309	10,579,148		1,380	32,599,427	5,775	3,287	2,305	183
Orange	28,925			5,014		12,465	6,106	5,964	395
Page	22,500	17,876,425		2,155	54,929,395	10,060	5,155	4,657	248
Patrick	16,145	12,738,121		1,390	36,965,971	7,108	3,233	3,613	262
	58,903	46,773,142		6,705	149,524,517	25,815	12,912	12,072	831
Pittsylvania Powhatan	23,216	18,373,282	4,413	5,226	87,970,177	9,639	3,982	5,403	254
Prince Edward	14,693			1,678		6,407	3,795	2,391	221
		11,591,845			37,305,128	•			
Prince George Prince William	26,449	20,759,901	6,485	5,091	141,579,048	11,576		5,226	740 6,652
	323,446	252,892,132		82,294	1,596,742,118	140,519	73,425	60,442	
Pulaski	31,251	24,793,870		3,339	78,949,832	14,168	7,060	6,739	369 104
Rappahannock	7,534	5,935,733		1,416	30,228,494	3,340	1,628	1,608	
Richmond	9,775	7,116,366	3,099	1,559	27,041,753	4,658	2,661	1,662	335
Roanoke	91,846	72,405,966		18,158	380,414,691	39,644		19,910	991
Rockbridge	19,902	15,677,325		2,565	57,661,703	8,737	4,233	4,300	204
Rockingham	71,297	56,464,668		9,417	201,183,044	30,616	14,740	15,150	726
Russell	23,659	18,807,365	8,849	1,282	54,777,368	10,131	4,229	5,678	224
Scott	19,268	15,100,403	I	1,190	42,083,802	8,460	3,476	4,554	430
Shenandoah	37,562	29,707,948		5,249	104,976,879	16,538	8,385	7,764	389
Smyth	29,577	23,434,464		2,008	64,804,532	13,054	6,302	6,383	369
Southampton	16,122	12,715,038		2,355	45,365,171	6,946	3,638	3,042	266
Spotsylvania	106,007	83,245,909		23,551	421,976,231	44,440		21,324	1,807
Stafford	104,394	81,349,874		24,193	547,298,411	43,166	19,764	20,844	2,558
Surry	6,343	4,931,491		964	18,423,232	2,865	1,559	1,099	207
Sussex	8,884	7,027,014		1,056	24,563,901	3,994		1,325	147
Tazew ell	37,967	29,917,395	· ·	3,004	86,571,746	16,377		8,744	501
Warren	33,259	26,306,046	-	6,112	110,786,466	14,682	7,658	6,626	398
Washington	49,262			5,179		22,272		10,882	1,388
Westmoreland	15,661	12,376,406		2,393	47,470,907	6,874		2,756	239
Wise	31,961	25,284,311	12,008	1,953	118,048,189	13,961	6,391	7,124	446
Wythe	26,165	20,652,453		2,356	63,193,558	11,716		5,771	308
York	58,285			12,607	231,654,725	24,997		11,996	1,577
Total Counties	4,880,743	\$3,825,241,454	1,171,464	993,943	\$22,712,888,999	2,165,407	1,113,935	971,845	79,627

Total Exemptions, Total Deductions, and Number of Returns by Filing Status by Locality

Ctty         Number         Amount         Standard         Itemized         Total (8)         Neturns         Single         Joint         No.00           Alexandria         128,501         \$96,436,874         37,922         36,474         \$724,482,495         74,396         1,451         1,004         3.6           Beriatol         \$2,826         1,459,787         1,133         671         14,792,495         2,508         1,431         1,004         3.3           Buena Vista         6,156         4,821,066         2,121         689         15,433,529         2,210         1,520         1,720         1,520         1,430         1,520         1,441,530         1,513         3,010         55,789,125         8,161         4,626         3,319         1,520         1,421         6,62         3,319         1,520         1,152         1,520         1,520         1,520         1,520		Exe	mptions	Number of Deductions				Status		
Alexandria   128,501   \$96,436,874   \$7,922   \$36,474   \$724,482,405   \$74,396   \$52,188   \$18,511   \$3.6     Bristol   23,826   17,626,351   10,125   2,898   \$54,67,300   13,023   6,133   3,503   3,3     Buena Vista   6,156   4,821,066   2,121   689   15,433,529   2,810   1,520   1,215     Charlottesville   35,810   26,819,203   12,818   6,367   126,038,149   19,248   12,999   5,237   1,0     Chesapeake   193,130   151,389,161   43,142   41,569   715,807,090   84,711   43,419   35,407   5,8     Colonial Heights   18,336   14,414,530   5,151   3,010   55,789,125   8,161   4,626   3,319   5,8     Cowington   5,626   4,430,816   2,236   387   12,209,205   2,623   1,504   1,054     Danville   44,428   34,911,308   15,503   5,172   114,035,073   20,673   12,915   63,323   1,4     Emporia   5,327   4,152,867   1,893   574   12,913,959   2,467   1,705   580   1,4     Fairfax   23,591   17,596,784   5,196   6,273   115,593,150   11,469   6,405   4,413   6,4     Fairfax   23,591   17,596,784   5,196   6,273   115,593,150   11,469   6,405   4,413   6,4     Fradickaburg   19,044   14,817,699   6,584   3,337   124,661,701   9,921   6,553   2,289   1,133   2,2     Frederickaburg   10,44   14,817,699   6,584   3,337   124,661,701   9,921   6,553   2,852   5,6     Galax   6,682   5,200,007   2,361   6,22   15,910,002   2,983   1,625   1,213   1,2     Hampton   11,357   88,172,367   32,765   19,593   368,300,627   52,349   31,299   17,767   3,2     Harrisonburg   27,960   21,678,050   9,628   3,724   81,966,042   13,352   8,614   4,610   3,400   1,400			-				Total		M arried	M arried
Bedford	City	Number	Amount	Stan dard	Itemized	Total (\$)	Returns	Single	Joint	Nonjoint
Brisal	Alexandria	128,501	\$96,436,874	37,922	36,474	\$724,482,405	74,396	52,188	18,511	3,697
Buena Vista	Bedford	5,662	4,459,787	1,837	671	14,792,495	2,508	1,431	1,004	73
Charlottesville         35,810         26,819,203         12,881         6,367         126,038,149         19,248         12,999         5,237         1,0           Chesapeake         193,130         151,389,161         43,142         41,569         715,807,090         84,711         43,419         35,407         5,8           Covington         5,626         4,430,816         2,236         387         12,209,205         2,623         1,504         1,005           Danville         44,428         349,113,08         15,503         5,172         114,035,073         20,675         12,915         6,323         1,4           Emporia         5,327         4,152,867         1,893         574         12,913,959         2,467         1,705         580         1           Fairfax         23,591         17,596,784         5,196         6,273         11,169         6,605         4,413         6           Falls Church         13,251         9,913,635         2,896         3,466         74,320,797         6,362         3,700         2,289         1,133         2         2,289         1,133         2         2,289         1,133         2         2,261         3,310         2,279         3,1299         17,767	Bristol	23,826	17,626,351	10,125	2,898	56,467,300	13,023	6,133	3,503	3,387
Chesapeake	Buena Vista	6,156	4,821,066	2,121	689	15,433,529	2,810	1,520	1,215	75
Colonial Heights         18,236         14,414,530         5,151         3,010         55,789,125         8,161         4,626         3,319         2           Covington         5,626         4,430,816         2,236         387         12,209,205         2,623         1,504         1,054           Danville         44,428         34,911,308         15,503         5,172         114,035,073         20,675         12,915         6,323         1,4           Emporia         5,327         4,152,867         1,893         574         12,913,959         2,467         1,705         580         1           Fairfax         23,591         17,596,784         5,196         6,273         115,593,150         11,469         6,055         4,413         6           Fails Church         13,251         9,913,635         2,896         3,466         74,320,797         6,632         3,700         2,361         3           Franklin         8,024         6,246,116         2,494         1,131         22,089,877         3,625         2,289         1,133         2           Glax         6,682         5,200,007         2,361         622         15,910,002         2,983         1,625         1,213         1	Charlottesville	35,810	26,819,203	12,881	6,367	126,038,149	19,248	12,999	5,237	1,012
Covington         5,626         4,430,816         2,236         387         12,209,205         2,623         1,504         1,054           Danville         44,428         34,911,308         15,503         5,172         114,035,073         20,675         12,915         6,323         1,4           Emporia         5,327         4,152,867         1,893         574         12,913,959         2,467         1,705         580         1           Fairfax         23,591         17,596,784         5,196         6,273         115,593,150         11,469         6,405         4,413         6           Falls Church         13,251         9,913,635         2,896         3,466         74,320,797         6,362         2,289         1,133         2           Fredericksburg         19,644         14,817,689         6,584         3,337         124,061,701         9,921         6,553         2,852         2,852         2,852         2,852         2,53         1,625         1,213         1           Hampton         112,357         88,172,367         32,756         19,593         368,300,627         52,349         31,299         17,767         3,2           Harrisonburg         27,960         21,678,050	Chesapeake	193,130	151,389,161	43,142	41,569	715,807,090	84,711	43,419	35,407	5,885
Danville	Colonial Heights	18,236	14,414,530	5,151	3,010	55,789,125	8,161	4,626	3,319	216
Emporia   5,327   4,152,867   1,893   574   12,913,959   2,467   1,705   580   1	Covington	5,626	4,430,816	2,236	387	12,209,205	2,623	1,504	1,054	65
Fairfax	Danville	44,428	34,911,308	15,503	5,172	114,035,073	20,675	12,915	6,323	1,437
Falls Church	Emporia	5,327	4,152,867	1,893	574	12,913,959	2,467	1,705	580	182
Franklin         8,024         6,246,116         2,494         1,131         22,089,877         3,625         2,289         1,133         2           Fredericksburg         19,644         14,817,689         6,584         3,337         124,061,701         9,921         6,553         2,852         5           Galax         6,682         5,200,007         2,361         622         15,910,002         2,983         1,625         1,213         1           Hampton         112,357         88,172,367         32,756         19,593         368,300,627         52,349         31,299         17,767         3,2           Harrisonburg         27,960         21,678,050         9,628         3,724         81,966,042         13,352         8,614         4,401         3           Hopewell         19,938         15,747,650         6,649         2,474         50,864,028         9,123         5,868         2,999         3           Lynchburg         55,655         43,480,720         17,338         8,034         171,007,961         2,168         1,291         806           Lynchburg         55,655         43,480,720         17,338         8,034         171,007,961         25,341         6,534         3,537	Fairfax	23,591	17,596,784	5,196	6,273	115,593,150	11,469	6,405	4,413	651
Fredericksburg         19,644         1,817,689         6,584         3,337         124,061,701         9,921         6,553         2,852         5           Galax         6,682         5,200,007         2,361         622         15,910,002         2,983         1,625         1,213         1           Hampton         112,357         88,172,367         32,756         19,593         368,300,627         52,349         31,299         17,767         3,2           Harrisonburg         27,960         21,678,050         9,628         3,724         81,966,042         13,352         8,614         4,401         3           Hopewell         19,938         15,747,650         6,649         2,474         50,864,208         9,123         5,866         2,909         3           Lexington         4,583         3,501,611         1,385         783         15,072,976         2,168         1,291         806           Lynchburg         55,655         43,450,720         17,338         8,034         17,079,796         2,168         1,291         806           Manassas         37,759         29,327,796         7,856         8,871         159,386,566         16,727         9,643         6,501         5	Falls Church	13,251	9,913,635	2,896	3,466	74,320,797	6,362	3,700	2,361	301
Galax         6,682         5,200,007         2,361         622         15,910,002         2,983         1,625         1,213         1           Hampton         112,357         88,172,367         32,756         19,593         368,300,627         52,349         31,299         17,767         3,2           Harrisonburg         27,960         21,678,050         9,628         3,724         81,966,042         13,352         8,614         4,401         3           Hopewell         19,938         15,747,650         6,649         2,474         50,864,208         9,123         5,886         2,909         3           Lexington         4,583         3,501,611         1,385         783         15,072,976         2,168         1,291         806           Lynchburg         55,655         43,450,720         17,338         8,034         171,007,961         25,372         15,341         9,209         8           Manassas         37,759         29,327,796         7,856         8,871         159,386,666         16,272         9,643         6,501         5           Martinsville         13,977         10,922,850         4,815         1,703         89,366,959         6,518         4,115         2,039	Franklin	8,024	6,246,116	2,494	1,131	22,089,877	3,625	2,289	1,133	203
Hampton	Fredericksburg	19,644	14,817,689	6,584	3,337	124,061,701	9,921	6,553	2,852	516
Harrisonburg   27,960   21,678,050   9,628   3,724   81,966,042   13,352   8,614   4,401   3     Hopewell   19,938   15,747,650   6,649   2,474   50,864,208   9,123   5,886   2,909   3     Lexington   4,583   3,501,611   1,385   783   15,072,976   2,168   1,291   806     Lynchburg   55,655   43,450,720   17,338   8,034   171,007,961   25,372   15,341   9,209   8     Manassas   37,759   29,327,796   7,856   8,871   159,386,566   16,727   9,643   6,501   5     Manassas Park   11,956   9,418,387   2,302   2,904   53,242,697   5,206   2,899   2,152   1     Martinsville   13,977   10,922,850   4,815   1,703   89,66,959   6,518   4,115   2,039   3     Newport News   150,487   117,889,008   45,590   24,313   509,152,788   69,903   42,600   22,646   4,6     Norton   3,696   2,853,847   1,466   303   7,876,999   1,769   1,022   696     Petersburg   28,838   22,762,851   9,578   4,134   83,127,662   13,712   10,353   2,869   4     Poquoson   12,355   9,744,824   2,257   2,754   55,855,411   5,011   2,107   2,724   1     Portsmouth   82,905   65,516,886   25,268   12,989   242,392,518   38,257   24,874   11,327   2,0     Radford   9,504   7,423,416   3,347   1,269   27,176,714   4,616   2,739   1,778     Richmond   160,176   123,304,879   52,653   29,993   707,416,842   82,646   60,902   18,485   3,2     Roanoke   82,275   64,651,007   27,812   12,420   293,468,854   40,232   26,149   12,803   1,2     Salem   23,243   18,337,732   6,581   3,854   74,898,196   10,435   5,650   4,551   2     Sulffolk   67,803   53,220,238   16,276   13,228   759,779,604   29,504   15,143   12,149   2,2     Virginia Beach   375,207   292,956,506   93,141   80,976   1,488,100,553   174,117   95,748   65,119   13,2     Waynesboro   19,285   15,229,284   6,169   2,475   5,570,819   5,837   3,646   5,421   3,691   2     Virginia Beach   375,207   292,956,506   93,141   80,976   1,488,100,553   174,117   95,748   65,119   13,2     Winchester   24,710   19,001,727   8,086   3,690   80,839,542   11,776   7,330   4,021   4     Total Cities   2,062	Galax	6,682	5,200,007	2,361	622	15,910,002	2,983	1,625	1,213	145
Hopewell	Hampton	112,357	88,172,367	32,756	19,593	368,300,627	52,349	31,299	17,767	3,283
Lexington         4,583         3,501,611         1,385         783         15,072,976         2,168         1,291         806           Lynchburg         55,655         43,450,720         17,338         8,034         171,007,961         25,372         15,341         9,209         8           Manassas         37,759         29,327,796         7,856         8,871         159,386,566         16,727         9,643         6,501         5           Manassas Park         11,956         9,418,387         2,302         2,904         53,242,697         5,206         2,899         2,152         1           Martinsville         13,977         10,922,850         4,815         1,703         89,366,959         6,518         4,115         2,039         3           New port News         150,487         117,889,008         45,590         24,313         509,152,788         69,903         42,600         22,646         4,6           Norfolk         168,434         131,212,452         56,570         25,333         530,678,170         81,903         54,610         21,416         5.8           Norton         3,696         2,8838         22,762,851         9,578         4,134         83,127,662         13,712 <t< td=""><td>Harrison burg</td><td>27,960</td><td>21,678,050</td><td>9,628</td><td>3,724</td><td>81,966,042</td><td>13,352</td><td>8,614</td><td>4,401</td><td>337</td></t<>	Harrison burg	27,960	21,678,050	9,628	3,724	81,966,042	13,352	8,614	4,401	337
Lynchburg         55,655         43,450,720         17,338         8,034         171,007,961         25,372         15,341         9,209         8           Manassas         37,759         29,327,796         7,856         8,871         159,386,566         16,727         9,643         6,501         5           Manassas         Park         11,956         9,418,387         2,302         2,904         53,242,697         5,206         2,899         2,152         1           Martinsville         13,977         10,922,850         4,815         1,703         89,366,959         6,518         4,115         2,039         3           Newport News         150,487         117,889,008         45,590         24,313         509,152,788         69,903         42,600         22,646         4,6           Norton         3,696         2,853,847         1,466         303         7,876,999         1,769         1,022         696           Petersburg         28,838         22,762,851         9,578         4,134         83,127,662         13,712         10,353         2,869         4           Poquoson         12,355         9,744,824         2,257         2,754         55,855,411         5,011         2,107	Hopew ell	19,938	15,747,650	6,649	2,474	50,864,208	9,123	5,886	2,909	328
Manassas         37,759         29,327,796         7,856         8,871         159,386,566         16,727         9,643         6,501         5           Manassas Park         11,956         9,418,387         2,302         2,904         53,242,697         5,206         2,899         2,152         1           Martinsville         13,977         10,922,850         4,815         1,703         89,366,959         6,518         4,115         2,039         3           Newport News         150,487         117,889,008         45,590         24,313         509,152,788         69,903         42,600         22,646         4,6           Norton         3,696         2,853,847         1,466         303         7,876,999         1,769         1,022         696           Petersburg         28,838         22,762,851         9,578         4,134         83,127,662         13,712         10,353         2,869         4           Poquoson         12,355         9,744,824         2,257         2,754         55,855,411         5,011         2,107         2,724         1           Portsmouth         82,905         65,516,868         25,268         12,989         242,392,518         38,257         24,874         11,327	Lexington	4,583	3,501,611	1,385	783	15,072,976	2,168	1,291	806	71
Manassas Park         11,956         9,418,387         2,302         2,904         53,242,697         5,206         2,899         2,152         1           Martinsville         13,977         10,922,850         4,815         1,703         89,366,959         6,518         4,115         2,039         3           New port News         150,487         117,889,008         45,590         24,313         509,152,788         69,903         42,600         22,646         4,6           Norfolk         168,434         131,212,452         56,570         25,333         530,678,170         81,903         54,610         21,416         5,8           Norton         3,696         2,853,847         1,466         303         7,876,999         1,769         1,022         696           Petersburg         28,838         22,762,851         9,578         4,134         83,127,662         13,712         10,353         2,869         4           Poquoson         12,355         9,744,824         2,257         2,754         55,855,411         5,011         2,107         2,724         1           Portsmouth         82,905         65,516,886         25,268         12,989         242,325,18         38,257         24,874 <th< td=""><td>Lynchburg</td><td>55,655</td><td>43,450,720</td><td>17,338</td><td>8,034</td><td>171,007,961</td><td>25,372</td><td>15,341</td><td>9,209</td><td>822</td></th<>	Lynchburg	55,655	43,450,720	17,338	8,034	171,007,961	25,372	15,341	9,209	822
Martinsville         13,977         10,922,850         4,815         1,703         89,366,959         6,518         4,115         2,039         3           New port News         150,487         117,889,008         45,590         24,313         509,152,788         69,903         42,600         22,646         4,6           Norfolk         168,434         131,212,452         56,570         25,333         530,678,170         81,903         54,610         21,416         5,8           Norton         3,696         2,853,847         1,466         303         7,876,999         1,769         1,022         696           Petersburg         28,838         22,762,851         9,578         4,134         83,127,662         13,712         10,353         2,869         4           Poquoson         12,355         9,744,824         2,257         2,754         55,855,411         5,011         2,107         2,724         1           Portsmouth         82,905         65,516,886         25,268         12,989         242,392,518         38,257         24,874         11,327         2,0           Radford         9,504         7,423,416         3,347         1,269         27,176,714         4,616         2,739         1,	Manassas	37,759	29,327,796	7,856	8,871	159,386,566	16,727	9,643	6,501	583
Newport News         150,487         117,889,008         45,590         24,313         509,152,788         69,903         42,600         22,646         4,6           Norfolk         168,434         131,212,452         56,570         25,333         530,678,170         81,903         54,610         21,416         5,8           Norton         3,696         2,853,847         1,466         303         7,876,999         1,769         1,022         696           Petersburg         28,838         22,762,851         9,578         4,134         83,127,662         13,712         10,353         2,869         4           Poquoson         12,355         9,744,824         2,257         2,754         55,855,411         5,011         2,107         2,724         1           Portsmouth         82,905         65,516,886         25,268         12,989         242,392,518         38,257         24,874         11,327         2,0           Radford         9,504         7,423,416         3,347         1,269         27,176,714         4,616         2,739         1,778           Richmond         160,176         123,304,879         52,653         29,993         707,416,842         82,646         60,902         18,485	Manassas Park	11,956	9,418,387	2,302	2,904	53,242,697	5,206	2,899	2,152	155
Norfolk         168,434         131,212,452         56,570         25,333         530,678,170         81,903         54,610         21,416         5,8           Norton         3,696         2,853,847         1,466         303         7,876,999         1,769         1,022         696           Petersburg         28,838         22,762,851         9,578         4,134         83,127,662         13,712         10,353         2,869         4           Poquoson         12,355         9,744,824         2,257         2,754         55,855,411         5,011         2,107         2,724         1           Portsmouth         82,905         65,516,886         25,268         12,989         242,392,518         38,257         24,874         11,327         2,0           Radford         9,504         7,423,416         3,347         1,269         27,176,714         4,616         2,739         1,778           Richmond         160,176         123,304,879         52,653         29,993         707,416,842         82,646         60,902         18,485         3,2           Roanoke         82,275         64,651,007         27,812         12,420         293,468,854         40,232         26,149         12,803         1,	Martinsville	13,977	10,922,850	4,815	1,703	89,366,959	6,518	4,115	2,039	364
Norton         3,696         2,853,847         1,466         303         7,876,999         1,769         1,022         696           Petersburg         28,838         22,762,851         9,578         4,134         83,127,662         13,712         10,353         2,869         4           Poquoson         12,355         9,744,824         2,257         2,754         55,855,411         5,011         2,107         2,724         1           Portsmouth         82,905         65,516,886         25,268         12,989         242,392,518         38,257         24,874         11,327         2,0           Radford         9,504         7,423,416         3,347         1,269         27,176,714         4,616         2,739         1,778           Richmond         160,176         123,304,879         52,653         29,993         707,416,842         82,646         60,902         18,485         3,2           Roanoke         82,275         64,651,007         27,812         12,420         293,468,854         40,232         26,149         12,803         1,2         3           Staunton         20,061         15,838,478         6,548         2,816         116,613,035         9,364         5,421         3,691	Newport News	150,487	117,889,008	45,590	24,313	509,152,788	69,903	42,600	22,646	4,657
Petersburg         28,838         22,762,851         9,578         4,134         83,127,662         13,712         10,353         2,869         4           Poquoson         12,355         9,744,824         2,257         2,754         55,855,411         5,011         2,107         2,724         1           Portsmouth         82,905         65,516,886         25,268         12,989         242,392,518         38,257         24,874         11,327         2,0           Radford         9,504         7,423,416         3,347         1,269         27,176,714         4,616         2,739         1,778           Richmond         160,176         123,304,879         52,653         29,993         707,416,842         82,646         60,902         18,485         3,2           Roanoke         82,275         64,651,007         27,812         12,420         293,468,854         40,232         26,149         12,803         1,2           Salem         23,243         18,337,732         6,581         3,854         74,898,196         10,435         5,650         4,551         2           Stunton         20,061         15,838,478         6,548         2,816         116,613,035         9,364         5,421         3,691<	Norfolk	168,434	131,212,452	56,570	25,333	530,678,170	81,903	54,610	21,416	5,877
Poquoson         12,355         9,744,824         2,257         2,754         55,855,411         5,011         2,107         2,724         1           Portsmouth         82,905         65,516,886         25,268         12,989         242,392,518         38,257         24,874         11,327         2,0           Radford         9,504         7,423,416         3,347         1,269         27,176,714         4,616         2,739         1,778           Richmond         160,176         123,304,879         52,653         29,993         707,416,842         82,646         60,902         18,485         3,2           Roanoke         82,275         64,651,007         27,812         12,420         293,468,854         40,232         26,149         12,803         1,2           Salem         23,243         18,337,732         6,581         3,854         74,898,196         10,435         5,650         4,551         2           Staunton         20,061         15,838,478         6,548         2,816         116,613,035         9,364         5,421         3,691         2           Suffolk         67,803         53,220,238         16,276         13,228         759,779,604         29,504         15,143         12,14	Norton	3,696	2,853,847	1,466	303	7,876,999	1,769	1,022	696	51
Portsmouth         82,905         65,516,886         25,268         12,989         242,392,518         38,257         24,874         11,327         2,0           Radford         9,504         7,423,416         3,347         1,269         27,176,714         4,616         2,739         1,778           Richmond         160,176         123,304,879         52,653         29,993         707,416,842         82,646         60,902         18,485         3,2           Roanoke         82,275         64,651,007         27,812         12,420         293,468,854         40,232         26,149         12,803         1,2           Salem         23,243         18,337,732         6,581         3,854         74,898,196         10,435         5,650         4,551         2           Staunton         20,061         15,838,478         6,548         2,816         116,613,035         9,364         5,421         3,691         2           Suffolk         67,803         53,220,238         16,276         13,228         759,779,604         29,504         15,143         12,149         2,2           Virginia Beach         375,207         292,956,506         93,141         80,976         1,488,100,553         174,117         95,748 <td>Petersburg</td> <td>28,838</td> <td>22,762,851</td> <td>9,578</td> <td>4,134</td> <td>83,127,662</td> <td>13,712</td> <td>10,353</td> <td>2,869</td> <td>490</td>	Petersburg	28,838	22,762,851	9,578	4,134	83,127,662	13,712	10,353	2,869	490
Radford         9,504         7,423,416         3,347         1,269         27,176,714         4,616         2,739         1,778           Richmond         160,176         123,304,879         52,653         29,993         707,416,842         82,646         60,902         18,485         3,2           Roanoke         82,275         64,651,007         27,812         12,420         293,468,854         40,232         26,149         12,803         1,2           Salem         23,243         18,337,732         6,581         3,854         74,898,196         10,435         5,650         4,551         2           Staunton         20,061         15,838,478         6,548         2,816         116,613,035         9,364         5,421         3,691         2           Suffolk         67,803         53,220,238         16,276         13,228         759,779,604         29,504         15,143         12,149         2,2           Virginia Beach         375,207         292,956,506         93,141         80,976         1,488,100,553         174,117         95,748         65,119         13,2           Waynesboro         19,285         15,229,284         6,169         2,437         86,301,123         8,606         4,843	Poquoson	12,355	9,744,824	2,257	2,754	55,855,411	5,011	2,107	2,724	180
Richmond         160,176         123,304,879         52,653         29,993         707,416,842         82,646         60,902         18,485         3,2           Roanoke         82,275         64,651,007         27,812         12,420         293,468,854         40,232         26,149         12,803         1,2           Salem         23,243         18,337,732         6,581         3,854         74,898,196         10,435         5,650         4,551         2           Staunton         20,061         15,838,478         6,548         2,816         116,613,035         9,364         5,421         3,691         2           Suffolk         67,803         53,220,238         16,276         13,228         759,779,604         29,504         15,143         12,149         2,2           Virginia Beach         375,207         292,956,506         93,141         80,976         1,488,100,553         174,117         95,748         65,119         13,2           Waynesboro         19,285         15,229,284         6,169         2,437         86,301,123         8,606         4,843         3,527         2           Williamsburg         11,670         8,546,582         3,362         2,475         50,570,819         5,837	Portsmouth	82,905	65,516,886	25,268	12,989	242,392,518	38,257	24,874	11,327	2,056
Roanoke         82,275         64,651,007         27,812         12,420         293,468,854         40,232         26,149         12,803         1,2           Salem         23,243         18,337,732         6,581         3,854         74,898,196         10,435         5,650         4,551         2           Staunton         20,061         15,838,478         6,548         2,816         116,613,035         9,364         5,421         3,691         2           Suffolk         67,803         53,220,238         16,276         13,228         759,779,604         29,504         15,143         12,149         2,2           Virginia Beach         375,207         292,956,506         93,141         80,976         1,488,100,553         174,117         95,748         65,119         13,2           Waynesboro         19,285         15,229,284         6,169         2,437         86,301,123         8,606         4,843         3,527         2           Williamsburg         11,670         8,546,582         3,362         2,475         50,570,819         5,837         3,364         2,113         3           Winchester         24,710         19,001,727         8,086         3,690         80,839,542         11,776	Radford	9,504	7,423,416	3,347	1,269	27,176,714	4,616	2,739	1,778	99
Salem         23,243         18,337,732         6,581         3,854         74,898,196         10,435         5,650         4,551         2           Staunton         20,061         15,838,478         6,548         2,816         116,613,035         9,364         5,421         3,691         2           Suffolk         67,803         53,220,238         16,276         13,228         759,779,604         29,504         15,143         12,149         2,2           Virginia Beach         375,207         292,956,506         93,141         80,976         1,488,100,553         174,117         95,748         65,119         13,2           Waynesboro         19,285         15,229,284         6,169         2,437         86,301,123         8,606         4,843         3,527         2           Williamsburg         11,670         8,546,582         3,362         2,475         50,570,819         5,837         3,364         2,113         3           Winchester         24,710         19,001,727         8,086         3,690         80,839,542         11,776         7,330         4,021         4           Total Cities         2,062,728         \$1,603,945,342         599,775         383,710         \$8,303,400,723         983,4	Richmond	160,176	123,304,879	52,653	29,993	707,416,842	82,646	60,902	18,485	3,259
Staunton         20,061         15,838,478         6,548         2,816         116,613,035         9,364         5,421         3,691         2           Suffolk         67,803         53,220,238         16,276         13,228         759,779,604         29,504         15,143         12,149         2,2           Virginia Beach         375,207         292,956,506         93,141         80,976         1,488,100,553         174,117         95,748         65,119         13,2           Waynesboro         19,285         15,229,284         6,169         2,437         86,301,123         8,606         4,843         3,527         2           Williamsburg         11,670         8,546,582         3,362         2,475         50,570,819         5,837         3,364         2,113         3           Winchester         24,710         19,001,727         8,086         3,690         80,839,542         11,776         7,330         4,021         4           Total Cities         2,062,728         \$1,603,945,342         599,775         383,710         \$8,303,400,723         983,485         600,955         323,824         58,7           Total Counties         4,880,743         \$3,825,241,454         1,171,464         993,943         \$22	Roanoke	82,275	64,651,007	27,812	12,420	293,468,854	40,232	26,149	12,803	1,280
Sulfolk         67,803         53,220,238         16,276         13,228         759,779,604         29,504         15,143         12,149         2,2           Virginia Beach         375,207         292,956,506         93,141         80,976         1,488,100,553         174,117         95,748         65,119         13,2           Waynesboro         19,285         15,229,284         6,169         2,437         86,301,123         8,606         4,843         3,527         2           Williamsburg         11,670         8,546,582         3,362         2,475         50,570,819         5,837         3,364         2,113         3           Winchester         24,710         19,001,727         8,086         3,690         80,839,542         11,776         7,330         4,021         4           Total Cities         2,062,728         \$1,603,945,342         599,775         383,710         \$8,303,400,723         983,485         600,955         323,824         58,7           Total Counties         4,880,743         \$3,825,241,454         1,171,464         993,943         \$22,712,888,999         2,165,407         1,113,935         971,845         79,6           Unassigned         140,302         \$52,703,249         36,535         48,4	Salem	23,243	18,337,732	6,581	3,854	74,898,196	10,435	5,650	4,551	234
Virginia Beach         375,207         292,956,506         93,141         80,976         1,488,100,553         174,117         95,748         65,119         13,2           Waynesboro         19,285         15,229,284         6,169         2,437         86,301,123         8,606         4,843         3,527         2           Williamsburg         11,670         8,546,582         3,362         2,475         50,570,819         5,837         3,364         2,113         3           Winchester         24,710         19,001,727         8,086         3,690         80,839,542         11,776         7,330         4,021         4           Total Cities         2,062,728         \$1,603,945,342         599,775         383,710         \$8,303,400,723         983,485         600,955         323,824         58,7           Total Counties         4,880,743         \$3,825,241,454         1,171,464         993,943         \$22,712,888,999         2,165,407         1,113,935         971,845         79,6           Unassigned         140,302         \$52,703,249         36,535         48,468         \$374,950,940         85,003         39,490         29,815         15,6	Staunton	20,061	15,838,478	6,548	2,816	116,613,035	9,364	5,421	3,691	252
Waynesboro         19,285         15,229,284         6,169         2,437         86,301,123         8,606         4,843         3,527         2           Williamsburg         11,670         8,546,582         3,362         2,475         50,570,819         5,837         3,364         2,113         3           Winchester         24,710         19,001,727         8,086         3,690         80,839,542         11,776         7,330         4,021         4           Total Cities         2,062,728         \$1,603,945,342         599,775         383,710         \$8,303,400,723         983,485         600,955         323,824         58,7           Total Counties         4,880,743         \$3,825,241,454         1,171,464         993,943         \$22,712,888,999         2,165,407         1,113,935         971,845         79,6           Unassigned         140,302         \$52,703,249         36,535         48,468         \$374,950,940         85,003         39,490         29,815         15,6	Suffolk	67,803	53,220,238	16,276	13,228	759,779,604	29,504	15,143	12,149	2,212
Williamsburg       11,670       8,546,582       3,362       2,475       50,570,819       5,837       3,364       2,113       3         Winchester       24,710       19,001,727       8,086       3,690       80,839,542       11,776       7,330       4,021       4         Total Cities       2,062,728       \$1,603,945,342       599,775       383,710       \$8,303,400,723       983,485       600,955       323,824       58,7         Total Counties       4,880,743       \$3,825,241,454       1,171,464       993,943       \$22,712,888,999       2,165,407       1,113,935       971,845       79,6         Unassigned       140,302       \$52,703,249       36,535       48,468       \$374,950,940       85,003       39,490       29,815       15,6	Virginia Beach	375,207	292,956,506	93,141	80,976	1,488,100,553	174,117	95,748	65,119	13,250
Winchester         24,710         19,001,727         8,086         3,690         80,839,542         11,776         7,330         4,021         4           Total Cities         2,062,728         \$1,603,945,342         599,775         383,710         \$8,303,400,723         983,485         600,955         323,824         58,7           Total Counties         4,880,743         \$3,825,241,454         1,171,464         993,943         \$22,712,888,999         2,165,407         1,113,935         971,845         79,6           Unassigned         140,302         \$52,703,249         36,535         48,468         \$374,950,940         85,003         39,490         29,815         15,6	Waynesboro	19,285	15,229,284	6,169	2,437	86,301,123	8,606	4,843	3,527	236
Total Cities         2,062,728         \$1,603,945,342         599,775         383,710         \$8,303,400,723         983,485         600,955         323,824         58,7           Total Counties         4,880,743         \$3,825,241,454         1,171,464         993,943         \$22,712,888,999         2,165,407         1,113,935         971,845         79,6           Unassigned         140,302         \$52,703,249         36,535         48,468         \$374,950,940         85,003         39,490         29,815         15,6	Williamsburg	11,670	8,546,582	3,362	2,475	50,570,819	5,837	3,364	2,113	360
Total Counties         4,880,743         \$3,825,241,454         1,171,464         993,943         \$22,712,888,999         2,165,407         1,113,935         971,845         79,6           Unassigned         140,302         \$52,703,249         36,535         48,468         \$374,950,940         85,003         39,490         29,815         15,6	Winchester	24,710	19,001,727	8,086	3,690	80,839,542	11,776	7,330	4,021	425
Unassigned 140,302 \$52,703,249 36,535 48,468 \$374,950,940 85,003 39,490 29,815 15,6	Total Cities	2,062,728	\$1,603,945,342	599,775	383,710	\$8,303,400,723	983,485	600,955	323,824	58,706
	Total Counties	4,880,743	\$3,825,241,454	1,171,464	993,943	\$22,712,888,999	2,165,407	1,113,935	971,845	79,627
7.002.772 \$6.401.000.045 1.007.774 1.406.101 \$21.201.040.660 2.022.005 1.754.200 1.205.404 1.54.0	Unassigned	140,302	\$52,703,249	36,535	48,468	\$374,950,940	85,003	39,490	29,815	15,698
Aggregate 7,083,773 \$5,481,890,045 1,807,774 1,426,121 \$31,391,240,662 3,233,895 1,754,380 1,325,484 154,0	Aggregate	7,083,773	\$5,481,890,045	1,807,774	1,426,121	\$31,391,240,662	3,233,895	1,754,380	1,325,484	154,031

Table 1.8

# Total Taxable Income, Amount Taxed at Each Rate, and Total Income Tax Liability by Locality

County	Total Net Taxable Income	Amount Taxed at 2% Rate	Amount Taxed at 3% Rate	Amount Taxed at 5% Rate	Amount Taxed at 5.75% Rate	Total Income Tax Liability
Accomack	\$315,799,075	\$32,781,383	\$19,919,679	\$89,456,767	\$173,641,246	\$15,153,483
Albemarle	1,855,663,091	86,480,784	54,976,166	287,544,799	1,426,661,342	97,583,080
Alleghany	201,146,966	16,588,662	10,379,592	52,003,422	122,175,290	9,859,216
Amelia	143,966,343	12,567,540	7,908,867	39,312,481	84,177,455	6,996,411
Amherst	324,681,566	30,522,765	19,107,089	94,273,875	180,777,837	15,548,697
Appomattox	146,066,695	13,448,284	8,437,267	41,453,555	82,727,589	7,001,123
Arlington	6,221,633,814	292,968,104	188,501,065	1,000,849,668	4,739,314,977	330,012,175
Augusta	898,656,496	72,006,106	45,516,173	233,946,928	547,187,289	43,901,574
Bath	63,589,967	5,787,657	3,602,124	17,742,113	36,458,073	3,076,060
Bedford	927,689,830	65,490,266	41,352,486	211,936,966	608,910,112	46,266,185
Bland	96,395,269	5,871,814	3,652,083	17,903,191	68,968,181	4,935,256
Botetourt	482,955,831	31,748,890	20,171,970	105,251,474	325,783,497	24,235,942
Brunswick	148,718,273	15,012,997	9,271,891	42,767,468	81,665,917	7,161,350
Buchanan	190,600,817	18,159,198	11,088,885	51,705,624	109,647,110	9,238,746
Buckingham	123,163,991	12,819,410	8,083,188	39,326,882	62,934,511	5,830,411
Campbell	579,658,866	51,055,500	32,096,750	159,808,897	336,697,719	28,077,603
Caroline	298,089,176	25,383,741	15,935,468	80,381,561	176,388,406	14,590,257
Carroll	251,213,284	26,474,981	16,391,805	78,602,841	129,743,657	11,726,357
Charles City	96,603,769	7,937,189	5,020,572	25,058,781	58,587,227	4,758,963
Charlotte	103,272,954	11,244,045	6,904,336	32,225,445	52,899,128	4,853,151
Chesterfield	5,142,022,769	306,792,426	194,994,220	1,026,142,743	3,614,093,380	262,773,559
Clarke	255,729,622	14,295,805	9,091,020	47,624,928	184,717,869	13,193,570
Craig	55,290,182	5,060,590	3,207,065	16,118,636	30,903,891	2,644,869
Culpeper	593,801,434	40,091,193	25,291,768	129,311,944	399,106,529	29,977,223
Cumberland	83,051,557	8,405,588	5,247,998	25,092,464	44,305,507	3,952,162
Dickenson	115,591,164	12,077,560	7,419,779	35,843,709	60,250,116	5,456,996
Dinwiddie	299,716,587	25,774,331	16,233,080	81,223,913	176,485,263	14,631,336
Essex	116,551,340	10,576,241	6,577,279	31,923,509	67,474,311	5,681,146
Fairfax	31,195,519,978	1,230,611,404	786,008,348	4,177,953,353	25,000,946,873	1,665,745,955
Fauquier	1,521,229,420	67,460,585	42,975,028	228,613,445	1,182,180,362	80,178,943
Floyd	144,844,186	13,546,197	8,477,451	42,092,155	80,728,383	6,913,322
Fluvanna	317,541,011	23,517,016	14,973,692	77,903,946	201,146,357	15,730,300
Franklin	591,485,335	49,732,615	31,078,795	153,470,169	357,203,756	28,882,811
Frederick	1,100,692,121	73,761,119	46,753,129	243,457,795	736,720,078	55,439,789
Giles	173,091,405	16,390,087	10,262,106	51,173,685	95,265,527	8,248,983
Gloucester	464,846,907	36,743,516	23,017,313	114,406,577	290,679,501	22,933,917
Goochland	554,228,974	19,858,264	12,661,982	66,917,362	454,791,366	29,672,479
Grayson	142,414,178	15,105,938	9,319,928	43,775,284	74,213,028	6,678,657
Greene	211,429,516	17,067,086	10,849,013	55,887,716	127,625,701	10,329,557
Greensville	109,201,556	12,920,220	7,888,459	36,509,403	51,883,474	5,139,321
Halifax	319,373,357	32,722,935	20,088,653	94,765,396	171,796,373	15,206,927
Hanover	1,828,674,938	101,452,264	64,635,660	345,069,999	1,317,517,015	93,683,783
Henrico	5,277,417,624	312,920,596	198,515,115	1,030,300,144	3,735,681,769	271,640,785
Henry	536,807,624	56,733,118	34,886,406	160,999,006	284,189,094	25,393,817
Highland	26,095,308	2,339,022	1,445,627	6,808,642	15,502,017	1,267,778

Total Taxable Income, Amount Taxed at Each Rate, and Total Income Tax Liability by Locality

Name		Total Net	Amount Taxed	Amount Taxed	Amount Taxed	Amount Taxed	Total Income
James Ciry         Lings and Queen         75,895,995         65,022,944         33,872,219         18,3756,074         783,212,164         54,957,254           King and Queen         75,995,995         6,706,408         4,186,207         20,922,074         43,868,209         36,735,146           King William         207,715,594         15,082,081         9,574,835         49,751,785         133,366,933         10,317,346           Loudoun         64,077,822,909         270,188,640         174,216,314         90,574,835         49,751,755         46,633,027         79,1896           Loudoun         64,077,822,909         270,188,640         174,216,314         950,551,046         50,22,181         77,91,896           Louisa         359,857,062         28,741,255         18,104,095         92,409,528         220,002,124         17,055,669           Louisa         359,857,062         28,741,255         18,104,095         92,409,528         220,002,124         7,755,661           Matison         171,122,971         12,758,731         8,047,555         40,628,809         109,787,876         8,533,891           Macklews         129,135,16         8,894,93         5,361,171         26,666,634         8,577,104         6,538,028         8,053,891           Meckl	County	Taxable Income					
King and Queen         75,499,592         6,706,408         4,186,207         20,922,074         43,684,903         3,672,172           King William         207,715,594         15,082,081         9,574,835         49,751,755         133,306,893         10,317,341           Lancaster         177,479,857         11,979,330         7,376,854         49,751,756         133,306,893         10,317,341           Loudoun         6,407,822,909         270,188,640         174,216,314         950,551,046         5,012,806,909         38,983,334           Louisa         359,857,602         28,741,255         18,104,608         92,409,528         220,002,124         17,705,669           Louenburg         113,942,463         10,360,807         6,360,122         29,598,919         67,622,615         5,556,124           Mathews         129,185,116         8,898,9493         5,361,715         26,656,804         88,577,104         6,539,595           Mcklenburg         298,355,975         29,737,805         18,207,604         33,275,688         111,052,998         8,033,834           Midlesex         157,812,220         9,977,422         6,215,377         30,546,423         111,052,998         8,033,844           New Ken         254,421,313         15,103,901         9,471,	Isle of Wight	\$493,085,916	\$34,049,108	\$21,432,973	\$109,517,980	\$328,085,855	\$24,790,402
King George         317,799,211         29,170,723         12,761,841         66,538,028         218,328,619         16,153,466           King William         207,715,594         15,082,081         9,574,835         49,571,785         13,332,776         9,047,175           Lee         165,580,602         17,823,852         10,682,567         30,213,162         86,632,021         7,791,896           Louidon         6407,822,909         270,188,640         174,216,314         950,551,046         50,12,865,009         338,983,334           Louidan         339,857,602         28,741,255         18,104,695         92,409,528         220,602,124         17,705,669           Madiaon         171,222,971         12,758,731         8,047,555         40,628,809         109,787,876         8,503,891           Mccklenburg         298,355,975         29,737,805         18,207,604         33,275,408         167,135,608         14,346,454           Morliam         144,342,135         15,03,901         9,471,075         47,266,864         43,978,814         167,135,608         14,346,454           Morliamperr         399,413,002         74,750,686         45,978,811         32,201,894         80,764,929         20,212,202         9,788,038           New Keni         281,08	James City	1,059,663,401	56,822,944	35,872,219	183,756,074	783,212,164	54,957,254
King William         207,715,594         15,082,081         9,574,835         49,751,785         133,306,893         0,317,341           Lancaster         177,479,857         11,070,330         7,376,854         34,770,897         123,352,776         9,047,175           Loudou         6,607,822,909         270,188,640         174,216,314         950,551,046         5,012,866,902         338,983,334           Louisa         359,857,602         28,741,255         18,104,695         92,496,588         820,602,124         177,676,669           Lunenburg         113,942,463         10,360,807         6,360,122         29,598,919         67,622,615         5,556,121           Mathews         129,185,116         8,589,493         5,361,715         26,668,804         88,577,104         6,539,595           Mckleinburg         298,355,975         29,737,805         18,207,634         83,757,488         81,575,008         8,053,834           Moldseax         157,812,220         9,977,422         6,215,377         30,546,423         111,052,998         8,053,834           Moltgomery         939,413,002         74,750,686         46,397,891         227,051,85         591,213,20         46,516,25           New Kent         254,082,237         16,816,000         10,70,33	King and Queen	75,499,592	6,706,408	4,186,207	20,922,074	43,684,903	3,672,172
King William         207,715,594         15,082,081         9,574,835         49,751,785         133,306,893         0,313,341           Lancaster         174,789,857         11,979,330         7,376,854         34,770,897         123,352,776         9,071,775           Lee         165,580,602         17,852,852         10,882,567         50,213,162         86,632,021         7,791,896           Louisa         359,857,002         22,741,255         18,104,095         92,499,528         22,000,2124         17,705,609           Lunenburg         113,942,463         10,360,807         6,360,122         29,598,199         67,622,615         5,556,121           Mathews         129,185,116         8,589,493         5,361,715         26,656,804         88,577,104         6,539,891           Mckellenburg         298,355,975         29,737,805         18,207,634         83,275,488         161,525,508         80,533,834           Middleex         157,812,220         9,977,422         6,215,377         30,546,423         111,052,998         8,053,834           New Kent         254,082,237         16,816,600         10,70,336         56,713,428         169,844,873         12,725,968           Northumberland         154,967,844         11,907,771         7,366,125	King George	317,799,211	20,170,723	12,761,841	66,538,028	218,328,619	16,153,466
Lancaster		207,715,594					10,317,341
Lee         165,80,602         17,82,852         10,882,567         50,213,162         86,632,021         7,791,896           Loudisa         359,857,602         28,741,255         18,104,695         92,409,528         220,602,124         17,705,669           Lunenburg         113,942,463         10,360,807         6,360,122         29,598,919         67,622,615         5,556,121           Mathews         129,185,116         8,589,493         5,361,715         26,656,804         88,577,104         6,539,955           Mcklehutg         299,385,975         29,737,805         18,207,634         83,275,468         88,577,104         6,539,955           Midlesx         157,812,220         99,974,22         6,215,377         30,540,423         111,052,998         8,033,834           Ncison         184,542,135         15,103,901         9,471,075         47,245,132         112,722,027         9,078,039           New Kent         254,082,237         16,816,600         10,707,336         56,713,428         169,844,873         12,725,986           Northumberland         154,967,844         11,907,701         7,267,916         32,220,894         80,006,497         7,079,916         32,220,894         80,006,497         7,079,939         66,394,090						123,352,776	
Louisa         359,857,602         28,741,255         18,104,695         92,409,528         220,602,124         17,705,669           Lunenburg         113,942,463         10,360,807         6.360,122         29,598,919         67,622,615         5,586,121           Madison         171,222,971         12,758,731         8,047,555         40,628,809         109,787,876         8,503,995           Mathews         129,185,116         8,589,493         5,361,715         20,656,804         88,577,104         6,539,955           Mcklehung         293,355,975         29,737,805         18,207,604         28,275,468         38,577,104         6,539,959           Midlesex         157,812,220         9,997,422         6,215,377         30,546,423         111,052,998         8,033,834           Montgomery         939,413,002         74,750,666         46,397,891         227,511,185         291,312,404         64,516,242           Nelson         184,542,135         15,103,901         9,471,075         47,245,132         11,272,202         9,078,039           Northampton         132,275,833         12,097,776         7,267,916         32,200,894         80,706,497         0,509,166           Northampton         132,275,834         11,907,701         7,386,125	Lee						
Louisa         359,857,602         28,741,255         18,104,695         92,409,528         220,021,24         17,705,609           Lumenburg         113,942,463         10,360,807         6,360,122         29,989,919         67,622,615         5,556,121           Madison         171,222,971         12,758,731         8,047,555         40,628,809         109,787,876         8,503,995           Mathews         129,185,116         8,589,493         5,361,715         26,656,804         88,577,104         6,539,955           Midlesex         157,812,220         9,997,422         6,215,377         30,546,423         111,052,998         8,053,834           Montgomery         939,413,002         74,750,666         46,397,891         227,051,185         591,213,240         46,516,245           New Kent         154,542,135         15,103,901         19,471,073         47,245,132         111,272,027         9,078,039           Northampton         132,275,083         12,079,776         7,267,916         32,220,894         80,706,497         6,509,166           Northumberland         154,967,844         11,907,701         7,386,125         351,71,617         100,502,401         7,738,756           Veryage         244,168,961         24,220,730         15,119,947	Loudoun	6,407,822,909	270,188,640	174,216,314	950,551,046	5,012,866,909	338,983,354
Lunenburg         113,942,463         10,360,807         6,360,122         29,598,919         67,622,615         5,556,121           Madison         171,222,971         12,758,731         8,047,555         40,628,809         109,787,876         8,503,891           Mathews         129,185,116         8,589,493         5,361,715         26,655,604         88,577,104         6,539,595           Mecklenburg         298,355,975         29,737,805         18,207,634         83,275,468         167,135,068         14,346,454           Middlesex         15,781,220         9,997,422         62,15,377         30,546,423         111,052,998         8,053,843           Nenon         184,542,135         15,103,901         9,471,075         47,245,132         591,213,240         46,516,245           Net Kent         254,082,237         16,816,600         10,707,336         56,713,428         169,844,873         12,725,986           Northampton         132,275,083         12,079,776         7,267,916         32,220,994         80,064,97         6,509,166           Notroway         133,301,589         13,507,814         8,413,142         39,386,637         71,993,996         6,359,409           Orange         409,534,972         30,546,433         19,256,040         <	Louisa						
Mathews         171,222,971         12,758,731         8,047,555         40,628,809         109,787,876         8,503,891           Mathews         129,185,116         8,589,493         5,361,715         26,656,804         88,577,104         6,539,595           Mecklenburg         298,355,975         29,737,805         18,207,634         83,275,468         167,135,068         14,346,454           Midlesex         157,812,220         9,997,422         6,215,377         30,546,423         111,052,998         88,053,834           Nelson         184,542,135         15,103,901         9,471,075         47,245,132         112,722,027         9,078,039           New Kent         254,082,237         16,816,600         10,707,336         56,713,428         160,844,873         12,725,986           Northampton         132,275,083         12,097,776         7,267,916         32,220,994         80,706,497         6,509,166           Northampton         132,275,884         11,907,701         7,386,125         35,171,617         100,502,401         7,738,765           Northampton         132,275,894         13,507,814         8,413,142         39,386,637         100,719,939,966         6,359,409           Graup         244,168,961         24,220,730         15,119,947 <td>Lunenburg</td> <td></td> <td>10,360,807</td> <td></td> <td></td> <td></td> <td></td>	Lunenburg		10,360,807				
Mathews         129,185,116         8,589,403         5,361,715         26,668,604         88,577,104         6,539,595           Mccklenburg         298,355,975         29,737,805         18,207,634         83,275,468         167,135,068         14,346,548           Montgomery         939,413,002         74,750,666         46,397,891         227,051,185         591,213,240         46,516,243           Nelson         184,542,135         15,103,901         9,471,075         47,245,132         111,272,207         9,078,203           New Kent         254,082,237         16,816,600         10,707,336         56,713,428         109,844,873         12,725,986           Northampton         132,275,083         12,079,776         7,267,916         32,220,894         80,604,697         6,509,166           Nortwamberland         154,967,844         11,907,701         7,368,125         35,171,617         100,502,401         7,738,916           Orarge         409,334,972         30,546,433         19,256,040         88,431,142         39,386,637         71,993,996         6,359,409           Patrick         156,423,453         16,480,694         10,190,307         48,401,321         81,351,401         7,342,347           Pitisylvania         65,423,453         16,480,6							
Mecklenburg         298,355,975         29,737,805         18,207,634         83,275,468         167,135,068         14,346,154           Middlesex         157,812,220         9,997,422         6,215,377         30,546,423         111,052,998         8,053,834           Montgomery         939,413,002         74,750,686         46,397,891         227,051,152         591,213,240         46,516,245           New Kent         184,542,135         15,103,901         9,471,075         47,245,132         112,722,027         9,078,039           New Kent         254,082,237         16,816,600         10,070,336         56,713,484         16,967,448         17,907,701         7,366,125         35,171,617         100,502,401         6,599,166           Northampton         133,301,589         13,507,814         8,413,142         39,386,637         71,993,996         6,359,400           Orange         409,534,972         30,546,433         19,256,040         98,624,989         261,107,510         20,412,792           Page         244,168,961         24,227,30         15,19,947         73,765,503         13,163,225         116,866           Patrick         156,423,453         16,480,694         10,190,307         48,461,302         81,161,401         7,322,309	Mathews						6,539,595
Middlesex         157,812,220         9,997,422         6,215,377         30,546,423         111,052,998         8,053,834           Monigomery         939,413,002         74,750,686         46,397,891         227,051,185         51,213,240         46,516,245           Nelson         184,542,135         15,103,901         9,471,075         47,245,132         112,722,027         9,078,039           New Kent         254,082,237         16,816,600         10,707,336         56,713,428         16,984,4873         12,725,986           Northampton         132,275,083         12,079,776         7,267,916         32,220,884         80,706,497         65,09,166           Northwill         154,967,844         11,907,701         7,386,125         35,171,617         100,502,401         7,738,765           Notroway         133,301,559         13,507,814         8,413,142         39,386,637         71,993,996         6,359,409           Page         244,168,961         24,220,730         15,119,947         73,765,059         131,063,225         11,618,686           Patrick         156,423,453         16,480,694         10,190,377         48,401,321         81,351,401         7,324,347           Pittsylvania         649,761,852         62,401,511         38,795,824							
Montgomery         939,413,002         74,750,686         46,397,891         227,051,185         591,213,240         46,516,245           Nelson         184,542,135         15,103,901         9,471,075         47,245,132         112,722,027         9,078,039           New Kent         254,082,237         16,816,600         10,707,336         56,713,428         169,844,873         12,725,986           North ampton         132,275,083         12,079,776         7,267,916         32,220,894         80,706,497         6,509,166           North mapton         132,275,883         13,507,814         8,413,142         39,386,637         71,993,996         6,559,406           Orange         409,534,972         30,546,433         19,256,040         98,624,989         261,107,510         20,412,792           Page         244,168,961         24,220,730         15,119,947         73,766,505         131,063,225         11,618,686           Patrick         156,423,453         16,480,694         10,190,037         48,401,321         81,351,401         7,342,347           Pittsylvania         649,761,852         62,401,511         38,795,824         187,585,087         360,979,433         31,171,159           Powhatan         411,776,314         24,147,034         15,640,	=						
Netson         184,542,135         15,103,901         9,471,075         47,245,132         112,722,027         9,078,039           New Kent         254,082,237         16,816,600         10,707,336         56,713,428         169,844,873         12,725,986           Northampton         132,275,083         12,079,776         7,267,916         32,229,894         80,706,497         6,509,166           Northumberland         154,967,844         11,907,701         7,386,125         35,171,617         100,502,401         7,738,765           Nottoway         133,301,859         13,507,814         84,13,142         39,386,637         71,993,996         6,535,409           Orange         244,168,961         24,220,730         15,119,947         73,765,059         131,063,225         11,618,686           Patrick         156,423,453         16,480,694         10,190,037         48,401,321         81,314,01         7,342,347           Pitrick Edward         151,7927,674         15,118,1144         9,264,166         42,876,464         84,668,900         7,312,309           Prince George         408,321,774         29,007,192         18,209,260         92,637,554         268,467,768         20,442,76           Prince William         6,148,129,078         370,667,899							
New Kent         254,082,237         16,816,600         10,707,336         56,713,428         169,844,873         12,25,986           Northampton         132,275,083         12,079,776         7,267,916         32,220,894         80,706,497         6,509,166           Nottoway         133,301,589         113,007,814         8,413,142         39,386,637         71,993,996         6,539,409           Orange         409,534,972         30,546,433         19,256,040         98,624,989         261,107,510         20,412,792           Page         244,168,961         24,220,730         15,119,947         73,765,059         131,063,225         11,161,8686           Patrick         156,423,453         16,480,694         10,190,037         448,401,321         31,351,401         7,342,347           Pititsylvania         649,761,852         62,401,511         38,795,824         187,585,087         360,979,430         31,071,159           Pititsylvania         649,761,852         62,401,511         38,261,503         288,417,162         20,922,005           Prince George         408,321,774         29,007,172         18,209,260         92,637,554         268,647,768         20,442,476           Prince Edward         151,927,674         25,107,792         13,209,260							
Northampton         132,275,083         12,079,776         7,267,916         32,220,894         80,706,497         6,509,166           Northumberland         154,967,844         11,907,701         7,386,125         35,171,617         100,502,401         7,738,765           Nottoway         133,301,589         13,507,814         8,413,142         39,386,637         71,993,996         6,559,409           Orange         409,534,972         30,546,433         19,256,040         98,624,989         261,107,510         20,412,792           Page         244,168,961         24,220,730         15,119,947         73,765,059         131,063,225         11,618,686           Patrick         156,423,453         16,480,694         10,190,037         48,401,321         81,351,401         7,324,347           Pittsylvania         649,761,852         62,401,511         38,795,824         187,585,087         360,979,430         31,071,159           Pow hatan         411,776,314         24,447,034         15,640,615         83,261,503         288,417,162         20,922,005           Prince George         408,321,774         29,007,192         18,209,260         92,637,554         268,467,768         20,442,476           Prince William         6,132,078         370,667,889         <							
Northumberland         154,967,844         11,907,701         7,386,125         35,171,617         100,502,401         7,738,765           Nottoway         133,301,589         13,507,814         8,413,142         39,386,637         71,993,996         6,559,409           Orange         409,534,972         30,546,433         19,256,040         98,624,989         261,107,510         20,412,792           Page         244,168,961         24,220,730         15,119,947         73,765,059         131,063,225         11,618,686           Patrick         156,423,453         16,480,694         10,19,037         48,401,321         81,351,401         7,342,347           Pititsylvania         649,761,852         62,401,511         38,795,824         187,585,087         360,979,430         31,011,159           Powhatam         411,776,314         24,457,034         15,640,615         83,261,503         288,417,162         20,922,005           Prince Edward         15,197,674         15,118,144         9,264,166         42,876,644         84,668,900         7,312,309           Prince George         408,321,774         29,007,192         18,209,260         92,637,554         268,467,768         20,424,476           Prince William         313,622,344         8,252,614         <		·					
Nottoway         133,301,589         13,507,814         8,413,142         39,386,637         71,993,996         6,359,409           Orange         409,534,972         30,546,433         19,256,040         98,624,989         261,107,510         20,412,792           Page         244,168,961         24,20,730         15,119,947         73,765,059         131,063,225         11,618,686           Patrick         156,423,453         16,480,694         10,190,037         48,401,321         81,351,401         7,342,347           Pittsylvania         649,761,852         62,401,511         38,795,824         187,585,087         360,979,430         31,071,159           Powhatan         411,776,314         24,467,034         15,640,615         83,261,503         228,417,162         20,922,005           Prince Edward         151,927,674         15,118,144         9,264,166         42,876,464         84,668,900         7,312,309           Prince George         408,321,774         29,007,192         18,209,260         92,637,554         268,467,768         20,442,476           Prince William         6,148,129,078         370,667,889         235,977,089         1,236,579,355         4,304,904,745         314,662,234           Pulaski         372,096,114         34,262,949	-						
Orange         409,534,972         30,546,433         19,256,040         98,624,989         261,107,510         20,412,792           Page         244,168,961         24,220,730         15,119,947         73,765,059         131,063,225         11,618,686           Patrick         156,423,453         16,480,694         10,190,037         48,401,321         81,351,401         7,342,347           Pittsylvania         649,761,852         62,401,511         38,795,824         187,585,087         360,979,430         31,071,159           Powhatan         411,776,314         24,457,034         15,640,615         83,261,503         288,417,162         20,922,005           Prince George         408,321,774         29,007,192         18,209,260         92,637,554         268,467,68         20,442,476           Prince William         6,148,129,078         370,667,889         235,977,089         1,236,579,355         4,304,904,745         314,962,234           Pulaski         372,096,114         34,262,949         21,455,695         105,705,627         210,671,843         17,876,767           Rappahannock         133,622,342         8,252,614         5,192,986         26,503,152         93,673,590         6,834,295           Richmord         12,216,613         10,554,674							
Page         244,168,961         24,220,730         15,119,947         73,765,059         131,063,225         11,618,686           Patrick         156,423,453         16,480,694         10,190,037         48,401,321         81,351,401         7,342,347           Pititsylvania         649,761,852         62,401,511         38,795,824         187,885,087         300,979,403         31,071,159           Powhatan         411,776,314         24,457,034         15,640,615         83,261,503         288,417,162         20,922,005           Prince George         408,321,774         29,007,192         18,209,260         62,37,554         268,467,68         20,422,476           Prince William         6,148,129,078         370,667,889         235,977,089         1,236,579,355         4,304,904,745         314,962,234           Pulaski         372,096,114         34,262,949         21,455,695         105,705,627         210,671,843         17,876,767           Rappahannock         133,622,342         8,252,614         5,192,986         26,503,152         93,673,590         6,834,295           Richmond         121,216,613         10,554,674         6,293,884         29,169,578         75,198,477         86,014,912           Rockbridge         248,644,444         20,865,762 <td></td> <td></td> <td></td> <td></td> <td></td> <td></td> <td></td>							
Patrick         156,423,453         16,480,694         10,190,037         48,401,321         81,351,401         7,342,347           Pittsylvania         649,761,852         62,401,511         38,795,824         187,585,087         360,979,430         31,071,159           Powhatan         411,776,314         24,457,034         15,640,615         83,261,503         288,417,162         20,922,005           Prince Edward         151,927,674         15,118,144         9,264,166         42,876,464         84,668,900         7,312,309           Prince George         408,321,774         29,007,192         18,209,260         92,637,554         268,467,768         20,442,476           Prince William         61,48,129,078         370,667,889         235,977,089         1,236,579,355         4,304,904,745         314,962,234           Pulaski         372,096,114         34,262,949         21,455,695         105,705,627         210,671,843         17,876,767           Rappahannock         133,622,342         8,252,614         5,192,986         26,503,152         93,673,590         6,834,295           Richmod         121,216,613         10,554,674         6,293,884         29,169,578         75,198,477         \$6,014,913           Rockinigham         935,462,129         74,903,	=	· ·					
Pittsylvania         649,761,852         62,401,511         38,795,824         187,585,087         360,979,430         31,071,159           Powhatan         411,776,314         24,457,034         15,640,615         83,261,503         288,417,162         20,922,005           Prince Edward         151,927,674         15,118,144         9,264,166         42,876,464         84,668,900         7,312,309           Prince George         408,321,774         29,007,192         18,209,260         92,637,554         268,467,768         20,442,476           Prince William         6,148,129,078         370,667,889         235,977,089         1,236,579,355         4,304,904,745         314,962,234           Pulaski         372,096,114         34,262,949         21,455,695         105,705,627         210,671,843         17,876,767           Rappahannock         133,622,342         8,252,614         5,192,986         26,503,152         93,673,590         6,834,295           Richmond         121,216,613         10,554,674         6,293,884         29,169,578         75,198,477         \$6,014,912           Rockbridge         248,644,444         20,865,762         13,104,765         64,918,052         149,755,865         12,135,612           Rockingham         935,462,129         74,	=						
Pow hatan         411,776,314         24,457,034         15,640,615         83,261,503         288,417,162         20,922,005           Prince Edward         151,927,674         15,118,144         9,264,166         42,876,464         84,668,900         7,312,309           Prince George         408,321,774         29,007,192         18,209,260         92,637,554         268,467,768         20,442,476           Prince William         6,148,129,078         370,667,889         235,977,089         1,236,579,355         4,304,904,745         314,962,234           Pulaski         372,096,114         34,262,949         21,455,695         105,705,627         210,671,843         17,876,767           Rappahannock         133,622,342         8,252,614         5,192,986         26,503,152         93,673,590         6,834,295           Richmond         121,216,613         10,554,674         6,293,884         29,169,578         75,198,477         \$6,014,912           Roanoke         1,567,487,387         96,631,045         61,064,163         316,495,442         1,093,296,737         79,672,781           Rockingham         935,462,129         74,903,251         47,352,516         240,629,433         572,576,929         45,827,648           Russell         233,877,064         23,60							
Prince Edward         151,927,674         15,118,144         9,264,166         42,876,464         84,668,900         7,312,309           Prince George         408,321,774         29,007,192         18,209,260         92,637,554         268,467,768         20,442,476           Prince William         6,148,129,078         370,667,889         235,977,089         1,236,579,355         4,304,904,745         314,962,234           Pulaski         372,096,114         34,262,949         21,455,695         105,705,627         210,671,843         17,876,767           Rappahannock         133,622,342         8,252,614         5,192,986         26,503,152         93,673,590         6,834,295           Richmond         121,216,613         10,554,674         6,293,884         29,169,578         75,198,477         \$6,014,912           Roanoke         1,567,487,387         96,631,045         61,064,163         316,495,442         1,093,296,737         79,672,781           Rockingham         935,462,129         74,903,251         47,352,516         240,629,433         572,576,929         45,827,648           Russell         233,877,064         23,605,134         14,629,210         70,003,607         125,639,113         11,085,567           Sott         199,911,574         20,087,875							
Prince George         408,321,774         29,007,192         18,209,260         92,637,554         268,467,768         20,442,476           Prince William         6,148,129,078         370,667,889         235,977,089         1,236,579,355         4,304,904,745         314,962,234           Pulaski         372,096,114         34,262,949         21,455,695         105,705,627         210,671,843         17,876,767           Rappahannock         133,622,342         8,252,614         5,192,986         26,503,152         93,673,590         6,834,295           Richmond         121,216,613         10,554,674         6,293,884         29,169,578         75,198,477         \$6,014,912           Rocanoke         1,567,487,387         96,631,045         61,064,163         316,495,442         1,093,296,737         79,672,781           Rockbridge         248,644,444         20,865,762         13,104,765         64,918,052         149,755,865         12,135,612           Russell         233,877,064         23,605,134         14,629,210         70,003,607         125,639,113         11,085,567           Scott         199,911,574         20,087,875         12,367,051         59,700,521         107,756,127         9,505,560           Shenandoah         472,395,574         40,362,288							
Prince William         6,148,129,078         370,667,889         235,977,089         1,236,579,355         4,304,904,745         314,962,234           Pulaski         372,096,114         34,262,949         21,455,695         105,705,627         210,671,843         17,876,767           Rappahannock         133,622,342         8,252,614         5,192,986         26,503,152         93,673,590         6,834,295           Richmond         121,216,613         10,554,674         6,293,884         29,169,578         75,198,477         \$6,014,912           Roanoke         1,567,487,387         96,631,045         61,064,163         316,495,442         1,093,296,737         79,672,781           Rockbridge         248,644,444         20,865,762         13,104,765         64,918,052         149,755,865         12,135,612           Rockbridge         233,877,064         23,605,134         14,629,210         70,003,607         125,639,113         11,085,567           Scott         199,911,574         20,087,875         12,367,651         59,700,521         107,756,127         9,505,560           Shenandoah         472,395,574         40,362,288         25,358,766         128,255,611         278,418,899         22,986,619           Smyth         289,736,472         30,037,845							
Pulaski         372,096,114         34,262,949         21,455,695         105,705,627         210,671,843         17,876,767           Rappahannock         133,622,342         8,252,614         5,192,986         26,503,152         93,673,590         6,834,295           Richmond         121,216,613         10,554,674         6,293,884         29,169,578         75,198,477         \$6,014,912           Roanoke         1,567,487,387         96,631,045         61,064,163         316,495,442         1,093,296,737         79,672,781           Rockbridge         248,644,444         20,865,762         13,104,765         64,918,052         149,755,865         12,135,612           Rockingham         935,462,129         74,903,251         47,352,516         240,629,433         572,576,929         45,827,648           Russell         233,877,064         23,605,134         14,629,210         70,003,607         125,639,113         11,085,567           Scott         199,911,574         20,087,875         12,367,051         59,700,521         107,756,127         9,505,560           Smyth         289,736,472         30,037,845         18,541,893         89,122,171         152,034,563         13,652,383           Southampton         195,979,107         16,984,539         10,	<del>-</del>						
Rappahannock         133,622,342         8,252,614         5,192,986         26,503,152         93,673,590         6,834,295           Richmond         121,216,613         10,554,674         6,293,884         29,169,578         75,198,477         \$6,014,912           Roanoke         1,567,487,387         96,631,045         61,064,163         316,495,442         1,093,296,737         79,672,781           Rockbridge         248,644,444         20,865,762         13,104,765         64,918,052         149,755,865         12,135,612           Rockingham         935,462,129         74,903,251         47,352,516         240,629,433         572,576,929         45,827,648           Russell         233,877,064         23,605,134         14,629,210         70,003,607         125,639,113         11,085,567           Scott         199,911,574         20,087,875         12,367,051         59,700,521         107,756,127         9,505,560           Smyth         289,736,472         30,037,845         18,541,893         89,122,171         152,034,563         13,652,383           Southampton         195,979,107         16,984,539         10,556,699         51,774,098         116,663,771         9,565,273           Spotsylvania         1,806,402,973         113,820,813         <							
Richmond         121,216,613         10,554,674         6,293,884         29,169,578         75,198,477         \$6,014,912           Roanoke         1,567,487,387         96,631,045         61,064,163         316,495,442         1,093,296,737         79,672,781           Rockbridge         248,644,444         20,865,762         13,104,765         64,918,052         149,755,865         12,135,612           Rockingham         935,462,129         74,903,251         47,352,516         240,629,433         572,576,929         45,827,648           Russell         233,877,064         23,605,134         14,629,210         70,003,607         125,639,113         11,085,567           Scott         199,911,574         20,087,875         12,367,051         59,700,521         107,756,127         9,505,560           Shenandoah         472,395,574         40,362,288         25,358,776         128,255,611         278,418,899         22,986,619           Smyth         289,736,472         30,037,845         18,541,893         89,122,171         152,034,563         13,652,383           Southampton         195,979,107         16,984,539         10,556,699         51,774,098         116,663,771         9,565,273           Stafford         1,952,139,919         111,626,902 <t< td=""><td></td><td></td><td></td><td></td><td></td><td></td><td></td></t<>							
Roanoke         1,567,487,387         96,631,045         61,064,163         316,495,442         1,093,296,737         79,672,781           Rockbridge         248,644,444         20,865,762         13,104,765         64,918,052         149,755,865         12,135,612           Rockingham         935,462,129         74,903,251         47,352,516         240,629,433         572,576,929         45,827,648           Russell         233,877,064         23,605,134         14,629,210         70,003,607         125,639,113         11,085,567           Scott         199,911,574         20,087,875         12,367,051         59,700,521         107,756,127         9,505,560           Shenandoah         472,395,574         40,362,288         25,358,776         128,255,611         278,418,899         22,986,619           Smyth         289,736,472         30,037,845         18,541,893         89,122,171         152,034,563         13,652,383           Southampton         195,979,107         16,984,539         10,556,699         51,774,098         116,663,771         9,565,273           Spotsylvania         1,806,402,973         113,820,813         72,373,685         380,445,501         1,239,762,974         91,774,852           Stafford         1,952,139,919         111,626,902 <td></td> <td></td> <td></td> <td></td> <td></td> <td></td> <td></td>							
Rockbridge         248,644,444         20,865,762         13,104,765         64,918,052         149,755,865         12,135,612           Rockingham         935,462,129         74,903,251         47,352,516         240,629,433         572,576,929         45,827,648           Russell         233,877,064         23,605,134         14,629,210         70,003,607         125,639,113         11,085,567           Scott         199,911,574         20,087,875         12,367,051         59,700,521         107,756,127         9,505,560           Shenandoah         472,395,574         40,362,288         25,358,776         128,255,611         278,418,899         22,986,619           Smyth         289,736,472         30,037,845         18,541,893         89,122,171         152,034,563         13,652,383           Southampton         195,979,107         16,984,539         10,556,699         51,774,098         116,663,771         9,565,273           Spotsylvania         1,806,402,973         113,820,813         72,373,685         380,445,501         1,239,762,974         91,774,852           Stafford         1,952,139,919         111,626,902         70,935,503         375,564,170         1,394,013,344         100,243,058           Surry         72,002,076         6,959,800							
Rockingham         935,462,129         74,903,251         47,352,516         240,629,433         572,576,929         45,827,648           Russell         233,877,064         23,605,134         14,629,210         70,003,607         125,639,113         11,085,567           Scott         199,911,574         20,087,875         12,367,051         59,700,521         107,756,127         9,505,560           Shenandoah         472,395,574         40,362,288         25,358,776         128,255,611         278,418,899         22,986,619           Smyth         289,736,472         30,037,845         18,541,893         89,122,171         152,034,563         13,652,383           Southampton         195,979,107         16,984,539         10,556,699         51,774,098         116,663,771         9,565,273           Spotsylvania         1,806,402,973         113,820,813         72,373,685         380,445,501         1,239,762,974         91,774,852           Stafford         1,952,139,919         111,626,902         70,935,503         375,564,170         1,394,013,344         100,243,058           Surry         72,002,076         6,959,800         4,296,022         20,721,303         40,024,951         3,471,358           Suseex         89,461,387         9,521,044							
Russell         233,877,064         23,605,134         14,629,210         70,003,607         125,639,113         11,085,567           Scott         199,911,574         20,087,875         12,367,051         59,700,521         107,756,127         9,505,560           Shenandoah         472,395,574         40,362,288         25,358,776         128,255,611         278,418,899         22,986,619           Smyth         289,736,472         30,037,845         18,541,893         89,122,171         152,034,563         13,652,383           Southampton         195,979,107         16,984,539         10,556,699         51,774,098         116,663,771         9,565,273           Spotsylvania         1,806,402,973         113,820,813         72,373,685         380,445,501         1,239,762,974         91,774,852           Stafford         1,952,139,919         111,626,902         70,935,503         375,564,170         1,394,013,344         100,243,058           Surry         72,002,076         6,959,800         4,296,022         20,721,303         40,024,951         3,471,358           Sussex         89,461,387         9,521,044         5,888,887         27,608,029         46,443,427         4,261,331           Warren         492,235,024         36,784,519         23,246,3	=						
Scott         199,911,574         20,087,875         12,367,051         59,700,521         107,755,127         9,505,560           Shenandoah         472,395,574         40,362,288         25,358,776         128,255,611         278,418,899         22,986,619           Smyth         289,736,472         30,037,845         18,541,893         89,122,171         152,034,563         13,652,383           Southampton         195,979,107         16,984,539         10,556,699         51,774,098         116,663,771         9,565,273           Spotsylvania         1,806,402,973         113,820,813         72,373,685         380,445,501         1,239,762,974         91,774,852           Stafford         1,952,139,919         111,626,902         70,935,503         375,564,170         1,394,013,344         100,243,058           Surry         72,002,076         6,959,800         4,296,022         20,721,303         40,024,951         3,471,358           Sussex         89,461,387         9,521,044         5,888,887         27,608,029         46,443,427         4,261,331           Tazewell         457,461,801         38,602,688         23,888,533         113,338,052         281,632,528         22,448,878           Warren         492,235,024         36,784,519         23,246	=						
Shenandoah         472,395,574         40,362,288         25,358,776         128,255,611         278,418,899         22,986,619           Smyth         289,736,472         30,037,845         18,541,893         89,122,171         152,034,563         13,652,383           Southampton         195,979,107         16,984,539         10,556,699         51,774,098         116,663,771         9,565,273           Spotsylvania         1,806,402,973         113,820,813         72,373,685         380,445,501         1,239,762,974         91,774,852           Stafford         1,952,139,919         111,626,902         70,935,503         375,564,170         1,394,013,344         100,243,058           Surry         72,002,076         6,959,800         4,296,022         20,721,303         40,024,951         3,471,358           Sussex         89,461,387         9,521,044         5,888,887         27,608,029         46,443,427         4,261,331           Tazewell         457,461,801         38,602,688         23,888,533         113,338,052         281,632,528         22,448,878           Warren         492,235,024         36,784,519         23,246,354         118,961,172         313,242,979         24,527,758           Westmoreland         181,722,440         15,983,774         <							
Smyth         289,736,472         30,037,845         18,541,893         89,122,171         152,034,563         13,652,383           Southampton         195,979,107         16,984,539         10,556,699         51,774,098         116,663,771         9,565,273           Spotsylvania         1,806,402,973         113,820,813         72,373,685         380,445,501         1,239,762,974         91,774,852           Stafford         1,952,139,919         111,626,902         70,935,503         375,564,170         1,394,013,344         100,243,058           Surry         72,002,076         6,959,800         4,296,022         20,721,303         40,024,951         3,471,358           Sussex         89,461,387         9,521,044         5,888,887         27,608,029         46,443,427         4,261,331           Tazewell         457,461,801         38,602,688         23,888,533         113,338,052         281,632,528         22,448,878           Warren         492,235,024         36,784,519         23,246,354         118,961,172         313,242,979         24,527,758           Westmoreland         181,722,440         15,983,774         9,958,468         47,406,144         108,374,054         8917113           Wise         355,414,233         33,019,715         20,411,7	Shenandoah	·					
Southampton         195,979,107         16,984,539         10,556,699         51,774,098         116,663,771         9,565,273           Spotsylvania         1,806,402,973         113,820,813         72,373,685         380,445,501         1,239,762,974         91,774,852           Stafford         1,952,139,919         111,626,902         70,935,503         375,564,170         1,394,013,344         100,243,058           Surry         72,002,076         6,959,800         4,296,022         20,721,303         40,024,951         3,471,358           Sussex         89,461,387         9,521,044         5,888,887         27,608,029         46,443,427         4,261,331           Tazewell         457,461,801         38,602,688         23,888,533         113,338,052         281,632,528         22,448,878           Warren         492,235,024         36,784,519         23,246,354         118,961,172         313,242,979         24,527,758           Washington         639,508,796         53,339,097         33,095,707         160,977,266         392,096,726         31430555           Westmoreland         181,722,440         15,983,774         9,958,468         47,406,144         108,374,054         8917113           Wise         355,414,233         33,019,715         20,4							
Spotsylvania         1,806,402,973         113,820,813         72,373,685         380,445,501         1,239,762,974         91,774,852           Stafford         1,952,139,919         111,626,902         70,935,503         375,564,170         1,394,013,344         100,243,058           Surry         72,002,076         6,959,800         4,296,022         20,721,303         40,024,951         3,471,358           Sussex         89,461,387         9,521,044         5,888,887         27,608,029         46,443,427         4,261,331           Tazewell         457,461,801         38,602,688         23,888,533         113,338,052         281,632,528         22,448,878           Warren         492,235,024         36,784,519         23,246,354         118,961,172         313,242,979         24,527,758           Washington         639,508,796         53,339,097         33,095,707         160,977,266         392,096,726         31430555           Westmoreland         181,722,440         15,983,774         9,958,468         47,406,144         108,374,054         8917113           Wise         355,414,233         33,019,715         20,411,745         97,949,401         204,033,372         17186909           Wythe         283,972,859         27,813,332         17,328,249<	=				· ·		
Stafford         1,952,139,919         111,626,902         70,935,503         375,564,170         1,394,013,344         100,243,058           Surry         72,002,076         6,959,800         4,296,022         20,721,303         40,024,951         3,471,358           Sussex         89,461,387         9,521,044         5,888,887         27,608,029         46,443,427         4,261,331           Tazewell         457,461,801         38,602,688         23,888,533         113,338,052         281,632,528         22,448,878           Warren         492,235,024         36,784,519         23,246,354         118,961,172         313,242,979         24,527,758           Washington         639,508,796         53,339,097         33,095,707         160,977,266         392,096,726         31430555           Westmoreland         181,722,440         15,983,774         9,958,468         47,406,144         108,374,054         8917113           Wise         355,414,233         33,019,715         20,411,745         97,949,401         204,033,372         17186909           Wythe         283,972,859         27,813,332         17,328,249         83,337,316         155,493,962         13485240           York         1,046,428,347         61,474,790         38,695,327         <	<del>-</del>	· ·					
Surry         72,002,076         6,959,800         4,296,022         20,721,303         40,024,951         3,471,358           Sussex         89,461,387         9,521,044         5,888,887         27,608,029         46,443,427         4,261,331           Tazewell         457,461,801         38,602,688         23,888,533         113,338,052         281,632,528         22,448,878           Warren         492,235,024         36,784,519         23,246,354         118,961,172         313,242,979         24,527,758           Washington         639,508,796         53,339,097         33,095,707         160,977,266         392,096,726         31430555           Westmoreland         181,722,440         15,983,774         9,958,468         47,406,144         108,374,054         8917113           Wise         355,414,233         33,019,715         20,411,745         97,949,401         204,033,372         17186909           Wythe         283,972,859         27,813,332         17,328,249         83,337,316         155,493,962         13485240           York         1,046,428,347         61,474,790         38,695,327         199,829,925         746,428,305         53639244							
Sussex         89,461,387         9,521,044         5,888,887         27,608,029         46,443,427         4,261,331           Tazewell         457,461,801         38,602,688         23,888,533         113,338,052         281,632,528         22,448,878           Warren         492,235,024         36,784,519         23,246,354         118,961,172         313,242,979         24,527,758           Washington         639,508,796         53,339,097         33,095,707         160,977,266         392,096,726         31430555           Westmoreland         181,722,440         15,983,774         9,958,468         47,406,144         108,374,054         8917113           Wise         355,414,233         33,019,715         20,411,745         97,949,401         204,033,372         17186909           Wythe         283,972,859         27,813,332         17,328,249         83,337,316         155,493,962         13485240           York         1,046,428,347         61,474,790         38,695,327         199,829,925         746,428,305         53639244	Surry						
Tazew ell         457,461,801         38,602,688         23,888,533         113,338,052         281,632,528         22,448,878           Warren         492,235,024         36,784,519         23,246,354         118,961,172         313,242,979         24,527,758           Washington         639,508,796         53,339,097         33,095,707         160,977,266         392,096,726         31430555           Westmoreland         181,722,440         15,983,774         9,958,468         47,406,144         108,374,054         8917113           Wise         355,414,233         33,019,715         20,411,745         97,949,401         204,033,372         17186909           Wythe         283,972,859         27,813,332         17,328,249         83,337,316         155,493,962         13485240           York         1,046,428,347         61,474,790         38,695,327         199,829,925         746,428,305         53639244							
Warren         492,235,024         36,784,519         23,246,354         118,961,172         313,242,979         24,527,758           Washington         639,508,796         53,339,097         33,095,707         160,977,266         392,096,726         31430555           Westmoreland         181,722,440         15,983,774         9,958,468         47,406,144         108,374,054         8917113           Wise         355,414,233         33,019,715         20,411,745         97,949,401         204,033,372         17186909           Wythe         283,972,859         27,813,332         17,328,249         83,337,316         155,493,962         13485240           York         1,046,428,347         61,474,790         38,695,327         199,829,925         746,428,305         53639244							
Washington         639,508,796         53,339,097         33,095,707         160,977,266         392,096,726         31430555           Westmoreland         181,722,440         15,983,774         9,958,468         47,406,144         108,374,054         8917113           Wise         355,414,233         33,019,715         20,411,745         97,949,401         204,033,372         17186909           Wythe         283,972,859         27,813,332         17,328,249         83,337,316         155,493,962         13485240           York         1,046,428,347         61,474,790         38,695,327         199,829,925         746,428,305         53639244					· ·		
Westmoreland       181,722,440       15,983,774       9,958,468       47,406,144       108,374,054       8917113         Wise       355,414,233       33,019,715       20,411,745       97,949,401       204,033,372       17186909         Wythe       283,972,859       27,813,332       17,328,249       83,337,316       155,493,962       13485240         York       1,046,428,347       61,474,790       38,695,327       199,829,925       746,428,305       53639244	Washington				160,977,266		31430555
Wise       355,414,233       33,019,715       20,411,745       97,949,401       204,033,372       17186909         Wythe       283,972,859       27,813,332       17,328,249       83,337,316       155,493,962       13485240         York       1,046,428,347       61,474,790       38,695,327       199,829,925       746,428,305       53639244							
Wythe     283,972,859     27,813,332     17,328,249     83,337,316     155,493,962     13485240       York     1,046,428,347     61,474,790     38,695,327     199,829,925     746,428,305     53639244							
York 1,046,428,347 61,474,790 38,695,327 199,829,925 746,428,305 53639244							
	=						

Total Taxable Income, Amount Taxed at Each Rate, and Total Income Tax Liability by Locality

	Total Net	Amount Taxed	Amount Taxed	Amount Taxed	Amount Taxed	Total Income
City	Taxable Income	at 2% Rate	at 3% Rate	at 5% Rate	at 5.75% Rate	Tax Liability
Alexandria	\$4,056,673,919	\$200,493,787	\$128,165,147	\$668,314,263	\$3,059,700,722	\$214,683,742
Bedford	58,473,566	5,803,777	3,565,427	16,591,333	32,513,029	2,805,466
Bristol	280,334,788	31,542,389	18,948,537	85,319,299	144,524,563	13,444,520
Buena Vista	61,601,201	6,779,541	4,217,126	20,498,103	30,106,431	2,862,855
Charlottesville	612,870,685	45,818,629	28,082,669	133,725,959	405,243,428	31,108,178
Chesapeake	2,907,463,674	212,105,409	132,719,508	665,749,460	1,896,889,297	145,621,229
Colonial Heights	240,096,713	19,714,062	12,346,538	61,525,708	146,510,405	11,835,703
Covington	59,180,337	6,232,136	3,831,263	18,387,929	30,729,009	2,812,276
Danville	489,096,868	47,723,733	28,903,386	129,625,814	282,843,935	23,879,493
Emporia	56,387,500	5,799,110	3,500,076	15,408,539	31,679,775	2,752,178
Fairfax	558,362,349	29,301,465	18,572,355	95,814,843	414,673,686	29,223,701
Falls Church	407,327,083	16,339,385	10,375,634	54,971,620	325,640,444	21,777,699
Franklin	89,905,276	8,507,235	5,140,516	23,342,154	52,915,371	4,402,207
Fredericksburg	353,450,875	24,554,225	15,318,756	74,449,031	239,128,863	18,076,453
Galax	70,547,505	6,849,324	4,161,900	18,664,565	40,871,716	3,413,327
Hampton	1,368,751,997	128,037,107	79,270,107	381,565,433	779,879,350	66,620,588
Harrison burg	356,035,471	32,015,331	19,737,571	93,137,789	211,144,780	17,451,797
Hopewell	202,160,992	21,978,954	13,435,401	63,888,718	102,857,919	9,629,059
Lexington	64,083,185	5,067,245	3,119,941	14,913,588	40,982,411	3,197,588
Lynchburg	759,229,434	59,734,444	36,775,395	176,117,832	486,601,763	37,983,012
Manassas	659,113,101	43,706,887	27,643,415	141,794,054	445,968,745	33,522,931
Manassas Park	179,747,078	13,895,718	8,793,091	45,061,813	111,996,456	8,930,815
Martinsville	163,905,537	14,922,130	9,017,591	39,853,607	100,112,209	8,094,480
New port News	1,852,880,913	171,329,798	105,690,279	500,569,340	1,075,291,496	90,593,520
Norfolk	2,149,537,430	197,652,108	120,295,493	546,616,179	1,284,973,650	106,362,972
Norton	45,331,413	4,110,031	2,500,755	11,727,940	26,992,687	2,219,955
Petersburg	260,423,916	32,784,977	19,948,757	88,934,519	118,755,663	12,210,995
Poquoson	212,560,468	12,017,321	7,578,340	39,465,716	153,499,091	10,894,931
Portsmouth	882,322,119	92,980,413	57,092,147	265,318,168	466,931,391	42,365,071
Radford	133,242,377	10,676,380	6,505,930	31,227,626	84,832,441	6,603,974
Richmond	3,056,396,568	201,682,293	124,348,461	588,561,020	2,141,804,794	158,147,567
Roanoke	1,078,456,397	97,043,245	60,213,229	286,271,612	634,928,311	53,003,618
Salem	335,003,485	25,059,404	15,723,555	78,580,223	215,640,303	16,686,925
Staunton	263,377,474	22,362,447	13,925,152	68,357,277	158,732,598	12,936,602
Suffolk	981,184,644	73,313,248	45,642,576	224,422,667	637,806,153	49,067,660
Virginia Beach	6,617,020,958	433,645,619	270,578,994	1,341,700,357	4,571,095,988	338,016,823
Waynesboro	229,890,647	20,920,766	13,071,188	63,772,088	132,126,605	11,175,451
Williamsburg	207,633,150	12,969,288	7,848,447	37,692,110	149,123,305	10,738,936
Winchester	428,720,943	28,288,750	17,637,307	86,012,711	296,782,175	21,988,284
Total Cities	\$32,788,782,036	\$2,423,758,111	\$1,504,241,960	\$7,297,951,007	\$21,562,830,958	\$1,657,142,581
Total Cities  Total Counties	\$97,307,042,238	\$5,475,903,186	\$3,466,949,859	\$17,904,011,454	\$70,460,177,739	\$5,028,177,980
	\$2,495,123,189	\$171,028,053	\$95,273,423	\$403,586,595	\$1,825,235,118	\$131,141,571
Unassigned	Ψ2,490,120,109	ψ1/1,020,033	φ93,213,423	φ+03,360,393	ψ1,023,233,110	ψ131,141,3/1
A ggragate	\$132,590,947,463	\$8,070,689,350	\$5,066,465,242	\$25,605,549,056	\$93,848,243,815	\$6,816,462,132
Aggregate	ψ134,390,941,403	ψο,υτυ,υο9,330	ψ3,000,403,242	ψ <b>4</b> 3,003,349,030	ψ90,0 <del>1</del> 0,240,015	ψυ,στυ,402,132

## Table 1.9

## Set-Off Debt Taxable Years 2002-2003

Set-Off Debt is a program that sets-off an overpayment amount on a taxpayer's return against the accounts receivable due to any agency of the Commonwealth.

	2002	2	2003	3
	Number of		Number of	
Type of Participants	Payments	Amount	Payments	Amount
State Agencies	94,714	\$10,303,620	96,154	\$10,638,576
Circuit Courts	5,416	671,136	5,500	705,389
District Courts	15,649	1,278,296	16,005	1,387,658
Juvenile and Domestic Courts	1,392	110,999	1,252	102,012
Combined Courts	1,882	143,651	1,982	166,009
Counties	63,756	6,098,586	59,213	5,567,030
Cities	48,321	4,337,392	53,122	4,740,625
Towns	2,799	144,292	3,127	147,021
Social Services	2,500	298,594	2,530	301,655
TOTAL	236,429	23,386,566	238,885	23,755,975

#### **Table 1.10**

Refund Match Totals
Taxable Years 1994-2003

Refund Match is a program that automatically matches an overpayment amount on a tax-payer's return to any outstanding individual income tax account the taxpayer has with the Department of Taxation.

Tax Year	Total
1994	\$10,679,557
1995	13,626,045
1996	15,043,419
1997	13,974,064
1998	14,823,675
1999	14,444,378
2000	17,362,529
2001	22,383,550
2002	23,013,587
2003	21,137,386

**Table 1.11** 

## Refund Check-offs

#### Taxable Years 2001-2003

Refund check-offs are voluntary contributions from taxpayer refunds made to qualifying organizations.

	200	)1	2002		2003	
Program/ Fund	Number	Amount	Number	Amount	Number	Amount
Virginia Democratic Party *	1,219	\$22,949	1,310	\$25,437	1,720	\$35,266
Virginia Republican Party *	912	17,261	989	18,973	1,002	20,192
Virginia Nongame Wildlife Program	6,336	153,283	6,542	158,685	6,219	151,065
Virginia Housing Program	1,803	39,898	1,943	43,024	1,895	44,675
Virginia Open Space Recreation						
and Conservation Fund	262	56,129	2,987	63,080	2,825	62,023
Virginia Family and Children's						
Trust Fund (FACT)	1,886	41,960	1,605	36,827	1,571	38,232
Virginia Elderly and Disabled						
Transportation Fund	2,877	59,993	2,895	60,101	2,783	63,271
United States Olympic Committee	14,444	24,317	1,325	22,402	1,413	26,821
Community Policing Fund	641	10,321	629	11,886	696	12,068
Virginia Arts Foundation	1,239	26,262	1,392	26,813	1,357	27,136
Chesapeake Bay Restoration	5,900	139,111	5,325	124,428	5,642	135,579
Historic Resources Fund	763	13,186	933	16,525	887	15,731
State Forests	2,443	45,433	2,175	40,242	2,046	41,453
Uninsured Medical Fund	1,361	31,879	1,336	30,297	1,148	27,269
Humanities & Public Policy	298	4,519	349	6,701	343	5,856
Center for Government Studies	171	2,468	172	2,734	157	2,461
Law & Economics Center	138	2,579	165	3,186	189	3,399
Jamestown-Yorktown Fund	847	16,932	885	16,067	915	17,699
Children of America Finding Hope	388	6,783	905	17,162	958	19,721
Public School Foundations			1,031	27,814	1,286	34,710
Virginia Transplant Council			410	6,644	391	7,393
Virginia 4-H			473	7,455	482	9,506
Home Energy Assistance					940	17,055
National D-Day Memorial					968	18,383
Total	43,928	\$715,263	35,776	\$766,481	37,833	\$836,964

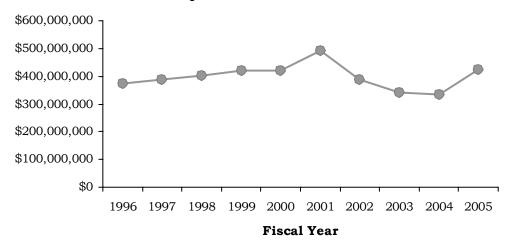
<sup>\*</sup> Contributions are voluntary and are limited to one per person (filing a separate return) or two check-offs for a married couple filing together (section 58.1-346 sets the limit at \$25 per individual and at \$25 for each spouse on a joint return).

**Table 2.1**Corporate Income Tax Liability

Fiscal Years 1996-2005

	Fiscal Year	Liability
,	1996	\$374,473,579
	1997	389,180,394
	1998	403,413,969
	1999	419,759,473
	2000	420,300,957
	2001	493,421,870
	2002	389,557,346
	2003	340,611,392
	2004	333,786,223
	2005	423,379,614

## Corporate Income Tax Collections



The corporate income tax rate is 6% of Virginia Taxable Income.

Table 2.2

Number of Corporate Returns, Taxable Income and Tax Liability

Based on Tax Returns Filed During Fiscal Year 2005

Reported Taxable Income	Number of Corpora	ate Returns	Percent	Taxable	Percent	Tax	Percent	
From Virginia Sources	500S	500	of Total	Income	Income of Total		of Total	
Up to \$24,999	25,736	65,944	86.8%	\$107,282,364	1.3%	\$6,438,297	1.5%	
\$25,000 to \$49,999	0	3,176	4.2%	115,091,211	1.4%	6,905,473	1.6%	
\$50,000 to \$99,999	0	2,518	3.3%	178,121,959	2.2%	10,687,318	2.5%	
\$100,000 to \$499,999	0	2,819	3.7%	608,942,591	7.5%	36,536,556	8.6%	
\$500,000 to \$999,999	0	612	0.8%	432,048,950	5.3%	25,922,937	6.1%	
\$1,000,000 to \$1,999,999	0	399	0.5%	559,471,527	6.9%	33,568,292	7.9%	
\$2,000,000 to \$9,999,999	0	394	0.5%	1,698,474,450	21.0%	101,908,467	24.1%	
\$10,000,000 and Over	0	105	0.1%	3,499,529,751	43.3%	209,971,785	49.6%	
Total before adjustments	25,736	75,967	100.0%	\$7,198,962,803	89.1%	\$431,939,124	102.0%	
Departmental adjustments	17	4,774		883,780,704	10.9%	(8,559,510)	-2.0%	
			1000/	40.000 510 505	1000/	# 400 0 TO 614	1000/	
Total	25,736	75,967	100%	\$8,082,743,507	100%	\$423,379,614	100%	

**Table 2.3**Number of Corporate Returns, Taxable Income and Tax Liability

Based on Tax Returns Filed During Fiscal Years 2001-2005

	Fiscal Year	Fiscal Year	Fiscal Year	Fiscal Year	Fiscal Year
	2001	2002	2003	2004	2005
Reported Corporate Taxable Income					
From Virginia Sources		Number	of Corporate Retu	rns	
Up to \$24,999	136,503	149,849	154,967	155,601	91,680
\$25,000 to \$49,999	3,446	3,524	3,307	3,241	3,176
\$50,000 to \$99,999	2,774	2,767	2,655	2,547	2,518
\$100,000 to \$499,999	2,895	2,947	2,795	2,645	2,819
\$500,000 to \$999,999	610	619	569	530	612
\$1,000,000 to \$1,999,999	385	365	346	333	399
\$2,000,000 to \$9,999,999	386	379	324	326	394
\$10,000,000 and Over	86	85	89	84	105
Total before adjustments	150,536	160,535	165,052	165,307	101,703
Departmental Adjustments	3,543	4,791	5,511	6,249	4,791
Total Number of Corporate Returns	150.536	160.535	165.052	165.307	101.703

Reported Corporate Taxable Income								
From Virginia Sources	Coporate Taxable Income							
Up to \$24,999	\$118,935,653	\$117,686,545	\$114,900,823	\$110,353,241	\$107,282,364			
\$25,000 to \$49,999	123,712,212	127,281,998	118,763,616	116,262,804	115,091,211			
\$50,000 to \$99,999	194,828,698	193,769,317	185,806,713	180,391,198	178,121,959			
\$100,000 to \$499,999	627,657,000	644,834,813	607,239,394	570,662,107	608,942,591			
\$500,000 to \$999,999	435,826,472	440,164,797	401,258,362	372,161,000	432,048,950			
\$1,000,000 to \$1,999,999	538,183,097	506,279,819	480,838,076	463,319,824	559,471,527			
\$2,000,000 to \$9,999,999	1,609,103,162	1,616,454,944	1,356,679,731	1,342,432,248	1,698,474,450			
\$10,000,000 and Over	4,736,989,550	2,978,579,850	2,724,840,055	2,787,387,530	3,499,529,751			
Total before adjustments	\$8,385,235,844	\$6,625,052,083	\$5,990,326,770	\$5,942,969,952	\$7,198,962,803			
Departmental adjustments	(411,761,405)	65,096,056	(1,777,983,719)	(2,378,309,664)	883,780,704			
Total Corporate Taxable Income	\$7,973,474,439	\$6,690,148,139	\$4,212,343,051	\$3,564,660,288	\$8,082,743,507			

Reported Corporate Taxable Income								
From Virginia Sources	Corporate Tax Liability							
Up to \$24,999	\$7,137,202	\$7,063,546	\$6,895,606	\$6,629,066	\$6,438,297			
\$25,000 to \$49,999	7,442,733	7,636,920	7,125,817	6,975,768	6,905,473			
\$50,000 to \$99,999	11,689,722	11,626,159	11,148,403	10,819,177	10,687,318			
\$100,000 to \$499,999	37,659,420	38,690,089	36,434,364	34,239,727	36,536,556			
\$500,000 to \$999,999	26,149,588	26,409,888	24,075,502	22,329,660	25,922,937			
\$1,000,000 to \$1,999,999	32,290,986	30,376,789	28,850,285	27,799,190	33,568,292			
\$2,000,000 to \$9,999,999	96,546,190	96,987,297	81,400,784	80,545,935	101,908,467			
\$10,000,000 and Over	284,219,373	178,714,791	163,490,403	167,243,252	209,971,785			
Total before adjustments	\$503,115,215	\$397,505,479	\$359,421,164	\$356,581,775	\$431,939,124			
Departmental adjustments	(9,693,345)	(7,948,134)	(18,809,772)	(22,795,552)	(8,559,510)			
Total Corporate Tax Liability	\$493,421,870	\$389,557,345	\$340,611,392	\$333,786,223	\$423,379,614			

**Table 3.1**State and Local Retail Sales and Use Tax Collections

Fiscal Years 1996-2005

	St	ate			_	
				1	Public Education SOQ	1
	General	Transportation	Subtotal	Local	Real Estate Property	Total
Fiscal Year	Fund	Trust Fund	State	Option	Tax Relief	State and Local
1996	\$1,721,965,000	\$276,320,000	\$1,998,285,000	\$581,227,000	-	\$2,579,512,000
1997	1,826,761,000	307,185,000	2,133,946,000	618,188,000	-	2,752,134,000
1998	1,919,216,000	320,958,000	2,240,174,000	645,109,000	-	2,885,283,000
1999	2,065,265,000	345,100,000	2,410,365,000	695,425,000	-	3,105,790,000
2000	2,201,533,000	372,470,000	2,574,003,000	741,026,000	-	3,315,029,000
2001	2,272,954,000	387,637,000	2,660,591,000	780,679,000	-	3,441,270,000
2002	2,429,845,000	388,098,000	2,817,943,000	764,902,000	-	3,582,845,000
2003	2,335,958,000	375,698,000	2,711,656,000	797,368,000	-	3,509,024,000
2004	2,562,446,000	415,042,000	2,977,488,000	865,678,000	-	3,843,166,000
2005	2,946,217,000	449,867,000	3,396,084,000	936,362,000	147,628,000	4,480,074,000

- Not included above are sales and use tax on aircraft and on watercraft shown separately in Tables 4.1 and 4.2, and the sales and use tax on motor vehicles administered by the Department of Motor Vehicles.
- One-fourth of the 4% state tax is returned to localities for education, based on each locality's school-age population.
- One-eighth of the 4% state tax is allocated to the Transportation Trust Fund for use by the Commonwealth Transportation Board.
- One-sixteenth of the 4% state tax is allocated to the Public Education Standards of Quality/ Local Real Estate Property Tax Relief Fund.
- The balance of the 4% state tax remains in the General Fund.
- The local option tax of 1% is distributed to localities based on point of sale. Local tax collections are net of all adjustments and costs of collection.
- The state tax was increased from 3.5% to 4% on September 1, 2004.

## **Table 3.2**

## Taxable Sales

Apparel	Clothing	\$3,285,154,834
	Furriers	4,257,253
	Millinery	1,102,947
	Shoes	731,711,681
	Other Apparel	65,294,534
Automotive	Accessories, Batteries, Repair Parts, Tires, Etc.	\$1,359,828,069
	Aircraft	21,762,658
	Boats, Boat Motors, and Boating Accessories	71,854,833
	Motor Vehicle Dealers, Motorcycle Dealers	693,507,976
	Service Stations, Garages and Auto Repair Shops, Truck Stops	2,851,237,231
	Other Automotive/Installation of Windshields and Other Glass for Cars,	147,481,719
	Trailers, Mobile Homes Etc.	
Food	Bakery Products	\$138,106,934
	Candy and Confections	37,573,410
	Dairy Products	24,325,510
	Fruit Stands, Vegetable Stands, Roadside Markets, Rolling Markets	83,114,678
	Groceries, Meats, Seafood - Chain	8,926,646,370
	Groceries, Meats, Seafood - Non-Chain/ Including Meat Processing Concerns,	2,309,121,018
	Private Membership Clubs	117,608,230
	Restaurants, Cafeterias, Delicatessans, Grills, Cafes, Snack Bars, Drive-Ins,	9,743,863,209
	Catering, Etc.	
	Taverns, Beer Parlors, Dance Halls	28,002,357
	Other Food	522,514,834
Furniture	Furniture, Household/Floor Coverings, Interior Decorators, Reupholstering	\$4,056,583,133
	Household Appliances, Appliance Repairs	553,764,486
	Office Furniture, Business Machines, and Equipment	996,386,944
	Radios, Television Sets, Musical Instruments, Repairs Thereto	262,477,698
	Other Furniture and Household Equipment/Sewing Machines, Lawn Mowers &	145,446,257
	Repairs Thereto	143,440,237
General Merchandise	Department Stores, Discount Stores	\$8,975,516,096
	Dry Goods, Variety Stores, Fabric and Yarn, Trading Stamp Redemption Stores	1,242,087,023
	Drug Stores, Selling a Variety of Merchandise in Addition to Prescription	684,356,582
	Drugs, Wholesale Drugs	
	Other General Merchandise, Funeral Directors, Cemeteries, Religious Supplies,	2,409,839,060
	Feed and Seed Stores, Feed Mills, Advertising Agencies, Pet Shops, Horses,	
	Liquid Embroidery, Mail Order, Retail Merchants, Cosmetics	
Lumber	Building Materials/ Lumber, Brick, Tile, Roofing, Ready Mix Concrete, Stone,	\$3,798,119,932
	Quarry, Sand and Gravel	
	Cabinet Shops, Millwork, Pre-cut Lumber Stock	709,557,696
	Electrical Supplies	375,628,174
	Hardware Supplies, Locksmiths	2,093,949,098
	Paint, Wallpaper and Glass	294,375,806
	Plumbing, Heating, Refrigerators, Air-Conditioning, Well-Drilling Supplies	1,049,331,779
	Other Building Supplies	685,388,274

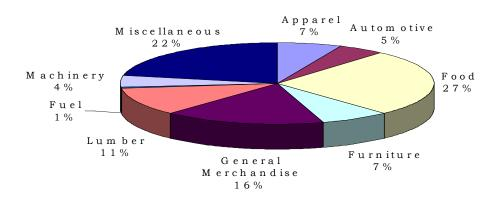
## Table 3.2 cont.

#### Taxable Sales

## Taxable Year 2004

Fuel	Fuel Oil	\$257,743,912
	Bottled Gas	52,577,144
	Wood	2,408,621
	Coal, Other Fuels	175,393,744
Machinery	Construction or Road Maintenance Machinery, Equipment, Supplies	\$199,289,817
	Professional Equipment, Supplies, Dental Supplies, Etc	182,243,618
	Service - Establishment Equipment, Supplies, Beauty Supplies, Welding	302,702,975
	Supplies, Snap-on Tool Dealers, Etc. Other Machinery, Equipment, Supplies, Electronic, Communication, Pollution	2,897,101,448
	Control, Farm Equipment, Alarm Systems, Signs, Leasing and Rental	
	Companies	
Miscellaneous	Antiques	\$82,389,056
	Books, Stationery/ Paper Products, Printing, Office Supplies, Business Forms,	1,626,154,247
	Cigar Stores, Newsstands	101,340,307
	Florists, Nurserymen, Garden Supplies, Fertilizer, Christmas Tree Dealers	562,466,874
	Gifts and Novelties, Ceramics, Art and Curio Shops, Coin and Stamp Dealers	865,825,466
	Jewelry, Luggage, Leather Goods	719,737,287
	Salvage, Surplus, Secondhand Goods, Pawnshops, Flea Markets	135,332,688
	Sporting Goods, Photographic Supplies, Hobby Shops, Toy Shops, Firearms,	1,492,515,817
	Photo Studios, Portraits, Commercial Photography, Gun Repair Shops, Golf	
	Courses, Bowling Alleys, Pool Parlors	
	Vending Machine Sales	109,196,842
	Retail Sales, and/or Rentals of Tangible Personal Property by Shoe Repair	9,218,945,719
	Shops, Beauty Shops, Businees Schools, Music Instructors, Manufacturers	
	Agents, Wholesale Merchandise Brokers, Optical Companies, Auctioneers and	
	Auction Markets, Livestock Auctions, Manufacturers, Banks, Hearing Aid	
	Hotels, Motels, Tourist Camps, Etc.	2,353,824,453
	Alcoholic Beverage	408,612,950
	Other Miscellaneous and Unidentifiable	48,436,164
	Total	\$81,291,117,472

Categories reflect the principal business activity as reported by the taxpayer. Calendar year sales are based on deposits of sales tax revenues received by the Department of Taxation.

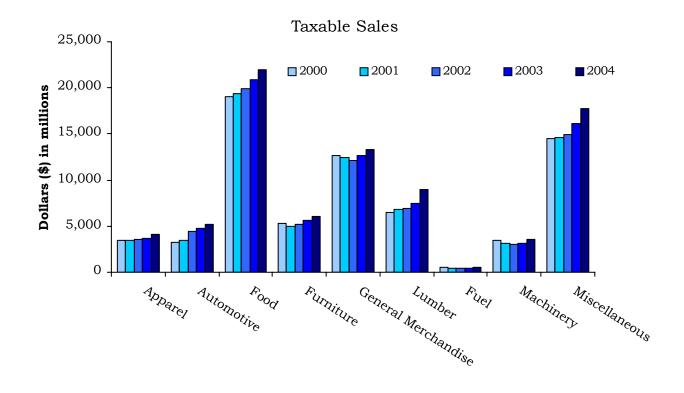


**Table 3.3**Taxable Sales

Taxable Years 2000-2004

Category	2000	2001	2002	2003	2004
Apparel	\$3,502,780,852	\$3,433,932,880	\$3,578,970,238	\$3,718,836,694	\$4,087,521,249
Clothing	2,795,952,335	2,748,173,200	2,873,713,915	2,987,047,870	3,285,154,834
Automotive	3,296,615,183	3,470,235,894	4,487,272,935	4,810,059,673	5,145,672,486
Food *	19,014,175,851	19,378,297,949	19,936,841,785	20,886,801,198	21,930,876,550
Groceries	10,120,571,755	10,356,805,011	10,661,888,986	11,006,988,932	11,235,767,388
Restaurants	7,989,014,059	8,120,240,029	8,380,089,582	8,950,761,201	9,743,863,209
Furniture	5,255,491,781	5,006,441,268	5,207,693,314	5,666,395,274	6,014,658,518
General Merchandise	12,693,329,215	12,471,539,049	12,117,264,163	12,686,376,055	13,311,798,761
Lumber	6,441,307,782	6,777,799,727	6,979,329,337	7,430,989,939	9,006,350,759
Fuel	532,995,419	458,375,863	391,932,276	486,954,643	488,123,421
Machinery	3,427,290,804	3,111,732,098	3,001,401,543	3,150,868,078	3,581,337,858
Miscellaneous	14,497,594,371	14,616,934,460	14,944,607,080	16,136,280,172	\$17,724,777,870
Totals	\$68,661,581,258	\$68,725,289,188	\$70,645,312,671	\$74,973,561,726	\$81,291,117,472

<sup>\*</sup> Groceries include chain and non-chain groceries, meat, and seafood sales. Restaurants include restaurants, cafeterias, delicatessens, grills, cafes, snack-bars, drive-ins, catering, etc.



**Table 3.4**Local Sales Tax Distribution
Fiscal Year 2005

	Share of	Local	Total		Share of	Local	Total
County	State Tax	Option	Amount	County	State Tax	Option	Amount
Accomack	\$4,958,476	\$3,036,086	\$7,994,562	Gloucester	\$4,910,558	\$3,525,101	\$8,435,659
Albemarle	9,745,088	11,914,077	21,659,165	Goochland	1,598,519	1,652,422	3,250,941
Alleghany	2,105,803	771,031	2,876,834	Grayson	1,697,548	496,460	2,194,008
Amelia	1,360,211	621,164	1,981,375	Greene	2,003,579	813,442	2,817,021
Amherst	3,714,544	2,268,683	5,983,227	Greensville	1,211,348	315,809	1,527,156
Appomattox	1,725,021	781,448	2,506,469	Halifax	4,631,999	2,906,699	7,538,698
Arlington	14,402,004	30,982,326	45,384,330	Hanover	12,690,401	14,452,269	27,142,670
Augusta	8,469,212	4,337,760	12,806,972	Henrico	34,096,627	52,583,969	86,680,597
Bath	585,868	830,904	1,416,772	Henry	6,858,554	4,022,923	10,881,477
Bedford	7,213,780	2,725,658	9,939,438	Highland	249,809	89,717	339,525
Bland	663,175	214,606	877,780	Isle of Wight	4,263,995	2,000,856	6,264,852
Botetourt	3,851,268	1,923,898	5,775,166	James City	6,460,521	7,248,241	13,708,762
Brunswick	1,961,412	683,007	2,644,419	King and Queen	702,786	146,412	849,199
Buchanan	2,560,697	1,470,285	4,030,982	King George	2,236,777	1,096,964	3,333,741
Buckingham	1,765,910	477,903	2,243,813	King William	1,840,021	808,252	2,648,273
Campbell	6,626,634	3,435,248	10,061,882	Lancaster	1,112,958	1,410,003	2,522,961
Caroline	2,676,976	1,128,173	3,805,149	Lee	2,968,313	1,056,278	4,024,591
Carroll	3,161,260	1,369,013	4,530,273	Loudoun	29,327,904	44,695,703	74,023,607
Charles City	721,953	372,938	1,094,891	Louisa	3,526,070	1,361,162	4,887,232
Charlotte	1,549,963	543,506	2,093,469	Lunenburg	1,472,656	389,669	1,862,325
Chesterfield	38,913,268	34,460,607	73,373,875	Madison	1,542,296	854,885	2,397,181
Clarke	1,548,046	889,347	2,437,393	Mathews	986,456	416,355	1,402,812
Craig	623,563	116,915	740,478	Mecklenburg	3,490,930	3,116,755	6,607,686
Culpeper	4,726,556	6,197,096	10,923,652	Middlesex	1,066,318	807,020	1,873,338
Cumberland	1,312,932	367,356	1,680,289	Montgomery	7,970,873	8,824,670	16,795,542
Dickenson	1,909,023	611,234	2,520,256	Nelson	1,718,632	886,610	2,605,242
Dinwiddie	3,029,008	930,931	3,959,939	New Kent	1,995,913	771,266	2,767,179
Essex	1,314,210	1,606,397	2,920,607	Northampton	1,706,492	1,236,696	2,943,188
Fairfax	130,501,634	150,267,340	280,768,974	Northumberland	1,119,986	685,375	1,805,360
Fauquier	8,237,292	6,949,242	15,186,534	Nottoway	1,955,023	1,137,567	3,092,591
Floyd	1,557,630	547,755	2,105,385	Orange	3,253,261	2,107,533	5,360,794
Fluvanna	2,176,720	780,703	2,957,423	Page	2,579,864	1,512,512	4,092,376
Franklin	5,475,343	3,872,911	9,348,254	Patrick	1,922,440	660,871	2,583,310
Frederick	8,046,262	8,131,926	16,178,189	Pittsylvania	7,303,865	2,065,043	9,368,908
Giles	2,020,191	1,258,374	3,278,565	Powhatan	2,985,563	1,380,354	4,365,917

## Table 3.4, continued

Local Sales Tax Distribution Fiscal Year 2005

	Share of	Local	Total		Share of	Local	Total
County	State Tax	Option	Amount	City	State Tax	Option	Amount
Prince Edward	\$2,312,805	\$2,524,827	\$4,837,633	Covington	\$641,452	\$1,472,329	\$2,113,781
Prince George	4,358,552	1,098,416	5,456,968	Danville	6,554,439	6,918,183	13,472,622
Prince William	45,090,758	43,893,151	88,983,909	Emporia	746,870	1,220,669	1,967,539
Pulaski	3,950,936	2,677,838	6,628,774	Fairfax	2,280,222	11,315,813	13,596,034
Rappahannock	953,234	387,372	1,340,605	Falls Church	1,431,767	3,863,535	5,295,302
Richmond	858,038	1,159,134	2,017,172	Franklin	998,595	1,380,208	2,378,803
Roanoke	11,414,525	8,305,718	19,720,243	Fredericksburg	1,858,550	11,969,609	13,828,159
Rockbridge	2,197,804	2,385,423	4,583,227	Galax	783,287	1,914,079	2,697,366
Rockingham	9,407,112	4,607,350	14,014,462	Hampton	19,904,820	12,877,896	32,782,716
Russell	3,378,485	1,655,698	5,034,183	Harrisonburg	3,045,620	10,564,925	13,610,545
Scott	2,744,060	1,289,583	4,033,643	Hopewell	2,979,174	1,686,180	4,665,354
Shenandoah	4,373,246	3,519,325	7,892,571	Lexington	366,088	635,932	1,002,020
Smyth	4,013,548	1,980,795	5,994,343	Lynchburg	8,416,822	12,145,603	20,562,426
Southampton	2,531,947	509,341	3,041,288	Manassas	5,268,340	7,152,365	12,420,705
Spotsylvania	16,612,586	12,773,228	29,385,814	Manassas Park	1,584,463	2,038,793	3,623,257
Stafford	17,669,960	9,148,754	26,818,714	Martinsville	2,227,832	2,019,883	4,247,715
Surry	744,953	323,312	1,068,265	Newport News	28,495,422	20,686,568	49,181,990
Sussex	946,845	617,220	1,564,065	Norfolk	29,368,155	29,335,406	58,703,561
Tazewell	5,334,786	5,209,405	10,544,191	Norton	541,145	1,478,552	2,019,697
Warren	3,963,075	2,751,818	6,714,893	Petersburg	3,617,432	3,543,084	7,160,516
Washington	4,803,224	5,611,962	10,415,186	Poquoson	1,740,354	447,483	2,187,837
Westmoreland	1,992,718	829,561	2,822,279	Portsmouth	11,554,443	5,523,569	17,078,011
Wise	5,092,005	3,077,269	8,169,274	Radford	1,029,262	813,064	1,842,326
Wythe	3,318,428	3,678,141	6,996,569	Richmond	22,517,906	25,836,388	48,354,294
York	8,577,824	7,508,503	16,086,327	Roanoke	10,200,621	19,232,681	29,433,302
Total Counties	\$623,311,240	\$581,934,855	\$1,205,246,095	Salem	2,950,424	5,522,321	8,472,745
	•			Staunton	2,542,808	3,848,414	6,391,222
				Suffolk	10,655,516	6,219,758	16,875,273
							100 010 000

	Share of	Local	Total
City	State Tax	Option	Amount
Alexandria	\$8,921,550	\$23,629,650	\$32,551,200
Bedford	713,647	973,587	1,687,234
Bristol	1,796,577	3,545,190	5,341,767
Buena Vista	820,982	338,189	1,159,171
Charlottesville	4,273,579	8,915,341	13,188,920
Chesapeake	31,932,046	31,903,812	63,835,858
Colonial Heights	2,117,942	6,642,139	8,760,081

Virginia Beach	59,782,822	49,030,110	108,812,932
Waynesboro	2,309,611	3,275,827	5,585,438
Williamsburg	599,285	9,285 4,267,483 4,8	
Winchester	2,698,060	10,242,604	12,940,664
Total Cities	\$300,267,929	\$354,427,220	\$654,695,150
<b>Total Counties</b>	\$623,311,240	\$581,934,855	\$1,205,246,095
Aggregate	\$923,579,169	\$936,362,076	\$1,859,941,245
		•	

Share of state tax does not include the one-eight of the 1/2% rate increase on non-food items.

Table 3.5

Motor Fuels Sales Tax Collections
Fiscal Years 2001-2005

Locality	FY 2001	FY 2002	FY 2003	FY 2004	FY 2005
Arlington County	\$2,147,801	\$1,696,679	\$2,033,823	\$2,288,437	\$2,811,893
Fairfax County	12,220,788	10,317,126	12,321,039	12,370,498	15,836,721
Loudoun County	3,435,724	3,523,686	3,663,395	4,055,021	5,421,411
Alexandria City	1,989,471	1,642,736	1,773,506	1,596,620	1,991,081
Fairfax City	916,236	782,841	759,446	817,447	879,648
Falls Church City	485,428	438,293	474,236	335,191	350,627
Northern Virginia					
Transportation Commission	\$21,195,447	\$18,401,361	\$21,025,445	\$21,463,214	\$27,291,380
Prince William County	\$5,089,169	\$5,326,125	\$5,791,554	\$6,411,569	\$8,449,785
Stafford County	1,667,215	1,945,912	1,836,532	2,191,586	3,067,810
Fredericksburg City	1,135,151	632,758	985,269	1,138,650	1,293,971
Manassas City	878,760	630,588	860,981	727,528	1,111,921
Manassas Park City	393,715	358,710	447,810	621,571	735,457
Potomac and Rappahannock					
Transportation Commission	\$9,164,010	\$8,894,093	\$9,922,146	\$11,090,904	\$14,658,943
Aggregate	\$30,359,457	\$27,295,454	\$30,947,591	\$32,554,118	\$41,950,323

#### Motor Fuels Sales Tax Revenue

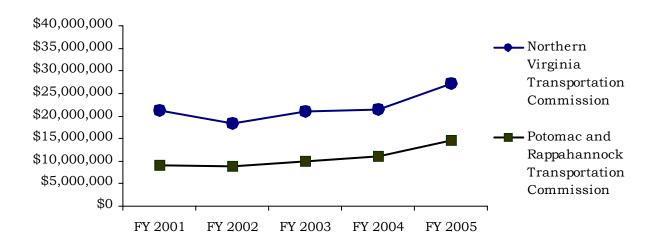


Table 4.1

Miscellaneous Tax Collections - General Fund
Fiscal Years 1996-2005

	Recordation	Suits	Tobacco	Estate	Watercraft	Rolling
Fiscal Year	& Deeds	& Wills	Excise	Tax	Tax	Stock Tax
1996	\$91,381,000	\$4,098,000	\$15,950,000	\$69,398,000	\$3,506,000	\$5,427,000
1997	98,693,000	4,747,000	16,035,000	92,163,000	3,259,000	5,532,000
1998	122,325,000	4,491,000	15,728,000	122,304,000	3,704,000	5,940,000
1999	152,447,000	5,425,000	15,376,000	154,079,000	5,122,000	6,193,000
2000	141,332,000	4,957,000	15,208,000	150,121,000	5,409,000	6,347,000
2001	162,621,000	5,089,000	15,074,000	126,839,000	5,847,000	5,633,000
2002	208,890,000	5,015,000	15,023,000	133,661,000	5,348,000	5,418,000
2003	278,119,000	4,942,000	15,314,000	143,325,000	5,757,000	5,115,000
2004	331,364,000	5,315,000	16,118,000	149,648,000	6,540,000	5,216,000
2005	572,252,000	5,481,000	6,329,000	149,962,000	7,101,000	5,209,000

- Effective September 1, 2004, the recordation taxes on deeds, deeds of trust and leases are imposed at the rate of 25 cents per \$100 of value. Prior to September 1, 2004, these recordation taxes were imposed at a rate of 15 cents per \$100 of value. One-half of the revenues from the additional grantor's tax imposed at a rate of 50 cents on every \$500 of value are deposited into the General Fund and one-half are deposited into the treasury of the locality. Effective September 1, 2004 a ten dollar fee is imposed on deeds and certificates of satisfaction. Effective May 4, 2005, a ten dollar fee is imposed on deeds of trust. Additionally, a \$1 real estate transfer fee is charged. The real estate transfer fee is \$1.75 for deeds of partition.
- The tax on suits is \$5 for debts under \$50,000, \$15 for debts greater than \$50,000 but not exceeding \$100,000, and \$25 for debts in excess of \$100,000. The tax on wills and administrations is imposed at the rate of 10 cents on every \$100 of value on all estates that exceed \$15,000.
- Effective September 1, 2004, the cigarette tax is imposed at the rate of 20 cents per pack of 20 cigarettes. Prior to September 1, 2004, the cigarette tax was imposed at the rate of 2.5 cents per pack of 20 cigarettes. Beginning on September 1, 2004, all cigarette tax revenues are no longer deposited in the General Fund. They are deposited into the Virginia Health Care Fund. The revenue in the General Fund for FY 2005 corresponds to collections from July and August 2004 purchases. The rate goes to 30 cents effective July 1, 2005.
- The estate tax is equal to the minimum amount of the federal credit for state death taxes allowable under the federal estate tax laws as of January 1, 1978.
- The watercraft sales and use tax is imposed at a rate of two percent of the purchase price.
- The rolling stock tax on railroads, freight car companies and certified motor vehicle carriers is \$1 on each \$100 of assessed value.

#### Table 4.2

#### Miscellaneous Tax Collections - Special Funds Fiscal Years 1996-2005

Fiscal Year	Tire Recycling	Egg Promotion	Peanut Excise	Soybean	Cigarette Tax	Other Tobacco Products	Aircraft
1996	\$2,328,000	\$149,000	\$307,000	\$415,000	-	-	\$3,021,000
1997	2,502,000	141,000	318,000	539,000	-	-	1,986,000
1998	2,444,000	172,000	277,000	331,000	-	-	3,549,000
1999	2,541,000	144,000	312,000	305,000	-	-	4,958,000
2000	2,640,000	160,000	317,000	279,000	-	-	4,083,000
2001	2,645,000	148,000	300,000	324,000	-	-	3,401,000
2002	2,561,000	149,000	317,000	346,000	-	-	6,832,000
2003	2,560,000	149,000	153,000	309,000	-	-	4,683,000
2004	4,454,000	161,000	92,000	515,000	-	-	5,979,000
2005	5,224,000	182,000	169,000	240,000	103,164,000	3,627,000	6,944,000

- Effective July 1, 2003, the tire recycling fee is imposed at a rate of \$1.00 per tire. Prior to July 1, 2003, the tire recycling fee was imposed at a rate of 50 cents per tire. All revenues from the tax are deposited into the Waste Tire Trust Fund.
- The egg excise tax is imposed at the rate of 5 cents per 30 dozen case or 11 cents per hundred pounds of liquid eggs. All revenues from this tax are deposited into the Virginia Egg Fund.
- The peanut excise tax is imposed at the rate of 15 cents per 100 pounds. All revenues from the tax are deposited into the Peanut Fund.
- The soybean excise tax is imposed at the rate of one-half of one percent (.005) of the net market value of assessed bushels. All revenues from the tax are deposited into the Virginia Soybean Fund.
- Beginning September 1, 2004, cigarette tax revenue is deposited into the Virginia Health Care Fund. Previously all cigarette tax revenue was deposited to the General Fund.
- Effective, March 1, 2005, the new tobacco products tax was imposed at a rate of 10 percent. In general, the tax is imposed on the sales price charged by the wholesale dealer. Effective January 1, 2006 the tax rate will be 10 percent of the purchase price paid by the wholesale dealer.
- The aircraft sales and use tax is imposed at a rate of two percent of the sales price.

### Table 4.2, continued

Miscellaneous Tax Collections - Special Funds Fiscal Years 1996-2005

Fiscal Year	Corn	Cotton	Small Grains	Forest Products	Soft Drink Excise	Litter	Sheep
1996	\$211,000	*	\$274,000	\$1,650,000	\$22,000	\$1,865,000	\$483,000
1997	263,000	*	307,000	1,707,000	31,000	4,621,000	463,000
1998	210,000	112,000	308,000	1,921,000	183,000	808,000	27,000
1999	199,000	114,000	201,000	1,805,000	125,000	820,000	27,000
2000	176,000	100,000	162,000	1,906,000	110,000	770,000	25,000
2001	275,000	140,000	131,000	1,711,000	138,000	743,000	23,000
2002	275,000	152,000	135,000	1,619,000	102,000	743,000	20,000
2003	173,000	75,000	155,000	1,582,000	127,000	718,000	16,000
2004	263,000	91,000	102,000	1,661,000	210,000	792,000	11,000
2005	306,000	121,000	136,000	1,715,000	202,000	1,254,000	12,000

- The corn assessment is imposed at the rate of 1 cent per bushel. All revenues from the tax are deposited into the Virginia Corn Fund.
- The cotton assessment is imposed at the rate of 85 cents per bale. All revenues from the tax are deposited into the Virginia Cotton Fund. Assessment initially imposed July 1, 1997.
- The small grains assessment is imposed at the rate of one-half of one percent (.005) of the net selling price per bushel. All revenues from the tax are deposited into the Virginia Small Grains Fund.
- The forest products tax is imposed at different rates based on the type of product. Revenues from the tax are deposited into the Reforestation of Timberlands State Fund and the Protection and Development of Forest Resources State Fund.
- The soft drink excise tax is imposed on wholesalers or distributors of carbonated soft drinks on a sliding scale based on gross receipts. Revenues from the tax are deposited into the Litter Control and Recycling Fund.
- The litter tax is imposed on manufacturers, wholesalers, distributors and retailers of certain enumerated products at the rate \$25 per establishment. Revenues from the tax are deposited into the Litter Control and Recycling Fund.
- The sheep assessment is imposed at the rate of 50 cents per head. All revenues from the tax are deposited into the Virginia Sheep Industry Promotion and Development Fund.

Table 4.3

Bank Franchise Tax Assessment Statement
Fiscal Year 2005

	Counties	Cities	Total
Total equity capital value based on capital,			
surplus, and undivided profits	\$15,984,793,051	\$133,734,526,478	\$149,719,319,529
Addition for Reserve for loan losses	616,703,517	2,849,593,985	3,466,297,502
Other additions	92,501	460,000	552,501
a. U.S. obligations	531,871,884	2,391,720,478	2,923,592,362
b. Retained earnings and surplus of			
subsidiaries included in gross capital	3,400,421,127	37,254,823,285	40,655,244,412
c. Goodwill	169,539,771	23,181,246,008	23,350,785,779
d.Other deductions (total)	1,695,930	9,692,633,738	9,694,329,668
Capital before Virginia Modifications	12,498,060,357	64,064,466,761	76,562,527,119
Capital attributable to Virginia	3,348,462,510	5,592,498,978	8,940,961,488
Deductions of assessed value of real estate			
otherwise taxed in this state	705,816,571	1,426,762,683	2,132,579,254
Deductions of book value of tangible personal			
property otherwise taxed in this state	331,807	367,076,894	367,408,701
Net taxable capital	\$2,642,314,132	\$3,798,659,401	\$6,440,973,533
Total Tax Assessment	\$26,359,985	\$37,811,330	\$64,171,315
Local Tax Credit (Local Tax Assessment)	21,087,988	30,249,064	51,337,052
State Tax Credit:	5,271,997	7,562,266	12,834,263
Neighborhood Assistance Act Credit	7,758	148,231	155,989
Enterprise Zone Credit	0	16,410	16,410
Major Business Facility Job Tax Credit	0	48,500	48,500
Historic Rehabilitation Tax Credit	40,116	2,356,342	2,396,458
Credit for Employers of Disabled Individuals	0	0	0
Worker Retraining Credit	0	0	0
Low Income Housing Credit	0	0	0
Total State Tax Assessment	\$5,224,123	\$4,992,783	\$10,216,906

Table 4.4

Bank Franchise Tax Net Revenue Collections Fiscal Years 2001-2005

Fiscal Year	State Taxes
2001	\$4,624,000
2002	10,206,000
2003	9,250,000
2004	10,324,000
2005	10,217,000

Table 4.5Recordation Tax and Deeds of Conveyance Revenue Collections

	Fiscal Year				
County	2001	2002	2003	2004	2005
Accomack	\$334,605	\$465,717	\$542,888	\$799,275	\$1,554,317
Albemarle	2,282,723	2,882,692	3,668,731	4,334,315	6,902,315
Alleghany	110,263	136,343	150,352	154,026	257,112
Amelia	113,284	154,606	182,613	270,853	501,122
Amherst	357,296	342,148	396,742	438,541	717,846
Appomattox	100,976	126,831	151,309	194,428	312,985
Arlington	6,471,855	8,421,107	13,323,438	13,496,924	26,699,346
Augusta	914,599	1,092,390	1,286,752	1,669,229	2,525,341
Bath	74,728	174,144	164,324	168,544	298,696
Bedford	1,137,961	1,435,654	1,820,595	1,960,204	3,301,061
Bland	45,644	41,316	41,339	49,803	94,230
Botetourt	526,219	717,818	774,741	930,387	1,202,955
Brunswick	127,971	128,617	188,227	162,789	267,861
Buchanan	57,552	77,902	97,495	278,354	226,291
Buckingham	90,695	117,197	141,965	157,247	305,056
Campbell	526,870	580,379	654,302	783,829	1,221,861
Caroline	224,625	363,501	496,333	854,542	2,034,471
Carroll	255,830	285,473	286,528	331,048	501,676
Charles City	69,159	101,689	111,899	105,136	191,092
Charlotte	74,371	116,771	105,503	121,622	207,253
Chesterfield	5,484,974	8,022,459	9,273,565	11,106,651	17,353,528
Clarke	313,246	438,812	592,350	663,072	1,170,067
Craig	40,466	54,141	56,576	63,722	99,982
Culpeper	745,821	952,949	1,347,987	1,896,603	4,348,671
Cumberland	94,165	83,538	103,311	123,484	204,822
Dickenson	49,623	52,312	217,334	164,938	106,406
Dinwiddie	230,244	291,225	331,908	464,095	649,535
Essex	101,241	135,855	156,699	203,445	452,846
Fairfax	40,706,671	52,110,154	72,922,811	81,212,627	132,988,677
Fauguier	1,722,246	2,633,594	3,371,867	4,176,782	7,456,378
Floyd	135,422	167,157	204,928	199,611	315,243
Fluvanna	415,765	584,528	893,181	1,038,705	1,479,063
Franklin	848,461	1,164,748	1,416,812	1,681,894	3,155,653
Frederick	1,302,530	1,792,655	2,464,320	3,221,459	6,738,551
Giles	114,651	149,919	157,963	230,594	353,165
Gloucester	467,701	611,167	823,063	899,929	1,493,344
Goochland	595,468	796,046	906,819	1,149,640	1,704,858
Grayson	144,297	190,804	179,815	233,024	348,974
Greene	271,451	331,636	398,951	539,924	810,747
Greensville	99,213	57,655	79,230	122,190	107,512
Halifax	327,494	399,523	452,217	438,340	528,958
Hanover	2,160,294	2,944,757	3,336,005	3,579,800	5,329,972
Henrico			10,314,644		
	6,733,644	7,355,749		11,107,091	17,262,977
Henry	359,680	417,904	460,290	559,460	724,062
Highland	31,040	50,660	56,798	44,279	109,907
Isle of Wight	516,740	700,661	873,689	1,236,683	2,118,265
James City	1,774,157	2,315,157	3,051,510	3,502,283	5,696,451
King and Queen	57,551	75,986	108,674	145,651	260,547
King George	251,113	407,454	623,651	865,595	1,877,417
King William	183,340	234,351	286,491	318,317	826,499

Table 4.5, continued

## Recordation Tax and Deeds of Conveyance Revenue Collections

Lancaster         280,974         330,917         461,494         493,437         924,312           Lee         100,740         139,683         133,515         127,196         175,705           Loudoun         14,516,313         16,600,940         23,973,773         30,073,663         53,487,503           Louisa         489,960         615,625         756,633         1,221,951         2,180,551           Lunenburg         102,260         89,927         109,456         162,640         216,996           Madison         142,232         185,780         240,545         312,458         594,066           Mathews         173,254         171,614         285,266         252,805         430,785           Mckleinburg         319,221         499,097         596,284         603,394         911,023           Mortgomery         1,150,978         1,343,824         1,668,17         1,785,500         2,715,497           Nelson         314,956         400,635         487,255         629,208         1,158,597           New Kent         287,944         466,931         508,344         587,648         976,034           Northampton         250,431         305,266         408,910         641,349		Fiscal Year	Fiscal Year	Fiscal Year	Fiscal Year	Fiscal Year
Lee         100,740         139,683         133,515         127,196         175,705           Loudoun         14,516,313         16,600,940         23,973,773         30,073,663         53,487,503           Lunenburg         102,260         89,927         109,456         162,640         216,906           Madison         142,232         185,780         240,545         312,458         594,066           Mathews         173,254         171,614         285,266         252,805         430,785           Mecklenburg         319,221         409,097         596,284         603,394         911,023           Middlesex         202,629         268,870         321,935         375,410         656,436           Mortsomery         1,150,978         1,343,824         1,668,517         1,785,500         2,715,497           New Kent         287,944         460,931         508,340         587,648         976,093           Northamberland         251,639         323,027         473,972         549,254         938,190           Nottoway         96,090         95,623         143,468         144,344         200,988           Page         214,301         259,262         266,157         356,589         716,	County	2001	2002	2003	2004	2005
Loudoun         14,516,313         16,600,940         23,973,773         30,073,663         53,487,503           Louisa         489,960         615,625         756,633         1,221,951         2,180,551           Louisa         489,960         615,625         756,633         1,221,951         2,180,551           Madison         142,232         185,780         240,545         312,458         594,066           Mathews         173,254         171,614         285,266         252,805         430,785           Middleacx         202,629         268,870         321,936         375,410         656,436           Montgomery         1,150,978         1,343,824         1,668,517         1,785,500         2,715,497           Nelson         314,956         400,635         487,255         629,208         1,155,979           New Kent         287,944         466,931         508,340         587,648         976,034           Northampton         250,431         305,266         408,910         641,349         1,404,884           Northampton         250,433         305,266         408,910         641,349         1,404,884           Northampton         250,433         305,266         408,910         641,349 <td>Lancaster</td> <td>280,974</td> <td>330,917</td> <td>461,494</td> <td>493,437</td> <td>924,312</td>	Lancaster	280,974	330,917	461,494	493,437	924,312
Louisa         489,960         615,625         756,633         1,221,951         2,180,551           Lunenburg         102,260         89,927         109,456         162,640         216,966           Mathews         142,232         185,780         240,545         312,458         594,066           Mathews         173,254         171,614         285,266         252,805         430,785           Mcklenburg         319,221         409,097         596,284         603,394         911,023           Middlesex         202,629         268,870         321,936         375,410         656,436           Mortgomery         1,150,978         1,343,824         1,668,517         1,788,500         2,715,497           Nelson         314,956         400,635         487,255         629,208         1,158,597           New Kent         287,944         460,931         508,340         587,648         976,034           Northumberland         251,639         323,027         473,972         549,254         938,190           Notroway         96,090         95,623         143,468         144,334         200,989           Orange         214,301         259,262         256,157         356,589         716,227 <td>Lee</td> <td>100,740</td> <td>139,683</td> <td>133,515</td> <td>127,196</td> <td>175,705</td>	Lee	100,740	139,683	133,515	127,196	175,705
Lunenburg         102,260         89,927         109,456         162,640         216,906           Madison         142,232         185,780         240,545         312,458         594,066           Mathews         173,254         171,614         285,266         252,805         430,785           Mccklenburg         319,221         409,097         596,284         603,394         911,023           Middlesex         202,629         268,870         321,936         375,410         656,436           Montgomery         1,150,978         1,343,824         1,668,517         1,785,500         2,715,497           Nelson         314,956         400,635         487,255         629,208         1,158,597           New Kent         287,944         466,931         508,340         587,648         976,034           Northampton         250,431         305,266         408,910         641,349         1,404           Nortoway         96,090         95,623         143,468         144,344         200,980           Orange         484,400         673,640         927,298         1,116,060         2,335,759           Patrick         136,691         144,682         188,768         203,675         310,813	Loudoun	14,516,313	16,600,940	23,973,773	30,073,663	53,487,503
Madison         142,232         185,780         240,545         312,458         594,066           Mathews         173,254         171,614         285,266         252,805         430,785           Mecklenburg         319,221         409,097         596,284         603,394         911,023           Middlesex         202,629         268,870         321,936         375,410         656,436           Montgomery         1,150,978         1,343,824         1,668,517         1,785,500         2,715,497           Nelson         314,956         400,635         487,255         629,208         1,158,597           New Kent         287,944         466,931         508,340         587,648         976,034           Northampton         250,431         305,266         408,910         641,349         1,404,884           Northaway         96,090         95,623         143,468         144,344         200,980           Orange         484,400         673,640         927,298         1,116,060         2,335,759           Page         214,301         259,262         256,157         356,580         716,227           Patrick         136,691         144,682         188,768         203,675         310,813	Louisa	489,960	615,625	756,633	1,221,951	2,180,551
Mathews         173,254         171,614         285,266         252,805         430,785           Mccklenburg         319,221         409,097         596,284         603,394         911,023           Middlesex         202,629         268,870         321,936         375,410         656,436           Montgomery         1,150,978         1,343,824         1,666,517         1,785,500         2,715,497           Nelson         314,956         400,635         487,255         629,208         1,158,597           New Kent         287,944         466,931         508,340         547,648         976,034           Northampton         250,431         305,266         408,910         641,349         1,404,884           Northumberland         251,639         323,027         473,972         549,254         938,190           Nottoway         96,090         95,623         143,468         144,344         200,980           Orange         484,400         673,640         927,298         1,116,060         2,335,759           Page         214,301         259,262         256,157         356,580         716,227           Patrick         136,691         144,682         188,768         203,675         310,81	Lunenburg	102,260	89,927	109,456	162,640	216,906
Mecklenburg         319,221         409,097         596,284         603,394         911,023           Middlesex         202,629         268,870         321,936         375,410         656,436           Montgomery         1,150,978         1,343,824         1,668,517         1,785,500         2,715,497           Nelson         314,956         400,635         487,255         629,208         1,158,597           New Kent         287,944         466,931         508,340         587,648         976,034           Northampton         250,431         305,266         408,910         641,349         1,404,884           Nottoway         96,090         95,623         143,468         144,344         200,980           Orange         484,400         673,640         927,298         1,116,060         2,335,759           Page         214,301         259,262         256,157         356,580         716,221           Patrick         136,691         144,882         188,768         203,675         10,214           Pow hatan         420,771         618,626         804,797         924,600         1,510,906           Prince Edward         128,344         188,332         226,405         266,825         467,	Madison	142,232	185,780	240,545	312,458	594,066
Middlesex         202,629         268,870         321,936         375,410         656,436           Montgomery         1,150,978         1,343,824         1,668,517         1,785,500         2,715,497           Nelson         314,956         400,635         487,255         629,208         1,158,597           New Kent         287,944         466,931         508,340         587,648         976,034           Northampton         250,431         305,266         408,910         641,349         1,404,884           Northumberland         251,639         323,027         473,972         549,254         938,190           Nottow ay         96,090         95,623         143,468         144,344         200,980           Orange         484,400         673,640         927,298         1,116,600         2,335,759           Page         214,301         259,262         256,157         356,580         716,227           Patrick         136,691         144,682         188,768         203,675         310,813           Pittstylvania         537,952         643,965         580,824         653,578         1,071,415           Pow hatan         420,771         618,626         804,797         924,609 <th< td=""><td>Mathews</td><td>173,254</td><td>171,614</td><td>285,266</td><td>252,805</td><td>430,785</td></th<>	Mathews	173,254	171,614	285,266	252,805	430,785
Montgomery         1,150,978         1,343,824         1,668,517         1,785,500         2,711,497           Nelson         314,956         400,635         487,255         629,208         1,158,597           New Kent         287,944         466,931         508,340         587,648         976,034           Northampton         250,431         305,266         408,910         641,349         1,404,884           Northumberland         251,639         332,027         473,972         549,254         938,190           Nottoway         96,090         95,623         143,468         144,344         200,980           Orange         484,400         673,640         927,298         1,116,060         2,335,759           Page         214,301         259,262         256,157         356,580         716,227           Patrick         136,691         144,682         188,768         203,675         310,813           Pittseylvania         537,952         643,965         580,824         653,578         1,071,415           Powh atan         420,771         618,626         804,797         924,609         1,510,906           Prince Edward         128,344         188,332         226,405         266,825	Mecklenburg	319,221	409,097	596,284	603,394	911,023
Nelson         314,956         400,635         487,255         629,208         1,158,597           New Kent         287,944         466,931         508,340         587,648         976,034           Northampton         250,431         305,266         408,910         641,349         1,404,884           Northumberland         251,639         332,027         473,972         549,254         938,190           Nottoway         96,090         95,623         143,468         144,344         200,980           Orange         484,400         673,640         927,298         1,116,060         2,335,759           Page         214,301         259,262         256,157         356,580         716,227           Patrick         136,691         144,682         188,768         203,675         310,813           Pittick Junia         537,952         643,965         580,824         653,578         1,071,413           Pow hatan         420,771         618,626         804,797         924,609         1,510,906           Prince George         476,803         488,117         547,593         568,044         970,913           Prince William         10,791,718         16,677,054         24,375,828         27,862,112	Middlesex	202,629	268,870	321,936	375,410	656,436
New Kent         287,944         466,931         508,340         587,648         970,034           Northampton         250,431         305,266         408,910         641,349         1,404,884           Northumberland         251,639         323,027         473,972         549,254         938,190           Nottoway         96,090         95,623         143,468         144,344         200,980           Orange         484,400         673,640         927,298         1,116,060         2,335,759           Page         214,301         259,262         256,157         356,580         716,227           Patrick         136,691         144,682         188,768         203,675         310,813           Pittsylvania         537,952         643,965         580,824         653,578         1,071,415           Powhatan         420,771         618,626         804,797         924,609         1,510,906           Prince Edward         128,344         188,332         226,405         266,825         467,292           Prince George         476,803         488,117         547,593         568,044         970,913           Prince William         10,791,718         16,677,054         24,375,828         27,862,112 <td>Montgomery</td> <td>1,150,978</td> <td>1,343,824</td> <td>1,668,517</td> <td>1,785,500</td> <td>2,715,497</td>	Montgomery	1,150,978	1,343,824	1,668,517	1,785,500	2,715,497
Northampton         250,431         305,266         408,910         641,349         1,404,884           Northumberland         251,639         323,027         473,972         549,254         938,190           Nottoway         96,090         95,623         143,468         144,344         200,980           Orange         484,400         673,640         927,298         1,116,060         2,335,759           Page         214,301         259,262         256,157         356,580         716,227           Patrick         136,691         144,682         188,768         203,675         310,813           Pittsylvania         537,952         643,965         580,824         653,578         1,071,415           Powhatan         420,771         618,626         804,797         924,609         715,10,906           Prince Edward         128,344         188,332         226,405         266,825         467,292           Prince George         476,803         488,117         547,593         568,044         970,913           Prince William         10,791,718         16,677,054         24,375,828         27,862,112         54,689,368           Pulaski         345,725         372,173         457,896         550,886	Nelson	314,956	400,635	487,255	629,208	1,158,597
Northumberland         251,639         323,027         473,972         549,254         938,190           Nottoway         96,090         95,623         143,468         144,344         200,980           Orange         484,400         673,640         927,298         1,116,060         2,335,759           Page         214,301         259,262         256,157         356,580         716,227           Patrick         136,691         144,682         188,768         203,675         310,813           Pittsylvania         537,952         643,965         580,824         653,578         1,071,415           Pow hatan         420,771         618,626         804,797         924,609         1,510,906           Prince George         476,803         488,117         547,593         568,044         970,913           Prince George         476,803         488,117         547,593         568,044         970,913           Prince William         10,791,718         16,677,054         24,375,828         27,862,112         54,689,368           Pulaski         345,725         372,173         457,896         550,886         778,657           Rappah an nock         160,740         241,721         271,801         347,52	New Kent	287,944	466,931	508,340	587,648	976,034
Nottoway         96,090         95,623         143,468         144,344         200,980           Orange         484,400         673,640         927,298         1,116,060         2,335,759           Page         214,301         259,262         256,157         356,580         716,227           Patrick         136,691         144,682         188,768         203,675         310,813           Pittsylvania         537,952         643,965         580,824         653,578         1,071,415           Pow hatan         420,771         618,626         804,797         924,609         1,510,906           Prince Edward         128,344         188,332         226,405         266,825         467,292           Prince George         476,803         488,117         547,593         568,044         970,913           Prince William         10,791,718         16,677,054         24,375,828         27,862,112         54,689,368           Pulaski         345,725         372,173         457,896         550,886         78,657           Rappahannock         160,740         241,721         271,801         347,520         617,042           Richmond         66,412         80,013         82,689         111,705	N orth ampton	250,431	305,266	408,910	641,349	1,404,884
Orange         484,400         673,640         927,298         1,110,060         2,335,759           Page         214,301         259,262         256,157         356,580         716,227           Patrick         136,691         144,682         188,768         203,675         310,813           Pittsylvania         537,952         643,965         580,824         653,578         1,071,415           Pow hatan         420,771         618,626         804,797         924,609         1,510,906           Prince Edward         128,344         188,332         226,405         266,825         467,292           Prince George         476,803         488,117         547,593         568,044         970,913           Prince William         10,791,718         16,677,054         24,375,828         27,862,112         54,689,368           Pulaski         345,725         372,173         457,896         550,886         778,657           Rappah annock         160,740         241,721         271,801         347,520         617,042           Richmond         66,412         80,013         82,689         111,705         187,578           Roanoke         1,599,558         1,864,897         2,300,249         2,534,291	Northumberland	251,639	323,027	473,972	549,254	938,190
Page         214,301         259,262         256,157         356,580         716,227           Patrick         136,691         144,682         188,768         203,675         310,813           Pittsylvania         537,952         643,965         580,824         653,578         1,071,415           Pow hatan         420,771         618,626         804,797         924,609         1,510,906           Prince Edward         128,344         188,332         226,405         266,825         467,292           Prince George         476,803         488,117         547,593         568,044         970,913           Prince William         10,791,718         16,677,054         24,375,828         27,862,112         54,689,368           Pulaski         345,725         372,173         457,896         550,886         778,657           Rappahannock         160,740         241,721         271,801         347,520         617,042           Richmond         66,412         80,013         82,689         111,705         187,578           Roanoke         1,599,558         1,864,897         2,300,249         2,534,291         3,477,445           Rockbridge         288,625         434,810         445,247         441,12	N ottow ay	96,090	95,623	143,468	144,344	200,980
Patrick         136,691         144,682         188,768         203,675         310,813           Pittsylvania         537,952         643,965         580,824         653,578         1,071,415           Pow hatan         420,771         618,626         804,797         924,609         1,510,906           Prince Edward         128,344         188,332         226,405         266,825         467,292           Prince George         476,803         488,117         547,593         568,044         970,913           Prince William         10,791,718         16,677,054         24,375,828         27,862,112         54,689,368           Pulaski         345,725         372,173         457,896         550,886         778,657           Rappahannock         160,740         241,721         271,801         347,520         617,042           Richmond         66,412         80,013         82,689         111,705         187,578           Roanoke         1,599,558         1,864,897         2,300,249         2,534,291         3,477,445           Rockingham         1,078,538         1,347,079         1,553,929         1,849,612         2,942,484           Russell         139,914         172,412         200,143	Orange	484,400	673,640	927,298	1,116,060	2,335,759
Pittsylvania         537,952         643,965         580,824         653,578         1,071,415           Pow hatan         420,771         618,626         804,797         924,609         1,510,906           Prince Edward         128,344         188,332         226,405         266,825         467,292           Prince George         476,803         488,117         547,593         568,044         970,913           Prince William         10,791,718         16,677,054         24,375,828         27,862,112         54,689,368           Pulaski         345,725         372,173         457,896         550,886         778,657           Rappahannock         160,740         241,721         271,801         347,520         617,042           Richmond         66,412         80,013         82,689         111,705         187,578           Roanoke         1,599,558         1,864,897         2,300,249         2,534,291         3,477,445           Rockbridge         288,625         434,810         445,247         441,123         833,165           Rockingham         1,078,538         1,347,079         1,553,929         1,849,612         2,942,484           Russell         139,914         172,412         200,143	Page	214,301	259,262	256,157	356,580	716,227
Pow hatan         420,771         618,626         804,797         924,609         1,510,906           Prince Edward         128,344         188,332         226,405         266,825         467,292           Prince George         476,803         488,117         547,593         568,044         970,913           Prince William         10,791,718         16,677,054         24,375,828         27,862,112         54,689,368           Pulaski         345,725         372,173         457,896         550,886         778,657           Rappahannock         160,740         241,721         271,801         347,520         617,042           Richmond         66,412         80,013         82,689         111,705         187,578           Roanoke         1,599,558         1,864,897         2,300,249         2,534,291         3,477,445           Rockbridge         288,625         434,810         445,247         441,123         833,165           Rockingham         1,078,538         1,347,079         1,553,929         1,849,612         2,942,484           Russell         139,914         172,412         200,143         247,260         274,993           Scott         124,955         168,327         134,801 <td< td=""><td>Patrick</td><td>136,691</td><td>144,682</td><td>188,768</td><td>203,675</td><td>310,813</td></td<>	Patrick	136,691	144,682	188,768	203,675	310,813
Prince Edward         128,344         188,332         226,405         266,825         467,292           Prince George         476,803         488,117         547,593         568,044         970,913           Prince William         10,791,718         16,677,054         24,375,828         27,862,112         54,689,368           Pulaski         345,725         372,173         457,896         550,886         778,657           Rappahannock         160,740         241,721         271,801         347,520         617,042           Rich mord         66,412         80,013         82,689         111,705         187,578           Roanoke         1,559,558         1,864,897         2,300,249         2,534,291         3,477,445           Rockbridge         288,625         434,810         445,247         441,123         833,165           Rockingham         1,078,538         1,347,079         1,553,929         1,849,612         2,942,484           Russell         139,914         172,412         200,143         247,260         274,993           Scott         124,955         168,327         134,801         168,716         225,207           Shenandoah         518,181         680,828         885,334 <td< td=""><td>Pittsylvania</td><td>537,952</td><td>643,965</td><td>580,824</td><td>653,578</td><td>1,071,415</td></td<>	Pittsylvania	537,952	643,965	580,824	653,578	1,071,415
Prince George         476,803         488,117         547,593         568,044         970,913           Prince William         10,791,718         16,677,054         24,375,828         27,862,112         54,689,368           Pulaski         345,725         372,173         457,896         550,886         778,657           Rappahannock         160,740         241,721         271,801         347,520         617,042           Richmond         66,412         80,013         82,689         111,705         187,578           Roanoke         1,599,558         1,864,897         2,300,249         2,534,291         3,477,445           Rockbridge         288,625         434,810         445,247         441,123         833,165           Rockbridge         288,625         434,810         445,247         441,123         833,165           Rockbridge         139,914         172,412         200,143         247,260         274,993           Scott         124,955         168,327         134,801         168,716         225,207           Shenandoah         518,181         680,828         885,334         1,069,102         2,340,319           Smyth         218,491         265,482         229,449         269,871 <td>P ow h atan</td> <td>420,771</td> <td>618,626</td> <td>804,797</td> <td>924,609</td> <td>1,510,906</td>	P ow h atan	420,771	618,626	804,797	924,609	1,510,906
Prince William         10,791,718         16,677,054         24,375,828         27,862,112         54,689,368           Pulaski         345,725         372,173         457,896         550,886         778,657           Rappahannock         160,740         241,721         271,801         347,520         617,042           Richmond         66,412         80,013         82,689         111,705         187,578           Roanoke         1,599,558         1,864,897         2,300,249         2,534,291         3,477,445           Rockbridge         28,625         434,810         445,247         441,123         833,165           Rockingham         1,078,538         1,347,079         1,553,929         1,849,612         2,942,484           Russell         139,914         172,412         200,143         247,260         274,993           Scott         124,955         168,327         134,801         168,716         225,207           Shenandoah         518,181         680,828         885,334         1,069,102         2,340,319           Smyth         218,491         265,482         229,449         269,871         372,593           Southampton         156,422         196,124         227,862         253,789	Prince Edward	128,344	188,332	226,405	266,825	467,292
Pulaski         345,725         372,173         457,896         550,886         778,657           Rappahannock         160,740         241,721         271,801         347,520         617,042           Richmond         66,412         80,013         82,689         111,705         187,578           Roanoke         1,599,558         1,864,897         2,300,249         2,534,291         3,477,445           Rockbridge         288,625         434,810         445,247         441,123         833,165           Rockingham         1,078,538         1,347,079         1,553,929         1,849,612         2,942,484           Russell         139,914         172,412         200,143         247,260         274,993           Scott         124,955         168,327         134,801         168,716         225,207           Shenandoah         518,181         680,828         885,334         1,069,102         2,340,319           Smyth         218,491         265,482         229,449         269,871         372,593           Southampton         156,422         196,124         227,862         253,789         452,554           Spotsylvania         2,463,629         3,746,826         4,931,006         6,620,181	Prince George	476,803	488,117	547,593	568,044	970,913
Rappahannock         160,740         241,721         271,801         347,520         617,042           Richmond         66,412         80,013         82,689         111,705         187,578           Roanoke         1,599,558         1,864,897         2,300,249         2,534,291         3,477,445           Rockbridge         288,625         434,810         445,247         441,123         833,165           Rockingham         1,078,538         1,347,079         1,553,929         1,849,612         2,942,484           Russell         139,914         172,412         200,143         247,260         274,993           Scott         124,955         168,327         134,801         168,716         225,207           Shenandoah         518,181         680,828         885,334         1,069,102         2,340,319           Smyth         218,491         265,482         229,449         269,871         372,593           Southampton         156,422         196,124         227,862         253,789         452,554           Spotsylvania         2,463,629         3,746,826         4,931,006         6,620,181         12,378,924           Surry         65,292         77,404         121,068         120,939	Prince William	10,791,718	16,677,054	24,375,828	27,862,112	54,689,368
Richmond         66,412         80,013         82,689         111,705         187,578           Roanoke         1,599,558         1,864,897         2,300,249         2,534,291         3,477,445           Rockbridge         288,625         434,810         445,247         441,123         833,165           Rockingham         1,078,538         1,347,079         1,553,929         1,849,612         2,942,484           Russell         139,914         172,412         200,143         247,260         274,993           Scott         124,955         168,327         134,801         168,716         225,207           Shenandoah         518,181         680,828         885,334         1,069,102         2,340,319           Smyth         218,491         265,482         229,449         269,871         372,593           Southampton         156,422         196,124         227,862         253,789         452,554           Spotsylvania         2,463,629         3,746,826         4,931,006         6,620,181         12,378,924           Stafford         2,852,312         3,957,260         6,292,812         7,402,597         13,592,240           Surry         65,292         77,404         121,068         120,939 </td <td>Pulaski</td> <td>345,725</td> <td>372,173</td> <td>457,896</td> <td>550,886</td> <td>778,657</td>	Pulaski	345,725	372,173	457,896	550,886	778,657
Roanoke         1,599,558         1,864,897         2,300,249         2,534,291         3,477,445           Rockbridge         288,625         434,810         445,247         441,123         833,165           Rockingham         1,078,538         1,347,079         1,553,929         1,849,612         2,942,484           Russell         139,914         172,412         200,143         247,260         274,993           Scott         124,955         168,327         134,801         168,716         225,207           Shenandoah         518,181         680,828         885,334         1,069,102         2,340,319           Smyth         218,491         265,482         229,449         269,871         372,593           Southampton         156,422         196,124         227,862         253,789         452,554           Spotsylvania         2,463,629         3,746,826         4,931,006         6,620,181         12,378,924           Stafford         2,852,312         3,957,260         6,292,812         7,402,597         13,592,240           Surry         65,292         77,404         121,068         120,939         220,415           Sussex         87,527         98,412         104,720         155,143 <td>Rappahannock</td> <td>160,740</td> <td>241,721</td> <td>271,801</td> <td>347,520</td> <td>617,042</td>	Rappahannock	160,740	241,721	271,801	347,520	617,042
Rockbridge         288,625         434,810         445,247         441,123         833,165           Rockingham         1,078,538         1,347,079         1,553,929         1,849,612         2,942,484           Russell         139,914         172,412         200,143         247,260         274,993           Scott         124,955         168,327         134,801         168,716         225,207           Shenandoah         518,181         680,828         885,334         1,069,102         2,340,319           Smyth         218,491         265,482         229,449         269,871         372,593           Southampton         156,422         196,124         227,862         253,789         452,554           Spotsylvania         2,463,629         3,746,826         4,931,006         6,620,181         12,378,924           Stafford         2,852,312         3,957,260         6,292,812         7,402,597         13,592,240           Surry         65,292         77,404         121,068         120,939         220,415           Sussex         87,527         98,412         104,720         155,143         137,662           Tazewell         281,542         374,106         349,657         487,972	Richmond	66,412	80,013	82,689	111,705	187,578
Rockingham         1,078,538         1,347,079         1,553,929         1,849,612         2,942,484           Russell         139,914         172,412         200,143         247,260         274,993           Scott         124,955         168,327         134,801         168,716         225,207           Shenandoah         518,181         680,828         885,334         1,069,102         2,340,319           Smyth         218,491         265,482         229,449         269,871         372,593           Southampton         156,422         196,124         227,862         253,789         452,554           Spotsylvania         2,463,629         3,746,826         4,931,006         6,620,181         12,378,924           Stafford         2,852,312         3,957,260         6,292,812         7,402,597         13,592,240           Surry         65,292         77,404         121,068         120,939         220,415           Sussex         87,527         98,412         104,720         155,143         137,662           Tazewell         281,542         374,106         349,657         487,972         588,395           Warren         575,144         771,315         1,104,318         1,467,454	Roanoke	1,599,558	1,864,897	2,300,249	2,534,291	3,477,445
Russell         139,914         172,412         200,143         247,260         274,993           Scott         124,955         168,327         134,801         168,716         225,207           Shen andoah         518,181         680,828         885,334         1,069,102         2,340,319           Smyth         218,491         265,482         229,449         269,871         372,593           South ampton         156,422         196,124         227,862         253,789         452,554           Spotsylvania         2,463,629         3,746,826         4,931,006         6,620,181         12,378,924           Stafford         2,852,312         3,957,260         6,292,812         7,402,597         13,592,240           Surry         65,292         77,404         121,068         120,939         220,415           Sussex         87,527         98,412         104,720         155,143         137,662           Tazew ell         281,542         374,106         349,657         487,972         588,395           Warren         575,144         771,315         1,104,318         1,467,454         2,903,795           Washington         562,268         685,090         752,686         888,371 <td< td=""><td>Rockbridge</td><td>288,625</td><td>434,810</td><td>445,247</td><td>441,123</td><td>833,165</td></td<>	Rockbridge	288,625	434,810	445,247	441,123	833,165
Scott         124,955         168,327         134,801         168,716         225,207           Shen and oah         518,181         680,828         885,334         1,069,102         2,340,319           Smyth         218,491         265,482         229,449         269,871         372,593           South ampton         156,422         196,124         227,862         253,789         452,554           Spotsylvania         2,463,629         3,746,826         4,931,006         6,620,181         12,378,924           Stafford         2,852,312         3,957,260         6,292,812         7,402,597         13,592,240           Surry         65,292         77,404         121,068         120,939         220,415           Sussex         87,527         98,412         104,720         155,143         137,662           Tazewell         281,542         374,106         349,657         487,972         588,395           Warren         575,144         771,315         1,104,318         1,467,454         2,903,795           Washington         562,268         685,090         752,686         888,371         1,296,493           Westmoreland         216,254         301,822         396,851         542,757	Rockingham	1,078,538	1,347,079	1,553,929	1,849,612	2,942,484
Shen and oah         518,181         680,828         885,334         1,069,102         2,340,319           Smyth         218,491         265,482         229,449         269,871         372,593           South ampton         156,422         196,124         227,862         253,789         452,554           Spotsylvania         2,463,629         3,746,826         4,931,006         6,620,181         12,378,924           Stafford         2,852,312         3,957,260         6,292,812         7,402,597         13,592,240           Surry         65,292         77,404         121,068         120,939         220,415           Sussex         87,527         98,412         104,720         155,143         137,662           Tazewell         281,542         374,106         349,657         487,972         588,395           Warren         575,144         771,315         1,104,318         1,467,454         2,903,795           Washington         562,268         685,090         752,686         888,371         1,296,493           Wise         155,269         172,764         282,655         320,891         423,588           Wythe         265,728         346,835         297,903         386,811	Russell	139,914	172,412	200,143	247,260	274,993
Smyth         218,491         265,482         229,449         269,871         372,593           Southampton         156,422         196,124         227,862         253,789         452,554           Spotsylvania         2,463,629         3,746,826         4,931,006         6,620,181         12,378,924           Stafford         2,852,312         3,957,260         6,292,812         7,402,597         13,592,240           Surry         65,292         77,404         121,068         120,939         220,415           Sussex         87,527         98,412         104,720         155,143         137,662           Tazewell         281,542         374,106         349,657         487,972         588,395           Warren         575,144         771,315         1,104,318         1,467,454         2,903,795           Washington         562,268         685,090         752,686         888,371         1,296,493           Westmoreland         216,254         301,822         396,851         542,757         1,031,748           Wise         155,269         172,764         282,655         320,891         423,588           Wythe         265,728         346,835         297,903         386,811         663	Scott	124,955	168,327	134,801	168,716	225,207
South ampton         156,422         196,124         227,862         253,789         452,554           Spotsylvania         2,463,629         3,746,826         4,931,006         6,620,181         12,378,924           Stafford         2,852,312         3,957,260         6,292,812         7,402,597         13,592,240           Surry         65,292         77,404         121,068         120,939         220,415           Sussex         87,527         98,412         104,720         155,143         137,662           Tazewell         281,542         374,106         349,657         487,972         588,395           Warren         575,144         771,315         1,104,318         1,467,454         2,903,795           Washington         562,268         685,090         752,686         888,371         1,296,493           Westmoreland         216,254         301,822         396,851         542,757         1,031,748           Wise         155,269         172,764         282,655         320,891         423,588           Wythe         265,728         346,835         297,903         386,811         663,390           York         1,457,605         1,956,306         2,268,301         2,455,828	Shenandoah	518,181	680,828	885,334	1,069,102	2,340,319
Spotsylvania         2,463,629         3,746,826         4,931,006         6,620,181         12,378,924           Stafford         2,852,312         3,957,260         6,292,812         7,402,597         13,592,240           Surry         65,292         77,404         121,068         120,939         220,415           Sussex         87,527         98,412         104,720         155,143         137,662           Tazewell         281,542         374,106         349,657         487,972         588,395           Warren         575,144         771,315         1,104,318         1,467,454         2,903,795           Washington         562,268         685,090         752,686         888,371         1,296,493           Westmoreland         216,254         301,822         396,851         542,757         1,031,748           Wise         155,269         172,764         282,655         320,891         423,588           Wythe         265,728         346,835         297,903         386,811         663,390           York         1,457,605         1,956,306         2,268,301         2,455,828         3,692,360	Smyth	218,491	265,482	229,449	269,871	372,593
Stafford         2,852,312         3,957,260         6,292,812         7,402,597         13,592,240           Surry         65,292         77,404         121,068         120,939         220,415           Sussex         87,527         98,412         104,720         155,143         137,662           Tazewell         281,542         374,106         349,657         487,972         588,395           Warren         575,144         771,315         1,104,318         1,467,454         2,903,795           Washington         562,268         685,090         752,686         888,371         1,296,493           Westmoreland         216,254         301,822         396,851         542,757         1,031,748           Wise         155,269         172,764         282,655         320,891         423,588           Wythe         265,728         346,835         297,903         386,811         663,390           York         1,457,605         1,956,306         2,268,301         2,455,828         3,692,360	Southampton	156,422	196,124	227,862	253,789	452,554
Surry       65,292       77,404       121,068       120,939       220,415         Sussex       87,527       98,412       104,720       155,143       137,662         Tazewell       281,542       374,106       349,657       487,972       588,395         Warren       575,144       771,315       1,104,318       1,467,454       2,903,795         Washington       562,268       685,090       752,686       888,371       1,296,493         Westmoreland       216,254       301,822       396,851       542,757       1,031,748         Wise       155,269       172,764       282,655       320,891       423,588         Wythe       265,728       346,835       297,903       386,811       663,390         York       1,457,605       1,956,306       2,268,301       2,455,828       3,692,360	Spotsylvania	2,463,629	3,746,826	4,931,006	6,620,181	12,378,924
Sussex     87,527     98,412     104,720     155,143     137,662       Tazewell     281,542     374,106     349,657     487,972     588,395       Warren     575,144     771,315     1,104,318     1,467,454     2,903,795       Washington     562,268     685,090     752,686     888,371     1,296,493       Westmoreland     216,254     301,822     396,851     542,757     1,031,748       Wise     155,269     172,764     282,655     320,891     423,588       Wythe     265,728     346,835     297,903     386,811     663,390       York     1,457,605     1,956,306     2,268,301     2,455,828     3,692,360	Stafford	2,852,312	3,957,260	6,292,812	7,402,597	13,592,240
Tazewell         281,542         374,106         349,657         487,972         588,395           Warren         575,144         771,315         1,104,318         1,467,454         2,903,795           Washington         562,268         685,090         752,686         888,371         1,296,493           Westmoreland         216,254         301,822         396,851         542,757         1,031,748           Wise         155,269         172,764         282,655         320,891         423,588           Wythe         265,728         346,835         297,903         386,811         663,390           York         1,457,605         1,956,306         2,268,301         2,455,828         3,692,360	Surry	65,292	77,404	121,068	120,939	220,415
Warren         575,144         771,315         1,104,318         1,467,454         2,903,795           Washington         562,268         685,090         752,686         888,371         1,296,493           Westmoreland         216,254         301,822         396,851         542,757         1,031,748           Wise         155,269         172,764         282,655         320,891         423,588           Wythe         265,728         346,835         297,903         386,811         663,390           York         1,457,605         1,956,306         2,268,301         2,455,828         3,692,360	Sussex	87,527	98,412	104,720	155,143	137,662
Washington       562,268       685,090       752,686       888,371       1,296,493         Westmoreland       216,254       301,822       396,851       542,757       1,031,748         Wise       155,269       172,764       282,655       320,891       423,588         Wythe       265,728       346,835       297,903       386,811       663,390         York       1,457,605       1,956,306       2,268,301       2,455,828       3,692,360	T azew ell	281,542	374,106	349,657	487,972	588,395
Washington       562,268       685,090       752,686       888,371       1,296,493         Westmoreland       216,254       301,822       396,851       542,757       1,031,748         Wise       155,269       172,764       282,655       320,891       423,588         Wythe       265,728       346,835       297,903       386,811       663,390         York       1,457,605       1,956,306       2,268,301       2,455,828       3,692,360	Warren	575,144	771,315	1,104,318	1,467,454	2,903,795
Wise       155,269       172,764       282,655       320,891       423,588         Wythe       265,728       346,835       297,903       386,811       663,390         York       1,457,605       1,956,306       2,268,301       2,455,828       3,692,360	Washington	<u> </u>				
Wise       155,269       172,764       282,655       320,891       423,588         Wythe       265,728       346,835       297,903       386,811       663,390         York       1,457,605       1,956,306       2,268,301       2,455,828       3,692,360	_		301,822	396,851	542,757	
Wythe       265,728       346,835       297,903       386,811       663,390         York       1,457,605       1,956,306       2,268,301       2,455,828       3,692,360	Wise					
York 1,457,605 1,956,306 2,268,301 2,455,828 3,692,360	Wythe					
	York					
	Total Counties	\$125,726,672				

Table 4.5, continued

## Recordation Tax and Deeds of Conveyance Revenue Collections

	2005
	050 50:
	,359,734
Bedford 60,131 64,802 78,649 91,071	151,655
Bristol 217,037 224,339 204,924 369,670	461,128
Buena Vista 49,309 54,983 73,688 88,225	107,835
Charlottesville 546,967 722,060 887,419 1,205,326 1	,765,267
Chesapeake 3,902,718 4,791,482 5,186,478 8,626,871 14	,644,819
Clifton Forge 20,165 * * *	*
Colonial Heights 255,904 326,990 359,977 517,070	543,898
Covington 57,645 32,969 52,083 46,411	86,903
Danville 372,499 431,741 514,153 496,756 1	,250,392
Emporia 42,532 70,157 60,616 46,368	97,084
Fairfax 506,971 429,346 656,220 458,839	997,974
Falls Church 250,433 345,207 365,165 512,923	593,775
Franklin 74,076 56,963 106,576 109,686	198,164
Fredericksburg 346,960 467,332 776,666 750,084 1	,871,143
Galax 61,392 60,146 100,195 76,564	114,067
Hampton 1,719,123 1,721,839 2,126,115 2,498,683 4	,674,776
Harrison burg 437,828 646,125 705,974 907,093 1	,457,742
Hopewell 172,576 223,748 257,850 251,781	448,675
Lexington 68,943 80,391 101,867 125,367	173,733
Lynchburg 799,208 976,284 1,170,115 1,399,790 1	,860,154
Manassas 252,756 370,324 465,045 2,076,548 3	,824,341
Manassas Park 151,417 102,502 168,593 701,541 1	,643,481
Martin sville 123,339 219,786 183,075 141,032	238,285
New port News 2,165,238 2,571,599 2,938,739 3,495,906 6	,366,847
Norfolk 2,303,685 3,079,164 4,011,051 4,954,547 9	,077,652
Norton 20,859 31,749 21,702 51,640	21,757
Petersburg 234,756 276,846 302,294 418,095	658,622
Poquoson 162,949 218,393 351,873 369,690	585,547
Portsmouth 984,883 1,255,973 1,384,875 1,919,699 3	,559,193
Radford 128,089 208,203 192,146 219,871	232,566
Richmond 2,954,468 3,667,895 4,697,595 5,007,091 8	,785,389
Roanoke 1,278,048 1,473,750 1,770,740 1,971,707 2	,823,527
Salem 378,135 424,339 527,918 539,463	743,876
Staunton 277,546 332,226 350,205 523,082	789,958
Suffolk 1,329,943 1,785,249 2,234,507 2,987,483 5	,556,783
Virginia Beach 8,094,324 10,611,342 12,633,081 18,194,262 29	,469,786
Waynesboro 226,763 274,298 308,760 493,692	814,971
Williamsburg 311,605 245,606 333,439 486,659	702,772
Winchester 462,604 523,540 654,548 831,109 1	,626,549
<b>Total Cities</b> \$36,894,026 \$45,850,680 \$55,901,322 \$74,308,666 \$128	,380,820
Total Counties \$125,726,672 \$163,039,290 \$222,217,944 \$257,055,541 \$443	,871,169
Aggregate         \$162,620,697         \$208,889,970         \$278,119,266         \$331,364,208         \$572	,251,989

<sup>\*</sup> Clifton Forge is no longer a city. It is included with Alleghany County.

**Table 5.1**Assessed Values, Levies Assessed, and Average Tax Rates

Tax	Real Estate	Tangible Personal	Machinery	Merchants'	Public Service	Total
Year	Taxable	Property	and Tools	Capital	Corporations	Taxable Property
Assess	ed Values					
2000	\$404,571,768,890	\$52,842,420,797	\$9,608,877,913	\$777,508,625	\$27,194,732,245	\$494,995,308,470
2001	441,708,209,690	55,202,531,447	9,670,590,005	808,208,251	26,999,337,787	534,388,877,180
2002	495,156,975,902	57,949,553,914	9,516,168,552	1,372,844,585	29,239,165,763	593,234,708,716
2003	551,789,426,873	59,935,871,109	8,881,417,919	752,463,943	27,101,230,213	648,460,410,056
2004	617,559,007,920	61,349,533,127	9,101,240,949	917,965,365	27,379,304,201	716,307,051,562
Levies	Assessed					
2000	\$4,227,289,006	\$1,790,248,453	\$204,733,619	\$10,745,692	\$237,473,474	\$6,470,490,244
2001	4,635,991,743	2,042,108,038	210,911,046	10,881,571	267,282,057	7,167,174,456
2002	5,157,043,311	2,070,088,800	197,577,788	32,693,201	270,039,113	7,727,442,214
2003	5,668,008,540	2,018,594,226	190,034,096	10,524,219	269,321,451	8,156,482,532
2004	6,242,323,030	2,055,085,826	190,227,027	11,471,158	272,797,036	8,771,904,077
Averag	e Tax Rates per \$1	100 of Assessed Val	ue			
2000	\$1.04		\$2.13	\$1.38	\$0.87	\$1.31
2001	1.05	3.70	2.18	1.35	0.99	1.34
2002	1.04	3.57	2.08	2.38	0.92	1.30
2003	1.03	3.37	2.14	1.40	0.99	1.26
2004	1.01	3.35	2.09	1.25	1.00	1.22



Table 5.2

Real Estate Fair Market Value (FMV), Fair Market

Value (Taxable), and Local Levy by Locality - Tax Year 2004

		FMV Taxable			Total Taxable		Reporting
County	FMV Land	Land	FMV Structures	Total FMV	FMV	Local Levy	Year
Accomack	\$763,570,400	\$674,496,700	\$1,162,611,500	\$1,926,181,900	\$1,837,108,200	\$11,752,215	2004
Albemarle	3,936,961,200	2,792,859,500	6,213,369,400	10,150,330,600	9,006,228,900	68,447,340	2004
Alleghany	185,069,500	143,794,400	585,912,700	770,982,200	729,707,100	4,889,038	2004
Amelia	314,860,900	252,547,840	384,244,115	699,105,015	636,791,955	3,311,318	2004
Amherst	512,542,500	395,584,400	1,047,073,300	1,559,615,800	1,442,657,700	8,800,211	2004
Appomattox	220,521,000	220,521,000	420,662,112	641,183,112	641,183,112	4,231,809	2004
Arlington	14,791,326,300	14,791,326,300	20,771,962,200	35,563,288,500	35,563,288,500	341,772,908	2004
Augusta	1,389,015,000	1,027,929,810	2,849,230,800	4,238,245,800	3,877,160,610	22,487,532	2004
Bath	182,538,000	182,538,000	294,546,800	477,084,800	477,084,800	2,385,424	2004-2005
Bedford	1,566,476,611	1,170,880,200	3,030,021,354	4,596,497,965	4,200,901,554	27,306,018	2004
Bland	152,332,000	93,539,800	160,404,000	312,736,000	253,943,800	1,752,212	2004
Botetourt	803,641,250	604,095,350	1,515,186,072	2,318,827,322	2,119,281,422	14,834,970	2004
Brunswick	270,898,200	270,898,200	383,789,615	654,687,815	654,687,815	3,928,127	2004
Buchanan	588,404,009	588,404,009	955,708,191	1,544,112,200	1,544,112,200	7,566,150	2004
Buckingham	320,481,500	320,481,500	356,821,969	677,303,469	677,303,469	3,928,360	2004
Campbell	781,674,106	635,318,453	1,760,778,800	2,542,452,906	2,396,097,253	12,459,706	2004
Caroline	505,984,602	505,984,602	836,788,100	1,342,772,702	1,342,772,702	10,106,973	2004
Carroll	732,482,500	673,309,544	1,002,499,000	1,734,981,500	1,675,808,544	9,887,270	2004
Charles City	210,644,223	210,644,223	224,781,600	435,425,823	435,425,823	3,570,484	2004
Charlotte	257,635,040	257,635,040	328,100,980	585,736,020	585,736,020	3,631,563	2004
Chesterfield	5,120,022,200	5,010,163,448	14,011,776,100	19,131,798,300	19,021,939,548	203,534,753	2004
Clarke	584,570,450	362,764,224	743,984,044	1,328,554,494	1,106,748,268	8,189,937	2004
Craig	124,737,200	124,737,200	147,978,100	272,715,300	272,715,300	17,799,921	2004
Culpeper	1,161,974,100	835,339,400	1,900,523,000	3,062,497,100	2,735,862,400	24,349,175	2004
Cumberland	187,965,920	177,013,399	308,400,696	496,366,616	485,414,095	3,689,147	2004
Dickenson	343,627,314	343,627,314	437,412,500	781,039,814	781,039,814	4,686,239	2004
Dinwiddie	452,369,768	377,805,227	911,542,300	1,363,912,068	1,289,347,527	9,856,071	2004
Essex	306,956,000	306,956,000	480,436,180	787,392,180	787,392,180	5,511,745	2004
Fairfax	46,516,322,475	46,403,865,985	98,288,424,165	144,804,746,640	144,692,290,150	1,647,773,780	2004
Fauquier	2,792,406,500	1,856,338,900	3,711,754,200	6,504,160,700	5,568,093,100	55,124,122	2004
Floyd	397,327,900	349,450,700	437,732,400	835,060,300	787,183,100	5,037,972	2004
Fluvanna	518,791,100	367,894,491	972,767,100	1,491,558,200	1,340,661,591	9,116,499	2004
Franklin	1,856,514,868	1,631,521,275	2,710,201,985	4,566,716,853	4,341,723,260	22,576,948	2004
Frederick	1,562,326,300	1,268,607,168	2,819,566,100	4,381,892,400	4,088,173,268	29,843,663	2004
Giles							
Gloucester	170,064,900 757,706,300	142,935,200 697,317,117	459,601,100 1,334,436,100	629,666,000 2,092,142,400	602,536,300 2,031,753,217	4,338,261 19,275,245	2004
						, ,	2004
Goochland	1,118,076,800 410,099,882	881,759,500	1,398,519,400	2,516,596,200	2,280,278,900	15,961,952	2004
Grayson		410,099,882	404,115,600	814,215,482 1,030,926,701	814,215,482	4,478,185 7,682,947	
Greene	380,072,902	263,782,702	650,853,799		914,636,501		2004
Greensville	169,072,550	169,072,550	240,981,600	410,054,150	410,054,150	2,418,319	2004
Halifax	715,385,260	715,385,260	1,195,279,545	1,910,664,805	1,910,664,805	7,069,463	2004
Hanover	2,891,816,600	2,891,816,600	5,227,417,900	8,119,234,500	8,119,234,500	65,732,793	2004
Henrico	5,766,957,400	5,624,875,900	16,536,497,400	22,303,454,800	22,161,373,300	208,316,909	2004
Henry	524,447,663	509,539,363	1,744,624,367	2,269,072,030	2,254,163,730	12,172,484	2004
Highland	162,967,300	162,967,300	125,408,800	288,376,100	288,376,100	1,932,119	2004
Isle of Wight	1,037,217,600	862,926,900	1,648,742,200	2,685,959,800	2,511,669,100	17,079,350	
James City	2,028,773,200	1,942,716,700	4,752,426,200	6,781,199,400	6,695,142,900	55,235,000	
King and Queen	214,882,200	214,882,200	237,193,600	452,075,800	452,075,800	2,622,040	2004
King George	418,207,800	341,515,045	815,518,300	1,233,726,100	1,157,033,345	8,909,157	2004
King William	279,414,800	225,253,000	553,258,882	832,673,682	778,511,882	6,710,490	2004

## Table 5.2, continued

Real Estate Fair Market Value (FMV), Fair Market Value (Taxable), and Local Levy by Locality - Tax Year 2004

•		FMV Taxable	D1411.04	m / 1 Press	Total Taxable		Reporting
County	FMV Land	Land	FMV Structures	Total FMV	FMV	Local Levy	Year
Lancaster	\$881,827,200	\$870,605,600	\$972,267,900	\$1,854,095,100	\$1,842,873,500	\$8,108,643	2004
Lee	221,339,408	221,339,408	487,797,130	709,136,538	709,136,538	4,609,388	2004
Loudoun	14,356,013,600	12,368,894,890	21,411,015,250	35,767,028,850	33,779,910,140	374,112,608	2004
Louisa	1,001,391,600	742,622,700	1,294,675,700	2,296,067,300	2,037,298,400	14,261,089	2004
Lunenburg	248,361,000	248,361,000	304,110,100	552,471,100	552,471,100	2,320,379	2004
Madison	440,212,300	272,604,300	547,996,300	988,208,600	820,600,600	6,236,565	2004
Mathews	265,395,100	265,395,100	445,041,410	710,436,510	710,436,510	5,612,448	2004
Mecklenburg	892,759,006	892,759,006	1,227,214,748	2,119,973,754	2,119,973,754	, ,	2004-2005
Middlesex	569,898,500	530,057,400	668,524,900	1,238,423,400	1,198,582,300	5,753,195	2004
Montgomery	1,340,504,600	1,231,638,100	3,215,611,000	4,556,115,600	4,447,249,100	29,796,569	2004
Nelson	596,819,500	451,634,680	913,026,000	1,509,845,500	1,364,660,680	9,825,557	2004
New Kent	536,658,347	495,047,247	783,026,434	1,319,684,781	1,278,073,681	9,713,360	2004
Northampton	631,513,600	606,630,900	556,081,900	1,187,595,500	1,162,712,800	7,557,633	2004
Northumberland	600,761,600	535,305,605	715,072,000	1,315,833,600	1,250,377,605	7,627,303	2004
Nottoway	182,092,073	170,837,599	364,859,729	546,951,802	535,697,328	2,892,766	2004
Orange	670,009,400	576,597,100	1,360,908,700	2,030,918,100	1,937,505,800	16,275,049	2004
Page	396,973,800	249,832,100	889,636,800	1,286,610,600	1,139,468,900	7,470,632	2004
Patrick	345,117,200	345,117,200	568,560,200	913,677,400	913,677,400	4,568,388	2004
Pittsylvania	876,610,700	712,727,600	1,837,183,300	2,713,794,000	2,549,910,900	14,024,500	2004
Powhatan	643,600,800	533,197,200	1,064,482,500	1,708,083,300	1,597,679,700	15,177,957	2004
Prince Edward	338,107,590	329,628,190	629,519,500	967,627,090	959,147,690	4,124,335	2004
Prince George	500,537,800	397,185,601	1,077,088,500	1,577,626,300	1,474,274,101	13,268,467	2004
Prince William	10,537,962,000	10,154,971,100	22,206,320,300	32,744,282,300	32,361,291,400	370,474,848	2004
Pulaski	537,843,500	428,636,400	1,329,970,400	1,867,813,900	1,758,606,800	10,903,362	2004
Rappahannock	628,227,100	293,271,501	561,293,740	1,189,520,840	854,565,241	6,152,869	2004
Richmond	192,285,530	175,559,110	313,409,325	505,694,855	488,968,435	2,640,429	2004
Roanoke	1,358,382,200	1,260,925,400	4,304,056,900	5,662,439,100	5,564,982,300	62,216,611	2004
Rockbridge	672,989,614	130,252,214	1,045,870,600	1,718,860,214	1,176,122,814	8,054,246	2004
Rockingham	1,337,157,200	1,013,157,630	2,851,706,700	4,188,863,900	3,864,864,330	27,440,537	2004
Russell	347,281,139	269,887,854	601,089,581	948,370,720	870,977,435	5,225,907	2004
Scott	350,626,200	350,626,200	552,381,000	903,007,200	903,007,200	6,235,362	2004
Shenandoah	844,227,600	677,314,500	1,660,687,400	2,504,915,000	2,338,001,900	15,898,413	2004
Smyth	361,006,800	304,816,221	832,560,600	1,193,567,400	1,137,376,821	7,163,638	2004
Southampton	387,544,400	387,544,400	481,148,600	868,693,000	868,693,000	5,820,243	2004
Spotsylvania	2,713,239,000	2,453,954,800	5,691,517,100	8,404,756,100	8,145,471,900	70,051,049	2004
Stafford				9,211,123,100	8,920,629,666	86,530,108	2004
	2,995,225,600	2,704,732,166	6,215,897,500	, , ,			2004
Surry	247,772,600	247,772,600	213,831,000	461,603,600	461,603,600	3,692,829	
Sussex	231,959,500	231,959,500	219,621,451	451,580,951	451,580,951	2,935,276	2004
Tazewell	454,594,900	401,051,700	1,206,281,400	1,660,876,300	1,607,333,100	9,643,999	2004
Warren	737,664,300	692,227,800	1,498,447,400	2,236,111,700	2,190,675,200	18,796,113	2004
Washington	1,010,322,500	738,524,800	1,785,567,100	2,795,889,600	2,524,091,900	15,144,551	2004
Westmoreland	440,100,600	372,697,280	714,126,290	1,154,226,890	1,086,823,570	6,688,710	2004
Wise	422,973,157	421,082,751	1,018,530,300	1,441,503,457	1,439,613,051	8,205,795	2004
Wythe	539,226,100	419,994,625	955,936,000	1,495,162,100	1,375,930,625	7,430,025	2004
York	1,868,316,500	1,850,116,300	3,327,741,800	5,196,058,300	5,177,858,100	42,329,019	2004
Total Counties	\$163,211,566,857	\$150,314,814,199	\$310,413,558,759	\$473,625,125,616	\$460,728,372,958	\$4,424,928,984	

## Table 5.2, continued

Real Estate Fair Market Value (FMV), Fair Market Value (Taxable), and Local Levy by Locality - Tax Year 2004

		FMV Taxable			Total Taxable		Reporting
City	FMV Land	Land	FMV Structures	Total FMV	FMV	Local Levy	Year
Alexandria	\$8,057,856,200	\$8,057,856,200	\$13,930,969,300	\$21,988,825,500	\$21,988,825,500	\$218,788,814	2004
Bedford	60,155,500	60,155,500	250,975,600	311,131,100	311,131,100	2,551,275	2004-2005
Bristol	210,071,000	210,071,000	685,565,100	895,636,100	895,636,100	8,777,234	2004
Buena Vista	62,071,100	61,764,200	225,451,380	287,522,480	287,215,580	2,297,724	2004-2005
Charlottesville	726,962,600	726,962,600	2,452,187,400	3,179,150,000	3,179,150,000	34,652,735	2004
Chesapeake	4,758,177,171	4,758,177,171	9,077,039,000	13,835,216,171	13,835,216,171	177,090,767	2004-2005
Colonial Heights	325,955,200	325,955,200	782,612,500	1,108,567,700	1,108,567,700	13,302,812	2004
Covington	43,144,800	43,144,800	200,906,600	244,051,400	244,051,400	1,610,739	2004-2005
Danville	272,859,000	271,435,700	1,593,011,800	1,865,870,800	1,864,447,500	14,356,246	2004-2005
Emporia	56,290,400	56,290,400	245,388,800	301,679,200	301,679,200	2,503,937	2004
Fairfax	1,166,435,300	1,166,435,300	2,586,979,900	3,753,415,200	3,753,415,200	33,780,737	2004
Falls Church	1,217,138,900	1,217,138,900	1,066,480,816	2,283,619,716	2,283,619,716	24,663,093	2004
Franklin	89,071,400	85,988,584	317,258,600	406,330,000	403,247,184	3,669,702	2004-2005
Fredericksburg	680,009,400	672,691,200	1,251,956,800	1,931,966,200	1,924,648,000	17,129,367	2004-2005
Galax	70,258,000	70,258,000	279,452,215	349,710,215	349,710,215	2,447,972	2004
Hampton	1,886,008,900	1,871,817,406	5,038,992,700	6,925,001,600	6,910,810,106	86,562,755	2004-2005
Harrisonburg	533,937,900	508,517,000	1,465,536,650	1,999,474,550	1,974,053,650	12,239,133	2004-2005
Hopewell	172,979,000	172,979,000	676,265,700	849,244,700	849,244,700	10,190,936	2004
Lexington	109,920,800	109,920,800	281,328,900	391,249,700	391,249,700	2,503,998	2004-2005
Lynchburg	634,519,800	625,403,000	2,564,824,000	3,199,343,800	3,190,227,000	35,411,520	2004-2005
Manassas	1,077,547,400	1,072,159,500	2,369,962,000	3,447,509,400	3,442,121,500	39,584,397	2004
Manassas Park	360,933,100	360,933,100	611,449,700	972,382,800	972,382,800	12,932,691	2004
Martinsville	98,829,200	98,829,200	463,268,550	562,097,750	562,097,750	5,283,719	2004-2005
Newport News	2,390,390,350	2,390,390,350	6,557,057,665	8,947,448,015	8,947,448,015	113,632,589	2004-2005
Norfolk	2,876,225,300	2,876,225,300	7,379,459,800	10,255,685,100	10,255,685,100	143,579,591	2004-2005
Norton	38,768,900	38,768,900	103,933,500	142,702,400	142,702,400	998,917	2004
Petersburg	214,643,200	209,432,200	967,985,700	1,182,628,900	1,177,417,900	16,248,367	2004-2005
Poquoson	431,058,057	431,058,057	571,453,300	1,002,511,357	1,002,511,357	10,625,463	2004-2005
Portsmouth	1,064,048,450	1,059,178,470	2,723,149,620	3,787,198,070	3,782,328,090	54,843,757	2004-2005
Radford	136,167,900	135,016,490	499,042,100	635,210,000	634,058,590	4,438,410	2004
Richmond	2,872,215,035	2,872,215,035	9,642,879,154	12,515,094,189	12,515,094,189	172,651,982	2004
Roanoke	1,059,339,000	1,053,542,000	3,938,849,000	4,998,188,000	4,992,391,000	60,407,931	2004
Salem	328,667,500	328,667,500	1,076,725,300	1,405,392,800	1,405,392,800	16,583,635	2004-2005
Staunton	224,578,977	214,546,307	864,009,832	1,088,588,809	1,078,556,139	10,785,501	2004
Suffolk	1,668,713,400	1,412,958,500	3,298,858,400	4,967,571,800	4,711,816,900	51,576,739	2004-2005
Virginia Beach	12,672,708,230	12,450,398,981	18,562,921,992	31,235,630,222	31,013,320,973	372,380,698	2004-2005
Waynesboro	248,352,600	237,788,335	771,133,900	1,019,486,500	1,008,922,235	8,575,840	2004
Williamsburg	414,644,500	414,644,500	788,048,100	1,202,692,600	1,202,692,600	6,494,540	2004-2005
Winchester	609,011,101	606,734,901	1,330,814,001	1,939,825,102	1,937,548,902	11,237,784	2004
Total Cities	\$49,920,664,571	\$49,336,449,587	\$107,494,185,375	\$157,414,849,946	\$156,830,634,962	\$1,817,394,045	
Aggregate	\$213,132,231,428	\$199,651,263,786	\$417,907,744,134	\$631,039,975,562	\$617,559,007,920	\$6,242,323,030	

- Data are based on information provided by local Commissioners of the Revenue and Assessors.
- Levies shown do not include penalties and interest collected.
- Taxable fair market value is the total fair market of real estate minus the special assessment for land preservation (Code of Virginia, Section 58.1-3230).

Table 5.3

Comparison of Tax Exempt Value to Total Fair

Market Value (FMV) of Real Estate by Locality - Tax Year 2004

County         Pala Market Value         Coverance         No-Coverance         1. Sept. 1913 (1913)         Assistance         Series (1914)         Series (1914			Fair Marke	t Value Tax Exemp	t Real Estate	Total FMV	<b>m</b>	Taxes Lost
Commany         Real Bate to         Government         Fort Same Same (s) (1), 100, 200, 100, 200, 200, 200, 200, 200		Fair Market Value				(including	Tax Exempt to	Due to
Albemark         10,150,330,600         11,929,360,100         411,297,400         20,036,650,500         12,153,994,100         15,629,182         15,723,182           Alleghany         770,922,200         170,513,700         40,423,600         25,814,600         779,191,615         7.39%         290,236           Amhorat         1,559,613,800         102,483,100         200,194,100         300,207,200         1,822,293,000         12,337         775,700           Arington         35,563,288,500         4086,21,500         252,499,100         4,611,786,000         401,750,691,00         11,48%         4,187,474           Augusta         4,238,245,800         138,915,100         34,888,000         123,330,10         669,879,00         26,67%         867,516           Bedford         4,596,997,905         130,150,00         182,200,300         131,323,500         66,987,300         45,139,900         61,513,00         273,481,40         49,882,325         20,667%         867,516           Bedford         4,596,467,818         144,210,200         03,407,720         272,274,00         832,418,215         21,408         40,999           Buchanan         1,541,212,00         201,388,673         202,205,650         225,142,207         80,409         11,227,270         227,414,749	County		Government	Non-Government	Total Tax Exempt	Tax Exempt)	-	Exemptions
Aleghany         770,982,200         170,513,700         88,168,500         228,862,200         1,009,664,400         25,128         1,733,171           Amelian         699,105,105         15,310,000         40,423,600         55,814,600         7754,916,105         23,98         290,236           Ammerian         1,589,615,800         162,483,100         200,194,100         302,677,200         1,862,293,000         11,488         4,187,600           Artington         3,563,284,800         255,800,600         33,467,400         90,530,310         731,713,422         11,388         41,775,41           Beth         477,848,800         255,800,600         48,88,000         173,303,100         660,887,900         2,031,175           Beth         4,506,497,905         130,125,000         182,200,300         312,225,300         4,908,832,205         6,368         426,079         2,001,175           Biland         312,388,773,22         133,986,400         98,637,250         202,050,560         2,521,432,972         8,044         426,099           Biland         1,744,811,200         44,512,020         34,017,200         173,222         22,143,237,272         8,044         42,142,120           Buchanan         1,544,174,174,174,174,174         1,744,174,174         1,74	Accomack	\$1,926,181,900	\$476,201,200	\$88,804,900	\$565,006,100	\$2,491,188,000	22.68%	\$3,719,730
Amelrat         6.09.105.015         15.39.1000         40.425.000         55.58.16.00         75.491.600         75.291.600         20.205           Amherst         1.559.615.800         102.483.100         200.194.100         302.697.200         1862.295.000         1.862.295.000         2.662.295.000         2.667%         867.516         2.862.295.000         2.667%         867.516         2.862.295.000         2.667%         867.516         2.862.295.000         2.667%         867.516         2.862.295.000         2.667%         867.516         2.862.295.000         2.667%         867.516         2.862.295.000         2.667%         867.516         2.862.295.000         2.667%         867.516         2.862.295.000         2.667%         867.516         2.862.295.000         2.667.200         2.667.200 <th< td=""><td>Albemarle</td><td>10,150,330,600</td><td>1,592,366,100</td><td>411,297,400</td><td>2,003,663,500</td><td>12,153,994,100</td><td>16.49%</td><td>15,227,842</td></th<>	Albemarle	10,150,330,600	1,592,366,100	411,297,400	2,003,663,500	12,153,994,100	16.49%	15,227,842
Amherst         1,559,615,809         102,483,100         200,194,100         302,677,200         1,62,293,000         1,237%         597,500           Appomattox         641,183,112         32,393,910         576,304,600         90,530,310         731,713,422         12,37%         597,500           Artington         33,563,288,500         255,800,600         333,467,400         599,600         49,175,003,300         12,21%         3411,744           Augusta         4,238,245,800         255,800,600         333,467,400         599,600         49,275,133,300         12,21%         8411,774           Bedford         4,596,497,965         130,125,000         182,200,300         312,325,300         490,823,265         6,60%         20,301,117           Boctour         2,318,827,322         103,968,400         98,637,250         202,605,650         252,1432,972         80,40%         14,120,200           Buckingham         654,687,815         144,210,200         34,166,785         239,334,194         1,784,463,94         13,42%         1,172,737           Buckingham         677,303,4669         81,966,100         81,966,100         163,939,200         81,235,660         19,146,836           Carrolle         1,342,772,702         297,974,600         73,885,00	Alleghany	770,982,200	170,513,700	88,168,500	258,682,200	1,029,664,400	25.12%	1,733,171
Appomatrator         641,183,112         32,893,910         57,636,400         90,530,310         731,713,422         12.37%         597,500           Arlington         35,563,288,500         4,086,321,500         525,459,100         59,266,000         40,175,069,100         11.48%         44,177,44           Buth         477,084,800         138,915,100         33,367,400         589,266,000         4,827,513,800         12.21%         34,177,54           Buth         477,084,800         138,915,100         34,886,000         173,500,100         650,587,900         66,67%         867,516           Bedford         4,969,497,965         130,390,00         16,615,600         61,753,500         347,489,500         16,448,200           Brostour         2,218,487,322         130,366,400         98,637,250         202,605,656         2,251,436,900         6,048,67,409         34,167,500         2178,274,000         23,744,89,500         6,148,274         1,172,737           Buchanam         1,544,112,200         24,667,409         34,166,505         13,393,230         841,235,600         9,144,147           Carnille         2,542,432,906         64,398,741         196,884,433         261,283,149         28,03,736,100         32,384,000           Carrille         1,734,981,500 <td>Amelia</td> <td>699,105,015</td> <td>15,391,000</td> <td>40,423,600</td> <td>55,814,600</td> <td>754,919,615</td> <td>7.39%</td> <td>290,236</td>	Amelia	699,105,015	15,391,000	40,423,600	55,814,600	754,919,615	7.39%	290,236
Arlington         35,562,288,500         4,066,231,500         525,459,100         4,611,780,600         4175,069,100         11,478         41,177,44           Augusta         4,238,245,800         255,800,600         33,467,400         589,268,000         4,827,513,800         12,211*         3,417,754           Bedford         4,596,497,965         130,125,000         182,200,300         312,325,300         4,906,823,265         6.36%         2,030,117           Betorout         2,318,827,322         103,968,400         98,637,250         202,605,650         2,521,432,972         8.04%         41,412,00           Brumswick         654,687,815         144,210,200         34,017,200         1178,227,400         82,915,215         21,404         1,069,364           Buckmann         1,544,112,200         34,067,409         34,460,785         239,334,194         1,783,464,394         1,342         1,172,737           Buckingham         677,303,469         81,966,100         163,932,200         81,235,669         19,496         744,117,772           Carroll         1,734,961,500         115,236,700         73,888,500         371,863,100         2,917,463,802         2,916,90         39,054           Charice City         4,352,532,202         39,133,00         4,932,732	Amherst	1,559,615,800	102,483,100	200,194,100	302,677,200	1,862,293,000	16.25%	1,846,334
Augusta         4,238,245,800         255,800,600         333,467,800         152,960,000         4,827,513,800         12,125         3,417,754           Bath         4,770,848,800         139,151,000         345,880,000         1173,503,100         4,505,037,900         26,67%         867,516           Berdiord         4,596,497,965         130,125,000         182,200,300         312,353,000         14,908,832,365         6.36%         2,090,117           Bidetourt         2,314,273,6000         45,139,900         16,615,600         61,753,500         32,314,821         8.04%         41,812,40           Bruswick         654,667,815         144,210,200         294,072,000         178,227,400         832,915,215         21,40%         10,693,344           Buchanam         1,541,112,200         204,867,409         34,466,783         229,334,194         1,783,446,394         13,427,712         299,073,600         91,47%         74,447           Caroline         1,342,772,702         299,734,600         371,883,500         17,146,353         22,983,736,100         93,28         1,358,673           Charles City         435,458,23         39,413,000         80,322,600         17,458,600         47,445,600         482,871,423,800         58,965,600         1,155,530,900         20,287,6	Appomattox	641,183,112	32,893,910	57,636,400	90,530,310	731,713,422	12.37%	597,500
Bath         477,084,800         138,915,100         348,800         173,503,100         650,879,905         26,67%         867,516           Bedord         4,596,497,965         130,125,000         182,200,300         312,235,000         4,08,823,525         2,64%         42,001,17           Bland         312,736,000         48,139,900         16,613,600         21,783,500         2,521,432,972         80,40         1,182,40           Brunawick         654,878,151         414,210,200         34,017,200         178,227,400         821,512,512         21,40         1,009,346           Buckingham         677,303,469         31,466,789         34,616,789         34,617,780         341,335,60         1783,446,394         13,427         1712,737           Buckingham         677,303,469         64,398,741         196,884,453         261,283,194         2,803,781,000         9,23%         1,384,717           Caroline         1,342,772,702         297,974,600         73,888,500         371,863,100         1,714,653,802         21,699         21,698,01         23,878,01           Carroline         1,349,819,00         115,326,700         23,838,600         47,445,600         482,871,423         9,83         389,984           Charles City         435,425,823 <t< td=""><td>Arlington</td><td>35,563,288,500</td><td>4,086,321,500</td><td>525,459,100</td><td>4,611,780,600</td><td>40,175,069,100</td><td>11.48%</td><td>44,187,447</td></t<>	Arlington	35,563,288,500	4,086,321,500	525,459,100	4,611,780,600	40,175,069,100	11.48%	44,187,447
Bedford	Augusta	4,238,245,800	255,800,600	333,467,400	589,268,000	4,827,513,800	12.21%	3,417,754
Banted	Bath	477,084,800	138,915,100	34,588,000	173,503,100	650,587,900	26.67%	867,516
Bottonaric         2,318,827,322         103,968,400         98,637,250         202,605,650         2,521,432,972         8.04%         1,418,240           Brunswick         654,687,815         144,210,200         34,017,200         178,227,00         832,915,215         21.0%         1,069,364           Buchanan         1,564,112,200         24,867,409         34,466,785         239,334,194         11,783,446,394         11,727,377           Buckingham         677,303,469         81,966,100         81,966,100         163,932,200         841,235,660         19,744,417           Carrollin         1,342,772,702         297,974,600         73,888,500         371,863,100         1,714,653,802         21,699         25,480,15           Carrolli         1,734,981,500         115,236,700         52,560,000         167,886,700         19,02,868,200         8.23         990,532           Charlect (1)         585,736,002         8,176,900         59,918,800         47,445,00         482,6720         9,16%         363,632           Charlett         19,317,983,300         65,365,700         47,853,200         108,161,00         14,836,714,94         7,236,739           Craig         272,715,300         65,365,700         188,455,600         263,377,30         33,203,700         <	Bedford	4,596,497,965	130,125,000	182,200,300	312,325,300	4,908,823,265	6.36%	2,030,117
Brunswick         654,687,815         144,210,200         34,017,200         178,227,400         832,915,215         21,40%         1,009,364           Buchanan         1,544,112,200         204,867,609         34,66,785         239,334,194         1,783,466,396         19,96         1,741,474           Camplell         2,542,823,906         64,383,741         196,884,453         261,283,194         2,803,736,100         9,32%         1,358,673           Carrolin         1,734,991,500         115,326,700         52,560,000         167,886,700         1,714,635,802         21.69         2,548,015           Charlotte         435,425,823         39,413,000         80,032,600         47,445,600         482,871,423         9,33         389,054           Charlotte         1,317,793,300         950,965,000         20,4865,900         1,558,8090         20,287,692,200         5,076         20,303,304           Charlotte         1,328,541,491         32,328,800         75,832,200         1,616,000         1,436,715,494         7,537         80,301           Craig         227,15,300         65,365,700         14,953,700         80,194,900         351,857,106         10,000         22,341,210           Culper         3,062,497,100         74,661,700         18,845,560	Bland	312,736,000	45,139,900	16,613,600	61,753,500	374,489,500	16.49%	426,099
Buchanan         1,544,112,200         204,867,409         34,466,785         239,334,194         1,783,446,394         13,42%         1,712,737           Buckingham         677,303,469         81,966,100         81,966,100         163,932,200         881,265,699         19,49%         744,147           Campbell         2,542,452,906         64,398,741         196,884,453         201,283,194         2,803,736,100         3,926         1,358,673           Carroll         1,342,772,702         297,974,600         73,888,500         371,863,100         1,714,638,802         21,69%         2,588,015           Charles City         435,425,823         39,413,000         8,032,600         167,886,700         147,445,600         482,871,423         9,83%         389,054           Charlete         585,736,000         81,76,900         50,913,800         59,990,700         644,826,720         9,16%         366,362           Chesterfield         19,131,798,300         950,965,000         204,865,000         11,853,000         21,365,700         14,953,700         80,319,400         333,034,700         22,75%         530,109           Craig         277,715,300         65,365,700         18,953,700         80,319,400         351,857,106         10,20         22,75%         530,109 <td>Botetourt</td> <td>2,318,827,322</td> <td>103,968,400</td> <td>98,637,250</td> <td>202,605,650</td> <td>2,521,432,972</td> <td>8.04%</td> <td>1,418,240</td>	Botetourt	2,318,827,322	103,968,400	98,637,250	202,605,650	2,521,432,972	8.04%	1,418,240
Buckingham         677,303,469         81,966,100         81,966,100         163,932,200         841,235,669         19,49%         744,147           Campbell         2,542,452,906         64,398,741         196,884,453         261,283,194         2,803,736,100         9,32%         1,535,673           Carolin         1,734,981,500         115,326,700         52,560,000         167,886,700         1,794,685,200         8,82%         990,532           Charlott         433,425,823         39,11,000         8,032,600         47,415,600         482,871,423         9,83%         399,535           Charlotte         585,736,002         8,176,900         59,913,800         590,90,700         644,826,720         9,16%         366,362           Chestfield         19,131,798,300         98,965,000         204,865,900         1,155,830,900         20,287,629,200         5,70%         12,367,391           Clarke         1,323,554,449         32,238,800         75,832,200         108,161,000         1,436,715,444         7,53%         80,391           Crigia         277,515,300         65,365,700         14,953,700         80,319,400         353,034,700         22,75%         530,100           Culpeper         3,662,497,100         74,041,700         123,222,046 <t< td=""><td>Brunswick</td><td>654,687,815</td><td>144,210,200</td><td>34,017,200</td><td>178,227,400</td><td>832,915,215</td><td>21.40%</td><td>1,069,364</td></t<>	Brunswick	654,687,815	144,210,200	34,017,200	178,227,400	832,915,215	21.40%	1,069,364
Campbell         2,542,452,906         64,398,741         196,884,453         261,283,194         2,803,736,100         9.3%         1,358,672           Carolline         1,342,772,702         297,974,600         73,888,500         371,863,100         1,714,635,802         21,69%         2,548,015           Caroll         1,734,981,500         115,336,700         52,560,000         167,886,700         1,902,868,200         8,82%         990,532           Charles City         435,425,823         39,413,000         8,032,600         47,445,600         482,871,423         9,83%         389,054           Charlotte         585,736,020         8,176,900         204,865,00         59,990,700         644,826,720         9,16%         366,362           Charles City         41,311,798,300         950,965,000         204,865,00         1,158,830,900         20,267,609,200         5.76%         12,367,391           Clarke         1,328,554,494         32,328,800         75,832,200         108,161,000         1,436,715,494         7.53         80,391           Craig         277,15,300         65,366,700         18,845,600         236,573,300         33,034,700         227,867         330,140         330,347,700         227,371,200         20,322,2046         904,261,860         13,684	Buchanan	1,544,112,200	204,867,409	34,466,785	239,334,194	1,783,446,394	13.42%	1,172,737
Caroline         1,342,772,702         297,974,600         73,888,500         371,863,100         1,714,635,802         21,694         2,548,015           Carroll         1,734,981,500         115,326,700         52,560,000         167,886,700         1,902,868,200         8.8%         990,532           Charlest City         435,425,823         39,413,000         8,032,600         47,445,600         428,271,423         9.83%         389,054           Charlotte         585,736,020         8,176,900         50,913,800         59,907,00         644,826,720         9.16%         366,362           Chesterfield         19,131,798,300         950,905,000         20,486,5900         1,158,330,900         20,287,602,000         5.70         12,367,391           Clarke         1,332,854,449         32,328,800         75,832,200         10,816,100         1,436,715,449         7.53%         80,319,90           Cuiper         3,062,497,100         74,01,701         18,455,600         263,057,300         3325,544,00         7.97         2,311,100           Clumberland         496,366,616         20,891,320         14,134,100         213,222,046         994,261,860         14,333         1,752,333           Dinwidide         1,363,912,66         161,732,00         66,884,600 <td>Buckingham</td> <td>677,303,469</td> <td>81,966,100</td> <td>81,966,100</td> <td>163,932,200</td> <td>841,235,669</td> <td>19.49%</td> <td>744,147</td>	Buckingham	677,303,469	81,966,100	81,966,100	163,932,200	841,235,669	19.49%	744,147
Carroll         1,734,981,500         115,366,700         52,560,000         167,886,700         1,902,868,200         8.82%         990,532           Charlotte         435,425,823         39,413,000         8.032,600         47,445,600         482,871,423         9.8%         389,054           Charlotte         435,745,223         9.16%         50,930,700         20,987,629,000         5.70%         12,367,391           Clarke         1,338,554,494         32,328,800         78,832,200         108,161,000         1,436,715,494         7.5%         800,391           Crig         2,727,15,300         65,365,700         18,8455,600         263,057,300         33,53,347,00         22,78%         530,109           Cumberland         496,366,616         20,891,320         34,599,170         55,490,490         551,857,106         10,00%         421,728           Dickenson         781,339,814         7,047,746         46,174,300         123,222,046         994,261,800         13,633         17,750         65,349,325         1,591,979,868         14,333         1,756,120         1,756,120         1,756,120         1,756,120         1,756,120         1,756,120         1,756,120         1,756,120         1,756,120         1,756,120         1,756,120         1,756,120         1,750	Campbell	2,542,452,906	64,398,741	196,884,453	261,283,194	2,803,736,100	9.32%	1,358,673
Charles City         435,425,823         39,413,000         8,032,600         47,445,600         482,871,423         9.83%         389,054           Charlotte         585,736,020         8,176,900         50,913,800         59,090,700         644,826,720         9.16%         366,362           Chesterfield         19,131,798,300         950,965,000         204,865,900         1,155,830,900         20,287,629,200         5.70%         12,367,391           Clarke         1,328,554,449         32,328,800         75,832,200         108,161,000         1,436,715,494         7.53%         800,391           Craig         272,715,300         65,365,700         14,953,700         80,319,400         353,034,700         22,75%         530,109           Clupper         3,062,497,100         74,601,700         188,455,600         263,057,300         3,325,554,400         7.91%         234,1210           Cumberland         496,366,616         20,891,320         34,599,170         55,490,490         551,857,106         10.06%         421,728           Dickenson         781,039,814         77,047,746         46,174,300         123,222,046         904,261,860         13,633,112         41,752,122           Essex         787,392,160         17,752,700         62,935,551	Caroline	1,342,772,702	297,974,600	73,888,500	371,863,100	1,714,635,802	21.69%	2,548,015
Charlotte         585,736,020         8,176,900         50,913,800         59,090,700         644,826,720         9,166         366,362           Chesterfield         19,131,798,300         950,965,000         204,865,900         1,155,830,900         20,287,629,200         5.70%         12,367,391           Clarke         1,328,554,494         32,328,800         75,832,200         108,161,000         1,436,715,494         7.33%         800,391           Craig         272,715,300         65,365,700         14,953,700         80,319,400         353,034,700         22.75%         530,109           Clupper         3,062,497,100         74,601,700         188,455,600         263,057,300         3,232,554,400         7.91%         2,341,210           Cumberland         496,366,616         20,891,320         34,599,170         55,490,490         551,857,106         10.06%         421,728           Dickenson         781,039,814         77,047,746         46,174,300         123,222,046         994,261,860         13,639         739,332           Dirikdenson         781,039,814         77,047,746         46,174,300         123,222,046         994,261,860         13,636         739,332           Dirikdenson         781,039,814         17,728,551         45,270,200	Carroll	1,734,981,500	115,326,700	52,560,000	167,886,700	1,902,868,200	8.82%	990,532
Chesterfield         19,131,798,300         950,965,000         204,865,900         1,155,830,900         20,287,629,200         5.70%         12,367,391           Clarke         1,328,554,494         32,328,800         75,832,200         108,161,000         1,436,715,494         7.53%         800,391           Culpeper         3,062,497,100         74,601,700         188,455,600         263,087,300         3,325,554,400         22,791         530,109           Culpeper         3,062,497,100         74,601,700         188,455,600         263,087,300         3,325,554,400         7.91%         2,341,210           Cumberland         496,366,616         20,891,320         34,599,170         55,490,490         551,857,106         10.06%         421,728           Dickenson         781,039,814         77,047,746         46,174,300         123,222,046         904,261,860         13,633         739,332           Diwiddle         1,363,912,068         161,183,200         66,884,600         228,067,800         1,591,979,868         14,333         1,756,120           Essex         787,392,180         17,728,351         45,207,200         62,935,551         850,327,31         7.40%         440,549           Fairfax         144,804,746,640         82,56,874,325         15,23,9	Charles City	435,425,823	39,413,000	8,032,600	47,445,600	482,871,423	9.83%	389,054
Clarke         1,328,554,494         32,328,800         75,832,200         108,161,000         1,436,715,494         7.53%         800,391           Craig         272,715,300         65,365,700         14,953,700         80,319,400         333,034,700         22.75%         530,109           Culpeper         3,062,497,100         74,601,700         18.8455,600         263,057,300         332,555,400         7.91%         2,341,210           Cumberland         496,366,616         20,891,320         34,599,107         55,490,400         551,857,106         10.06%         421,728           Dickenson         781,039,814         77,047,746         46,174,300         123,222,046         904,261,860         13.63%         739,332           Dinwiddle         1,363,912,068         161,183,200         66,884,600         228,067,800         1,591,979,868         14.33%         1,756,120           Essex         787,392,180         17,728,351         45,207,200         62,935,551         850,327,731         7.40         440,549           Fairfax         144,804,746,640         8,256,874,325         15,23,095,800         9,779,970,205         154,584,716,845         6.33%         111,225,579           Fauquier         6,504,160,700         361,980,000         17,775,700	Charlotte	585,736,020	8,176,900	50,913,800	59,090,700	644,826,720	9.16%	366,362
Clarke         1,328,554,494         32,328,800         75,832,200         108,161,000         1,436,715,494         7.53%         800,391           Craig         272,715,300         65,365,700         14,953,700         80,319,400         333,034,700         22.75%         530,109           Culpeper         3,062,497,100         74,601,700         18.8455,600         263,057,300         332,555,400         7.91%         2,341,210           Cumberland         496,366,616         20,891,320         34,599,107         55,490,400         551,857,106         10.06%         421,728           Dickenson         781,039,814         77,047,746         46,174,300         123,222,046         904,261,860         13.63%         739,332           Dinwiddle         1,363,912,068         161,183,200         66,884,600         228,067,800         1,591,979,868         14.33%         1,756,120           Essex         787,392,180         17,728,351         45,207,200         62,935,551         850,327,731         7.40         440,549           Fairfax         144,804,746,640         8,256,874,325         15,23,095,800         9,779,970,205         154,584,716,845         6.33%         111,225,579           Fauquier         6,504,160,700         361,980,000         17,775,700	Chesterfield	19,131,798,300	950,965,000	204,865,900	1,155,830,900	20,287,629,200	5.70%	12,367,391
Craig         272,715,300         65,365,700         14,953,700         80,319,400         353,034,700         22,75%         530,109           Culpeper         3,062,497,100         74,601,700         188,455,600         263,057,300         3,235,554,400         7.91%         2,341,210           Cumberland         496,366,616         20,891,320         34,599,170         55,490,40         551,857,106         10.06%         421,728           Dickenson         781,039,814         77,047,746         46,174,300         123,222,046         904,261,860         13.63%         739,332           Dinwiddie         1,363,912,068         161,183,200         66,884,600         228,067,800         1,591,979,868         14.33%         1,756,120           Essex         787,392,180         17,728,351         45,207,200         62,935,551         850,327,731         7.40%         440,549           Fairfax         144,804,746,640         825,6874,325         1523,095,880         9779,970,205         154,88471,16,845         6.33%         111225,579           Fauduier         6,504,160,700         361,980,000         177,75,700         65,222,000         90,387,500         7.26%         418,093           Fluyanna         1,491,558,200         52,17,680         74,688,400	Clarke	1,328,554,494	32,328,800	75,832,200	108,161,000		7.53%	800,391
Culpeper         3,062,497,100         74,601,700         188,455,600         263,057,300         3,325,554,400         7.91%         2,341,210           Cumberland         496,366,616         20,891,320         34,599,170         55,490,490         551,857,106         10.06%         421,728           Dickenson         781,039,814         77,047,746         46,174,300         123,222,046         904,261,860         13.633         739,332           Dismiddie         1,363,912,068         161,183,200         66,884,600         228,067,800         15,91,979,868         14,333         1,756,120           Essex         787,392,180         17,728,351         45,207,200         62,935,551         850,327,731         7.40%         440,549           Fairfax         144,804,746,640         8,256,874,325         1,523,098,880         9,779,970,205         154,584,716,845         6,33%         111,225,579           Fuquirier         6,504,160,700         361,980,000         150,648,100         512,628,100         70,678,8800         7.31%         50,75,016           Bloyd         335,060,300         47,551,500         17,778,700         65,327,200         90,387,500         7.24%         811,893           Frenklin         4,565,716,853         327,089,100         227,327,310<	Craig	272,715,300		14,953,700	80,319,400	353,034,700	22.75%	530,109
Dickenson         781,039,814         77,047,746         46,174,300         123,222,046         904,261,860         13.63%         739,332           Dinwiddie         1,363,912,068         161,183,200         66,884,600         228,067,800         1,591,979,868         14,33%         1,756,120           Essex         787,392,180         17,728,351         45,207,200         62,935,551         850,327,731         7.40%         440,549           Fairfax         144,804,746,640         8,256,874,325         1,523,095,880         9,779,970,205         154,584,716,845         6.33         111,225,579           Fauquier         6,504,160,700         361,980,000         150,648,100         512,628,100         7,016,788,800         7.31%         5,075,016           Floyd         835,060,300         47,551,500         17,775,700         65,327,200         900,387,500         7.26%         418,093           Fluvanna         1,491,558,200         52,176,800         74,688,400         126,865,200         1,618,423,400         7.84%         811,887           Franklin         4,566,716,853         327,089,100         227,327,310         554,416,410         5,121,33,263         10.83%         2,882,965           Frederick         4,381,892,400         108,846,700         296,670	_		74,601,700				7.91%	
Dinwiddie         1,363,912,068         161,183,200         66,884,600         228,067,800         1,591,979,868         14.33%         1,756,120           Essex         787,392,180         17,728,351         45,207,200         62,935,551         850,327,731         7.40%         440,549           Fairfax         144,804,746,640         8,256,874,325         1,523,095,880         9,779,970,205         154,584,716,845         6.33%         111,225,579           Fauquier         6,504,160,700         361,980,000         150,648,100         512,628,100         7,016,788,800         7.31%         5,075,016           Floyd         835,060,300         47,551,500         74,688,400         126,865,200         90,387,500         7.26%         418,093           Fluvanna         1,491,558,200         52,176,800         74,688,400         126,865,200         1,618,423,400         7.84%         811,887           Franklin         4,566,716,853         327,089,100         227,327,310         554,416,410         5,121,133,263         10.83%         2,882,965           Frederick         4,381,892,400         108,846,700         296,670,100         405,516,800         4,787,409,200         8.47%         2,960,273           Giles         629,666,000         29,043,800         62,77	Cumberland	496,366,616	20,891,320	34,599,170	55,490,490	551,857,106	10.06%	421,728
Essex         787,392,180         17,728,351         45,207,200         62,935,551         850,327,731         7.40%         440,549           Fairfax         144,804,746,640         8,256,874,325         1,523,095,880         9,779,970,205         154,584,716,845         6.33%         111,225,579           Fauguier         6,504,160,700         361,980,000         150,648,100         512,628,100         7,016,788,800         7.31%         5,075,016           Floyd         835,060,300         47,551,500         17,775,700         65,327,200         900,387,500         7.26%         418,093           Fluvanna         1,491,558,200         52,176,800         74,688,400         126,865,200         1,618,423,400         7.84%         811,887           Franklin         4,566,716,853         327,089,100         227,327,310         554,416,410         5,121,133,263         10.83%         2,882,965           Frederick         4,381,892,400         108,846,700         296,670,100         405,516,800         4,787,409,200         8.47%         2,960,273           Giles         629,666,000         29,043,800         62,773,200         91,817,000         721,483,000         12,73%         661,082           Gousester         2,092,142,400         144,017,800         64,317,400	Dickenson	781,039,814	77,047,746	46,174,300	123,222,046	904,261,860	13.63%	739,332
Fairfax         144,804,746,640         8,256,874,325         1,523,095,880         9,779,970,205         154,584,716,845         6.33%         111,225,791           Fauquier         6,504,160,700         361,980,000         150,648,100         512,628,100         7,016,788,800         7.31%         5,075,016           Floyd         835,060,300         47,551,500         17,775,700         65,327,200         900,387,500         7.26%         418,093           Fluxanna         1,491,558,200         52,176,800         74,688,400         126,865,200         1,618,423,400         7.84%         811,887           Franklin         4,566,716,853         327,089,100         227,327,310         554,416,410         5,121,133,263         10.3%         2,882,965           Frederick         4,381,892,400         108,846,700         296,670,100         405,516,800         4,787,409,200         8.47%         2,960,273           Giles         629,666,000         29,043,800         62,773,200         91,817,000         721,483,000         12.73%         661,082           Gloucester         2,092,142,400         144,017,800         64,317,400         208,335,200         2,300,477,600         9.06%         1,977,813           Gochland         2,516,596,200         50,282,000	Dinwiddie	1,363,912,068	161,183,200	66,884,600	228,067,800	1,591,979,868	14.33%	1,756,120
Fauquier         6,504,160,700         361,980,000         150,648,100         512,628,100         7,016,788,800         7.31%         5,075,016           Floyd         835,060,300         47,551,500         17,775,700         65,327,200         900,387,500         7.26%         418,093           Fluvanna         1,491,558,200         52,176,800         74,688,400         126,865,200         1,618,423,400         7.84%         811,887           Franklin         4,566,716,853         327,089,100         227,327,310         554,416,410         5,121,133,263         10.83%         2,882,965           Frederick         4,381,892,400         108,846,700         296,670,100         405,516,800         4,787,409,200         8.47%         2,960,273           Giles         629,666,000         29,043,800         62,773,200         91,817,000         721,483,000         12.73%         661,082           Gloucester         2,092,142,400         144,017,800         64,317,400         208,335,200         2,300,477,600         9.06%         1,977,813           Growland         814,215,482         35,089,800         56,308,100         91,397,900         26,613,3840         50,96%         1,116,795           Greene         1,030,926,701         40,578,800         78,100,200	Essex	787,392,180	17,728,351	45,207,200	62,935,551	850,327,731	7.40%	440,549
Floyd         835,060,300         47,551,500         17,775,700         65,327,200         900,387,500         7.26%         418,093           Fluvanna         1,491,558,200         52,176,800         74,688,400         126,865,200         1,618,423,400         7.84%         811,887           Franklin         4,566,716,853         327,089,100         227,327,310         554,416,410         5,121,133,263         10.83%         2,882,965           Frederick         4,381,892,400         108,846,700         296,670,100         405,516,800         4,787,409,200         8.47%         2,960,273           Giles         629,666,000         29,043,800         62,773,200         91,817,000         721,483,000         12.73%         661,082           Gloucester         2,092,142,400         144,017,800         64,317,400         208,335,200         2,300,477,600         9.06%         1,977,813           Goochland         2,516,596,200         50,282,000         109,260,200         159,542,200         2,676,138,400         5.96%         1,116,795           Grayson         814,215,482         35,089,800         56,308,100         91,397,900         905,613,382         10.09%         503,813           Greene         1,030,926,701         40,578,800         78,100,200	Fairfax	144,804,746,640	8,256,874,325	1,523,095,880	9,779,970,205	154,584,716,845	6.33%	111,225,579
Fluvanna         1,491,558,200         52,176,800         74,688,400         126,865,200         1,618,423,400         7.84%         811,887           Franklin         4,566,716,853         327,089,100         227,327,310         554,416,410         5,121,133,263         10.83%         2,882,965           Frederick         4,381,892,400         108,846,700         296,670,100         405,516,800         4,787,409,200         8.47%         2,960,273           Giles         629,666,000         29,043,800         62,773,200         91,817,000         721,483,000         12.73%         661,082           Gloucester         2,092,142,400         144,017,800         64,317,400         208,335,200         2,300,477,600         9.06%         1,977,813           Goochland         2,516,596,200         50,282,000         109,260,200         159,542,200         2,676,138,400         5.96%         1,116,795           Grayson         814,215,482         35,089,800         56,308,100         91,397,900         905,613,382         10.09%         503,813           Greensville         410,054,150         135,998,800         20,780,700         156,779,500         566,833,650         27.66%         925,083           Halifax         1,910,664,805         108,051,193         166,748,33	Fauquier	6,504,160,700	361,980,000	150,648,100	512,628,100	7,016,788,800	7.31%	5,075,016
Franklin         4,566,716,853         327,089,100         227,327,310         554,416,410         5,121,133,263         10.83%         2,882,965           Frederick         4,381,892,400         108,846,700         296,670,100         405,516,800         4,787,409,200         8.47%         2,960,273           Giles         629,666,000         29,043,800         62,773,200         91,817,000         721,483,000         12.73%         661,082           Gloucester         2,092,142,400         144,017,800         64,317,400         208,335,200         2,300,477,600         9.06%         1,977,813           Goochland         2,516,596,200         50,282,000         109,260,200         159,542,200         2,676,138,400         5.96%         1,116,795           Grayson         814,215,482         35,089,800         56,308,100         91,397,900         905,613,382         10.09%         503,813           Greens ville         1,030,926,701         40,578,800         78,100,200         118,679,000         1,49,605,701         10.32%         996,902           Greens ville         410,054,150         135,998,800         20,780,700         156,779,500         566,833,650         27.66%         925,083           Halifax         1,910,664,805         108,051,193         166,7	Floyd	835,060,300	47,551,500	17,775,700	65,327,200	900,387,500	7.26%	418,093
Frederick         4,381,892,400         108,846,700         296,670,100         405,516,800         4,787,409,200         8.47%         2,960,273           Giles         629,666,000         29,043,800         62,773,200         91,817,000         721,483,000         12.73%         661,082           Gloucester         2,092,142,400         144,017,800         64,317,400         208,335,200         2,300,477,600         9.06%         1,977,813           Goochland         2,516,596,200         50,282,000         109,260,200         159,542,200         2,676,138,400         5.96%         1,116,795           Grayson         814,215,482         35,089,800         56,308,100         91,397,900         905,613,382         10.09%         503,813           Greene         1,030,926,701         40,578,800         78,100,200         118,679,000         1,149,605,701         10.32%         996,902           Greensville         410,054,150         135,998,800         20,780,700         156,779,500         566,833,650         27.66%         925,083           Halifax         1,910,664,805         108,051,193         166,748,330         274,799,523         2,185,464,328         12.57%         1,016,758           Hanover         8,119,234,500         726,913,800         207,980,400<	Fluvanna	1,491,558,200	52,176,800	74,688,400	126,865,200	1,618,423,400	7.84%	811,887
Giles         629,666,000         29,043,800         62,773,200         91,817,000         721,483,000         12,73%         661,082           Gloucester         2,092,142,400         144,017,800         64,317,400         208,335,200         2,300,477,600         9.06%         1,977,813           Goochland         2,516,596,200         50,282,000         109,260,200         159,542,200         2,676,138,400         5.96%         1,116,795           Grayson         814,215,482         35,089,800         56,308,100         91,397,900         905,613,382         10.09%         503,813           Greene         1,030,926,701         40,578,800         78,100,200         118,679,000         1,149,605,701         10.32%         996,902           Greensville         410,054,150         135,998,800         20,780,700         156,779,500         566,833,650         27.66%         925,083           Halifax         1,910,664,805         108,051,193         166,748,330         274,799,523         2,185,464,328         12.57%         1,016,758           Hanover         8,119,234,500         726,913,800         207,980,400         934,894,200         9,054,128,700         10.33%         8,040,090           Henrico         22,303,454,800         1,065,537,900         723,705,20	Franklin	4,566,716,853	327,089,100	227,327,310	554,416,410	5,121,133,263	10.83%	2,882,965
Gloucester         2,092,142,400         144,017,800         64,317,400         208,335,200         2,300,477,600         9.06%         1,977,813           Goochland         2,516,596,200         50,282,000         109,260,200         159,542,200         2,676,138,400         5.96%         1,116,795           Grayson         814,215,482         35,089,800         56,308,100         91,397,900         905,613,382         10.09%         503,813           Greene         1,030,926,701         40,578,800         78,100,200         118,679,000         1,149,605,701         10.32%         996,902           Greensville         410,054,150         135,998,800         20,780,700         156,779,500         566,833,650         27.66%         925,083           Halifax         1,910,664,805         108,051,193         166,748,330         274,799,523         2,185,464,328         12.57%         1,016,758           Hanover         8,119,234,500         726,913,800         207,980,400         934,894,200         9,054,128,700         10.33%         8,040,090           Henrico         22,303,454,800         1,065,537,900         723,705,200         1,789,243,100         24,092,697,900         7.43%         16,818,885           Henry         2,269,072,030         123,777,900 <t< td=""><td>Frederick</td><td>4,381,892,400</td><td>108,846,700</td><td>296,670,100</td><td>405,516,800</td><td>4,787,409,200</td><td>8.47%</td><td>2,960,273</td></t<>	Frederick	4,381,892,400	108,846,700	296,670,100	405,516,800	4,787,409,200	8.47%	2,960,273
Goochland         2,516,596,200         50,282,000         109,260,200         159,542,200         2,676,138,400         5.96%         1,116,795           Grayson         814,215,482         35,089,800         56,308,100         91,397,900         905,613,382         10.09%         503,813           Greene         1,030,926,701         40,578,800         78,100,200         118,679,000         1,149,605,701         10.32%         996,902           Greensville         410,054,150         135,998,800         20,780,700         156,779,500         566,833,650         27.66%         925,083           Halifax         1,910,664,805         108,051,193         166,748,330         274,799,523         2,185,464,328         12.57%         1,016,758           Hanover         8,119,234,500         726,913,800         207,980,400         934,894,200         9,054,128,700         10.33%         8,040,090           Henrico         22,303,454,800         1,065,537,900         723,705,200         1,789,243,100         24,092,697,900         7.43%         16,818,885           Henry         2,269,072,030         123,777,900         221,401,400         345,179,300         2,614,251,330         13.20%         1,863,968           Highland         288,376,100         33,089,000         1	Giles	629,666,000	29,043,800	62,773,200	91,817,000	721,483,000	12.73%	661,082
Grayson814,215,48235,089,80056,308,10091,397,900905,613,38210.09%503,813Greene1,030,926,70140,578,80078,100,200118,679,0001,149,605,70110.32%996,902Greensville410,054,150135,998,80020,780,700156,779,500566,833,65027.66%925,083Halifax1,910,664,805108,051,193166,748,330274,799,5232,185,464,32812.57%1,016,758Hanover8,119,234,500726,913,800207,980,400934,894,2009,054,128,70010.33%8,040,090Henrico22,303,454,8001,065,537,900723,705,2001,789,243,10024,092,697,9007.43%16,818,885Henry2,269,072,030123,777,900221,401,400345,179,3002,614,251,33013.20%1,863,968Highland288,376,10033,089,00011,269,80044,358,800332,734,90013.33%297,200Isle of Wight2,685,959,800108,088,20073,099,200181,187,4002,867,147,2006.32%1,232,074James City6,781,199,400323,979,70081,707,300405,687,0007,186,886,4005.64%3,346,918King and Queen452,075,8005,953,10020,788,00026,741,100478,816,9005.58%161,099King George1,233,726,100713,928,70019,072,700733,001,4001,966,727,50037.27%5,644,112	Gloucester	2,092,142,400	144,017,800	64,317,400	208,335,200	2,300,477,600	9.06%	1,977,813
Greene         1,030,926,701         40,578,800         78,100,200         118,679,000         1,149,605,701         10.32%         996,902           Greensville         410,054,150         135,998,800         20,780,700         156,779,500         566,833,650         27.66%         925,083           Halifax         1,910,664,805         108,051,193         166,748,330         274,799,523         2,185,464,328         12.57%         1,016,758           Hanover         8,119,234,500         726,913,800         207,980,400         934,894,200         9,054,128,700         10.33%         8,040,090           Henrico         22,303,454,800         1,065,537,900         723,705,200         1,789,243,100         24,092,697,900         7.43%         16,818,885           Henry         2,269,072,030         123,777,900         221,401,400         345,179,300         2,614,251,330         13.20%         1,863,968           Highland         288,376,100         33,089,000         11,269,800         44,358,800         332,734,900         13.33%         297,200           Isle of Wight         2,685,959,800         108,088,200         73,099,200         181,187,400         2,867,147,200         6.32%         1,232,074           James City         6,781,199,400         323,979,700	Goochland	2,516,596,200	50,282,000	109,260,200	159,542,200	2,676,138,400	5.96%	1,116,795
Greensville         410,054,150         135,998,800         20,780,700         156,779,500         566,833,650         27.66%         925,083           Halifax         1,910,664,805         108,051,193         166,748,330         274,799,523         2,185,464,328         12.57%         1,016,758           Hanover         8,119,234,500         726,913,800         207,980,400         934,894,200         9,054,128,700         10.33%         8,040,090           Henrico         22,303,454,800         1,065,537,900         723,705,200         1,789,243,100         24,092,697,900         7.43%         16,818,885           Henry         2,269,072,030         123,777,900         221,401,400         345,179,300         2,614,251,330         13.20%         1,863,968           Highland         288,376,100         33,089,000         11,269,800         44,358,800         332,734,900         13.33%         297,200           Isle of Wight         2,685,959,800         108,088,200         73,099,200         181,187,400         2,867,147,200         6.32%         1,232,074           James City         6,781,199,400         323,979,700         81,707,300         405,687,000         7,186,886,400         5.64%         3,346,918           King George         1,233,726,100         713,928,700 </td <td>Grayson</td> <td>814,215,482</td> <td>35,089,800</td> <td>56,308,100</td> <td>91,397,900</td> <td>905,613,382</td> <td>10.09%</td> <td>503,813</td>	Grayson	814,215,482	35,089,800	56,308,100	91,397,900	905,613,382	10.09%	503,813
Halifax         1,910,664,805         108,051,193         166,748,330         274,799,523         2,185,464,328         12.57%         1,016,758           Hanover         8,119,234,500         726,913,800         207,980,400         934,894,200         9,054,128,700         10.33%         8,040,090           Henrico         22,303,454,800         1,065,537,900         723,705,200         1,789,243,100         24,092,697,900         7.43%         16,818,885           Henry         2,269,072,030         123,777,900         221,401,400         345,179,300         2,614,251,330         13.20%         1,863,968           Highland         288,376,100         33,089,000         11,269,800         44,358,800         332,734,900         13.33%         297,200           Isle of Wight         2,685,959,800         108,088,200         73,099,200         181,187,400         2,867,147,200         6.32%         1,232,074           James City         6,781,199,400         323,979,700         81,707,300         405,687,000         7,186,886,400         5.64%         3,346,918           King and Queen         452,075,800         5,953,100         20,788,000         26,741,100         478,816,900         5.58%         161,099           King George         1,233,726,100         713,928,700 <td>Greene</td> <td>1,030,926,701</td> <td>40,578,800</td> <td>78,100,200</td> <td>118,679,000</td> <td>1,149,605,701</td> <td>10.32%</td> <td>996,902</td>	Greene	1,030,926,701	40,578,800	78,100,200	118,679,000	1,149,605,701	10.32%	996,902
Hanover8,119,234,500726,913,800207,980,400934,894,2009,054,128,70010.33%8,040,090Henrico22,303,454,8001,065,537,900723,705,2001,789,243,10024,092,697,9007.43%16,818,885Henry2,269,072,030123,777,900221,401,400345,179,3002,614,251,33013.20%1,863,968Highland288,376,10033,089,00011,269,80044,358,800332,734,90013.33%297,200Isle of Wight2,685,959,800108,088,20073,099,200181,187,4002,867,147,2006.32%1,232,074James City6,781,199,400323,979,70081,707,300405,687,0007,186,886,4005.64%3,346,918King and Queen452,075,8005,953,10020,788,00026,741,100478,816,9005.58%161,099King George1,233,726,100713,928,70019,072,700733,001,4001,966,727,50037.27%5,644,112	Greensville	410,054,150	135,998,800	20,780,700	156,779,500	566,833,650	27.66%	925,083
Henrico22,303,454,8001,065,537,900723,705,2001,789,243,10024,092,697,9007.43%16,818,885Henry2,269,072,030123,777,900221,401,400345,179,3002,614,251,33013.20%1,863,968Highland288,376,10033,089,00011,269,80044,358,800332,734,90013.33%297,200Isle of Wight2,685,959,800108,088,20073,099,200181,187,4002,867,147,2006.32%1,232,074James City6,781,199,400323,979,70081,707,300405,687,0007,186,886,4005.64%3,346,918King and Queen452,075,8005,953,10020,788,00026,741,100478,816,9005.58%161,099King George1,233,726,100713,928,70019,072,700733,001,4001,966,727,50037.27%5,644,112	Halifax	1,910,664,805	108,051,193	166,748,330	274,799,523	2,185,464,328	12.57%	1,016,758
Henry2,269,072,030123,777,900221,401,400345,179,3002,614,251,33013.20%1,863,968Highland288,376,10033,089,00011,269,80044,358,800332,734,90013.33%297,200Isle of Wight2,685,959,800108,088,20073,099,200181,187,4002,867,147,2006.32%1,232,074James City6,781,199,400323,979,70081,707,300405,687,0007,186,886,4005.64%3,346,918King and Queen452,075,8005,953,10020,788,00026,741,100478,816,9005.58%161,099King George1,233,726,100713,928,70019,072,700733,001,4001,966,727,50037.27%5,644,112	Hanover	8,119,234,500	726,913,800	207,980,400	934,894,200	9,054,128,700	10.33%	8,040,090
Highland         288,376,100         33,089,000         11,269,800         44,358,800         332,734,900         13.33%         297,200           Isle of Wight         2,685,959,800         108,088,200         73,099,200         181,187,400         2,867,147,200         6.32%         1,232,074           James City         6,781,199,400         323,979,700         81,707,300         405,687,000         7,186,886,400         5.64%         3,346,918           King and Queen         452,075,800         5,953,100         20,788,000         26,741,100         478,816,900         5.58%         161,099           King George         1,233,726,100         713,928,700         19,072,700         733,001,400         1,966,727,500         37.27%         5,644,112	Henrico	22,303,454,800	1,065,537,900	723,705,200	1,789,243,100	24,092,697,900	7.43%	16,818,885
Isle of Wight         2,685,959,800         108,088,200         73,099,200         181,187,400         2,867,147,200         6.32%         1,232,074           James City         6,781,199,400         323,979,700         81,707,300         405,687,000         7,186,886,400         5.64%         3,346,918           King and Queen         452,075,800         5,953,100         20,788,000         26,741,100         478,816,900         5.58%         161,099           King George         1,233,726,100         713,928,700         19,072,700         733,001,400         1,966,727,500         37.27%         5,644,112	Henry	2,269,072,030	123,777,900	221,401,400	345,179,300	2,614,251,330	13.20%	1,863,968
James City         6,781,199,400         323,979,700         81,707,300         405,687,000         7,186,886,400         5.64%         3,346,918           King and Queen         452,075,800         5,953,100         20,788,000         26,741,100         478,816,900         5.58%         161,099           King George         1,233,726,100         713,928,700         19,072,700         733,001,400         1,966,727,500         37.27%         5,644,112	Highland	288,376,100	33,089,000	11,269,800	44,358,800	332,734,900	13.33%	297,200
James City         6,781,199,400         323,979,700         81,707,300         405,687,000         7,186,886,400         5.64%         3,346,918           King and Queen         452,075,800         5,953,100         20,788,000         26,741,100         478,816,900         5.58%         161,099           King George         1,233,726,100         713,928,700         19,072,700         733,001,400         1,966,727,500         37.27%         5,644,112	Isle of Wight	2,685,959,800	108,088,200	73,099,200	181,187,400	2,867,147,200	6.32%	1,232,074
King George 1,233,726,100 713,928,700 19,072,700 733,001,400 1,966,727,500 37.27% 5,644,112	James City	6,781,199,400	323,979,700	81,707,300	405,687,000	7,186,886,400		3,346,918
	King and Queen	452,075,800	5,953,100	20,788,000	26,741,100	478,816,900	5.58%	161,099
King William 832,673,682 33,927,600 54,033,100 87,960,700 920,634,382 9.55% 731,368	King George	1,233,726,100	713,928,700	19,072,700	733,001,400	1,966,727,500	37.27%	5,644,112
	King William	832,673,682	33,927,600	54,033,100	87,960,700	920,634,382	9.55%	731,368

## Table 5.3, continued

Comparison of Tax Exempt Value to Total Fair Market Value (FMV) of Real Estate by Locality - Tax Year 2004

		Total FMV	Тах	Taxes Lost			
	Fair Market Value				(Real Estate and	Exempt to	Due to
County	Real Estate	Government	Non-Government	Total Tax Exempt	Tax Exempt)	Total FMV	Exemptions
Lancaster	\$1,854,095,100	\$26,472,200	\$33,968,500	\$60,440,700	\$1,914,535,800	3.16%	\$265,939
Lee	709,136,538	127,841,300	65,637,900	193,479,200	902,615,738	21.44%	1,257,615
Loudoun	35,767,028,850	1,505,135,500	1,216,573,400	2,721,708,900	38,488,737,750	7.07%	30,142,927
Louisa	2,296,067,300	26,418,000	87,350,600	113,768,600	2,409,835,900	4.72%	796,380
Lunenburg	552,471,100	35,827,400	42,722,600	78,550,000	631,021,100	12.45%	329,910
Madison	988,208,600	47,429,300	92,268,200	139,697,500	1,127,906,100	12.39%	1,061,701
Mathews	710,436,510	4,502,400	31,311,600	35,814,000	746,250,510	4.80%	282,931
Mecklenburg	2,119,973,754	217,971,663	121,101,000	339,072,663	2,459,046,417	13.79%	1,254,568
Middlesex	1,238,423,400	20,121,400	44,686,600	64,808,000	1,303,231,400	4.97%	311,078
Montgomery	4,556,115,600	458,514,700	1,239,199,000	1,697,713,700	6,253,829,300	27.15%	11,374,682
Nelson	1,509,845,500	24,031,300	97,112,400	121,143,700	1,630,989,200	7.43%	872,234
New Kent	1,319,684,781	*	*	*	1,319,684,781	*	644,611
Northampton	1,187,595,500	84,269,300	75,544,400	159,813,700	1,347,409,200	11.86%	1,038,788
Northumberland	1,315,833,600	8,719,100	41,615,600	50,334,700	1,366,168,300	3.68%	307,043
Nottoway	546,951,802	358,694,151	47,400,298	406,094,449	953,046,251	42.61%	2,120,540
Orange	2,030,918,100	71,827,000	35,994,700	107,821,700	2,138,739,800	5.04%	905,702
Page	1,286,610,600	62,624,400	86,234,400	148,858,800	1,435,469,400	10.37%	997,351
Patrick	913,677,400	30,429,400	75,489,800	105,919,200	1,019,596,600	10.39%	1,907,282
Pittsylvania	2,713,794,000	50,256,300	217,467,900	267,724,200	2,981,518,200	8.98%	1,472,483
Powhatan	1,708,083,300	91,887,400	105,476,600	197,364,000	1,905,447,300	10.36%	1,874,958
Prince Edward	967,627,090	44,470,275	207,606,200	252,076,475	1,219,703,565	20.67%	1,083,928
Prince George	1,577,626,300	756,574,500	51,459,600	808,034,100	2,385,660,400	33.87%	7,272,307
Prince William	32,744,282,300	2,093,438,700	293,499,700	2,386,938,400	35,131,220,700	6.79%	26,029,798
Pulaski	1,867,813,900	336,556,100	82,241,500	418,797,600	2,286,611,500	18.32%	2,596,545
Rappahannock	1,189,520,840	16,610,000	26,480,800	43,090,800	1,232,611,640	3.50%	310,314
Richmond	505,694,855	47,801,030	39,861,270	87,662,300	593,357,155	14.77%	473,376
Roanoke	5,662,439,100	326,163,500	302,400,300	628,563,800	6,291,002,900	9.99%	7,039,902
Rockbridge	1,718,860,214	74,989,100	63,651,900	138,641,000	1,857,501,214	7.46%	949,691
Rockingham	4,188,863,900	116,910,000	377,681,600	494,591,600	4,683,455,500	10.56%	3,511,600
Russell	948,370,720	40,355,700	43,656,400	84,012,100	1,032,382,820	8.14%	43,656,400
Scott	903,007,200	41,618,500	84,228,800	125,847,300	1,028,854,500	12.23%	868,346
Shenandoah	2,504,915,000	225,709,400	125,218,800	350,928,200	2,855,843,200	12.29%	2,386,312
Smyth	1,193,567,400	96,076,900	142,991,600	239,068,500	1,432,635,900	16.69%	1,506,126
Southampton	868,693,000	62,498,300	62,005,000	124,503,300	993,196,300	12.54%	833,992
Spotsylvania	8,404,756,100	430,875,600	100,951,900	531,827,500	8,936,583,600	5.95%	4,573,636
Stafford	9,211,123,100	639,565,100	551,341,000	1,190,906,100	10,402,029,200	11.45%	11,513,338
Surry	461,603,600	25,865,700	35,128,800	60,994,500	522,598,100	11.67%	487,956
Sussex	451,580,951	131,239,900	27,283,200	158,523,100	610,104,051	25.98%	1,030,400
Tazewell	1,660,876,300	159,460,300	89,727,200	249,187,500	1,910,063,800	13.05%	1,495,115
Warren	2,236,111,700	123,524,900	155,680,800	279,205,700	2,515,317,400	11.10%	2,205,725
Washington	2,795,889,600	115,778,900	252,229,900	368,008,800	3,163,898,400	11.63%	2,208,053
Westmoreland	1,154,226,890	62,708,400	24,334,700	87,043,100	1,241,269,990	7.01%	524,636
Wise	1,441,503,457	276,912,700	223,800,800	500,713,500	1,942,216,957	25.78%	2,854,067
Wythe	1,495,162,100	103,932,699	94,372,800	198,305,499	1,693,467,599	11.71%	1,070,848
York	5,196,058,300	1,858,545,500	206,395,400	2,064,940,900	7,260,999,200	28.44%	16,880,894
-							
Total Counties	\$473,625,125,616	φაა,ουυ, <del>49</del> 5,413	\$14,970,128,846	\$48,770,624,259	\$522,395,749,875	9.34%	\$475,087,501

<sup>\*</sup> Information was not provided.

## Table 5.3, continued

Comparison of Tax Exempt Value to Total Fair Market Value (FMV) of Real Estate by Locality - Tax Year 2004

		Fair Marke	t Value Tax Exemp	t Real Estate	Total FMV	Tax	<b>Taxes Lost</b>
	Fair Market Value				(Real Estate and	Exempt to	Due to
City	Real Estate	Government	Non-Government	Total Tax Exempt	Tax Exempt)	Total FMV	Exemptions
Alexandria	\$21,988,825,500	\$2,272,500,600	\$755,877,600	\$3,028,378,200	\$25,017,203,700	12.11%	\$30,134,362
Bedford	311,131,100	60,298,700	71,109,400	131,408,100	442,539,200	29.69%	1,077,546
Bristol	895,636,100	3,688,800	88,546,000	92,234,800	987,870,900	9.34%	903,901
Buena Vista	287,522,480	29,710,700	44,780,500	74,491,200	362,013,680	20.58%	595,931
Charlottesville	3,179,150,000	512,723,600	205,888,900	718,612,500	3,897,762,500	18.44%	7,832,876
Chesapeake	13,835,216,171	540,324,100	931,328,600	1,471,652,700	15,306,868,871	9.61%	18,827,473
Colonial Heights	1,108,567,700	42,223,000	52,824,000	95,047,000	1,203,614,700	7.90%	1,140,561
Covington	244,051,400	36,752,000	31,601,900	68,353,900	312,405,300	21.88%	451,136
Danville	1,865,870,800	230,318,300	204,701,300	435,019,600	2,300,890,400	18.91%	3,349,651
Emporia	301,679,200	41,166,900	16,238,800	57,405,700	359,084,900	15.99%	476,467
Fairfax	3,753,415,200	95,683,100	155,658,700	251,341,800	4,004,757,000	6.28%	2,262,076
Falls Church	2,283,619,716	72,393,900	75,873,200	148,267,100	2,431,886,816	6.10%	1,601,285
Franklin	406,330,000	30,953,600	57,755,500	88,709,100	495,039,100	17.92%	798,383
Fredericksburg	1,931,966,200	248,785,900	217,751,300	466,537,200	2,398,503,400	19.45%	4,152,181
Galax	349,710,215	27,488,500	26,353,200	53,841,700	403,551,915	13.34%	376,892
Hampton	6,925,001,600	2,233,991,100	218,241,000	2,452,232,100	9,377,233,700	26.15%	30,652,902
Harrisonburg	1,999,474,550	426,158,400	177,408,600	603,567,000	2,603,041,550	23.19%	3,742,115
Hopewell	849,244,700	109,357,000	30,962,400	140,319,400	989,564,100	14.18%	1,683,833
Lexington	391,249,700	197,655,700	261,665,200	459,320,900	850,570,600	54.00%	2,939,655
Lynchburg	3,199,343,800	261,592,700	564,785,200	826,377,900	4,025,721,700	20.53%	9,170,795
Manassas	3,447,509,400	386,138,900	181,369,700	567,508,600	4,015,018,000	14.13%	6,526,349
Manassas Park	972,382,800	61,106,500	487,600	61,594,100	1,033,976,900	5.96%	819,202
Martinsville	562,097,750	24,670,900	60,110,200	84,781,100	646,878,850	13.11%	796,942
Newport News	8,947,448,015	1,727,474,200	456,204,700	2,183,678,900	11,131,126,915	19.62%	27,732,722
Norfolk	10,255,685,100	7,107,709,200	817,093,400	7,924,802,600	18,180,487,700	43.59%	110,947,235
Norton	142,702,400	21,117,900	46,452,100	67,570,000	210,272,400	32.13%	472,990
Petersburg	1,182,628,900	110,780,100	85,333,900	196,114,000	1,378,742,900	14.22%	3,929,073
Poquoson	1,002,511,357	21,863,662	49,254,900	71,118,562	1,073,629,919	6.62%	753,857
Portsmouth	3,787,198,070	3,849,645,670	188,091,060	4,037,736,730	7,824,934,800	51.60%	58,547,183
Radford	635,210,000	228,121,300	23,195,000	251,316,300	886,526,300	28.35%	1,759,214
Richmond	12,515,094,189	2,636,398,670	668,012,125	3,304,410,795	15,819,504,984	20.89%	45,585,999
Roanoke	4,998,188,000	674,644,300	445,631,600	1,120,275,900	6,118,463,900	18.31%	13,555,340
Salem	1,405,392,800	187,347,900	149,311,900	336,659,800	1,742,052,600	19.33%	3,972,386
Staunton	1,088,588,809	131,713,704	114,520,169	246,233,873	1,334,822,682	18.45%	2,462,338
Suffolk	4,967,571,800	524,560,300	227,184,100	751,744,400	5,719,316,200	13.14%	8,262,986
Virginia Beach	31,235,630,222	3,668,944,056	816,018,616	4,484,962,672	35,720,592,894	12.56%	53,795,749
Waynesboro	1,019,486,500	55,303,800	125,692,800	180,996,600	1,200,483,100	15.08%	1,538,471
Williamsburg	1,202,692,600	76,505,800	376,510,400	453,016,200	1,655,708,800	27.36%	2,447,270
Winchester	1,939,825,102	107,677,000	223,222,400	330,899,400	2,270,724,502	14.57%	2,084,666
Total Cities	\$157,414,849,946	\$29,075,490,462	\$9,243,047,970	\$38,318,538,432	\$195,733,388,378	19.58%	\$468,159,993
Aggregate	\$631,039,975,562	\$62,875,985,875	\$24,213,176,816	\$87,089,162,691	\$718,129,138,253	12.13%	\$943,247,494

**Table 5.4**Tangible Personal Property, Machinery and Tools, Merchant's Capital, and Public Service Corporations Assesed Values and Levies by Locality - Tax Year 2004

	Tangible Personal Property		Machinery and Tools		Merchants' Capital		Public Service Corporations	
County	Values	Levies	Values	Levies	Values	Levies	Values	Levies
Accomack	\$299,596,977	\$7,290,865	\$19,777,993	\$638,628	\$0	\$0	\$206,406,693	\$1,396,160
Albemarle	704,917,431	29,751,021	16,270,780	696,389	0	0	212,162,425	1,636,013
Alleghany	59,396,156	3,251,095	104,060,387	6,191,593	0	0	83,253,702	566,246
Amelia	64,836,925	2,098,295	4,017,550	40,176	0	0	26,914,240	142,010
Amherst	189,427,224	5,713,235	75,328,955	1,506,579	6,419,574	253,574	25,490,347	158,520
Appomattox	67,825,586	2,088,665	6,204,367	217,153	7,845,555	78,456	44,101,923	298,475
Arlington	1,975,559,134	81,958,177	0	0	0	0	624,151,902	5,992,534
Augusta	521,161,070	9,140,662	133,732,440	2,540,916	0	0	172,866,940	1,010,569
Bath	52,221,200	110,679	78,700	157	0	0	1,218,373,189	6,089,965
Bedford	186,440,810	13,208,228	33,342,937	2,000,576	12,190,676	134,098	21,117,163	1,371,435
Bland	63,699,997	1,369,970	15,536,715	138,277	27,616,238	201,599	22,426,070	154,769
Botetourt	269,674,921	6,725,782	146,973,693	2,645,526	0	0	142,624,259	1,005,752
Brunswick	99,465,660	3,108,671	10,507,740	357,263	8,813,630	105,764	40,328,658	242,277
Buchanan	188,007,174	3,353,187	171,139,602	3,337,222	3,303,137	66,063	108,557,245	533,172
Buckingham	80,439,925	2,748,457	5,017,520	145,508	6,334,645	63,346	59,084,431	342,690
Campbel1	273,907,535	9,149,061	154,967,665	5,036,449	0	0	215,735,186	1,127,653
Caroline	91,076,140	5,207,902	4,560,980	159,634	2,011,970	70,420	157,793,442	1,329,894
Carroll	235,742,773	2,895,073	103,193,088	1,341,510	8,758,558	201,447	96,094,144	567,141
Charles City	44,024,717	1,453,278	8,839,855	220,997	1,236,805	34,631	29,914,950	245,303
Charlotte	77,451,588	1,448,758	12,738,249	254,765	749,910	23,997	46,213,173	286,522
Chesterfield	2,853,763,778	85,793,982	408,128,650	4,094,134	0	0	1,075,702,302	11,608,380
Clarke	150,172,098	4,949,146	24,932,872	309,208	0	0	13,548,841	100,261
Craig	28,306,182	775,324	1,222,718	26,900	236,649	8,283	7,404,426	55,812
Culpeper	346,853,183	8,607,375	63,603,835	1,272,077	0	0	98,285,489	902,425
Cumberland	56,335,116	2,213,016	1,747,243	78,626	0	0	54,900,326	422,251
Dickenson	114,581,205	1,652,475	24,523,736	389,927	751,678	78,926	57,142,084	346,588
Dinwiddie	161,175,424	6,769,112	20,159,101	665,251	0	0	92,389,210	711,397
Essex	73,567,793	2,337,943	3,042,496	106,487	1,232,474	46,218	28,801,750	204,145
Fairfax	11,643,960,142	443,188,079	95,641,028	4,370,795	0	0	3,256,669,408	38,287,277
Fauquier	660,365,238	26,510,122	11,976,773	556,920	0	0	362,631,919	3,614,763
Floyd	89,626,983	2,195,685	11,074,450	171,654	1,241,371	43,448	34,597,679	223,802
Fluvanna	142,972,903	5,193,877	2,348,392	46,968	3,861,464	142,874	162,462,759	1,120,537
Franklin	432,753,071	6,669,606	51,189,174	276,422	56,887,883	614,389	123,952,022	645,563
Frederick	815,099,176	27,197,458	237,878,499	4,757,570	0	011,009	169,121,708	1,284,813
Giles	144,749,655	2,553,975	241,355,915	2,172,203	18,773,208	140,799	112,196,011	809,192
Gloucester	223,312,173	7,832,241	3,594,660	143,786	0	0	64,006,740	653,365
Goochland	166,980,685	6,574,103	6,335,942	237,598	0	0	81,659,312	573,651
Grayson	102,722,876	1,517,445	11,277,161	180,435	573,498	38,424	26,717,935	146,949
Greene	89,419,993	4,190,200	2,427,026	48,541	0	0	36,472,249	307,962
Greensville	48,681,980	1,816,200	23,443,010	820,505	0	0	28,098,889	175,864
Halifax	290,121,034	5,303,794	107,198,300	1,350,698	0	0	776,778,376	2,880,734
				1,609,380				
Hanover	1,033,582,401	32,381,793 81,881,306	44,213,730 476,012,188		41,234,520 0	1,609,380 0	585,228,854	4,035,122
Henrico	2,727,308,328			4,760,285			896,761,677	8,603,922
Henry	353,744,712	4,662,852	308,295,277	3,668,714	026.740	0 267	116,466,969	629,426
Highland	23,781,900	349,939	93,860	939	236,740	2,367	13,992,300	94,247
Isle of Wight	237,769,618	4,895,773	641,291,991	6,092,274	0	0	190,291,597	1,313,773
James City	502,485,398	19,700,315	125,551,384	5,022,055	0	0	154,833,875	1,340,870
King and Queen	53,274,159	1,702,152	12,935,229	128,059	2,231,252	14,500	18,643,060	108,130
King George	137,866,830	4,134,295	3,096,140	77,404	0	0	253,830,593	1,956,012
King William	84,621,184	2,452,009	148,254,803	1,290,287	0	0	30,493,478	263,688

## Table 5.4, continued

Tangible Personal Property, Machinery and Tools, Merchant's Capital, and Public Service Corporations Assessed Values and Levies by Locality - Tax Year 2004

	Tangible Personal Property		Machinery and Tools		Merchants' Capital		Public Service Corporations	
County	Values	Levies	Values	Levies	Values	Levies	Values	Levies
Lancaster	160,291,900	2,346,138	280,300	4,261	8,481,358	84,814	38,101,269	168,136
Lee	140,744,987	1,859,487	76,033,581	1,072,074	4,605,327	64,935	65,831,627	432,482
Loudoun	3,046,152,719	110,280,283	40,402,400	1,119,946	0	0	862,599,901	9,312,462
Louisa	227,355,163	4,156,377	17,569,480	333,820	43,651,513	283,735	1,936,761,558	13,562,385
Lunenburg	72,728,214	2,332,670	16,513,140	297,237	0	0	31,591,620	132,685
Madison	30,490,112	2,525,132	1,244,470	68,446	3,721,938	160,043	30,628,417	232,895
Mathews	99,971,133	2,632,501	856,947	18,339	0	0	16,183,972	127,853
Mecklenburg	231,145,012	6,459,403	75,088,945	495,587	41,836,606	301,225	231,044,298	889,640
Middlesex	255,995,491	3,017,832	555,974	6,811	8,091,717	35,401	33,625,514	161,693
Montgomery	450,556,763	10,391,890	120,518,967	2,193,445	21,453,122	965,390	162,258,289	1,107,740
Nelson	105,540,364	2,950,508	1,537,849	19,223	0	0	72,852,929	542,819
New Kent	122,122,286	4,468,412	31,699	951	0	0	71,062,752	540,712
Northampton	74,916,690	2,690,125	4,814,700	108,300	1,079,000	67,437	44,969,714	294,168
Northumberland	91,298,353	3,036,681	2,476,351	89,149	3,621,715	36,217	24,261,228	147,993
Nottoway	67,823,023		16,417,066	205,214	0	0	46,610,810	262,804
Orange	258,467,188	5,567,463	56,049,585	1,026,268	34,913,641	139,655	120,965,367	1,020,649
Page	149,736,225		25,331,885	506,638	0	0	51,829,281	348,681
Patrick	139,876,190		38,362,945	521,736	0	0	40,820,128	204,210
Pittsylvania	171,030,010	8,394,266	34,479,460	1,551,576	12,614,550	346,901	287,472,297	1,521,905
Powhatan	164,240,624		6,742,835	242,742	0	0	62,693,178	597,870
Prince Edward	92,330,494	2,614,927	4,208,100	134,659	49,215,525	344,508	65,518,460	284,482
Prince George	184,152,045	7,001,952	18,726,391	280,896	0	0	73,700,673	663,317
Prince William	2,979,470,066		16,202,912	324,058	0	0	1,251,133,688	13,422,857
Pulaski	248,844,885	4,855,856	179,479,602	2,692,194	6,499,105	311,957	99,110,810	618,378
Rappahannock	53,605,411	1,714,038	0	0	0	0	21,791,439	156,898
Richmond	50,489,420	1,649,297	4,595,610	22,978	1,576,270	55,169	38,631,928	233,883
Roanoke	579,311,774		40,407,595	1,212,228	0	0	207,774,450	2,376,754
Rockbridge	171,695,278	6,143,248	8,963,756	246,503	0	0	87,857,810	6,010,927
Rockingham	465,872,395		273,924,260	6,985,070	84,109,930	731,757	0	0
Russell	243,283,849	3,766,494	102,287,891	1,687,752	417,300	26,763	227,032,581	1,368,712
Scott	168,246,879		27,536,967	198,266	16,905,898	121,722	63,015,650	437,696
Shenandoah	282,192,004	7,986,706	75,037,263	2,146,066	35,355,965	212,136	148,765,949	1,072,245
Smyth	189,496,695		86,427,142	1,037,126	44,690,302	178,761	1,040,088,101	659,232
Southampton	166,486,276	4,770,775	24,846,374	592,647	5,689,205	28,446	93,072,608	625,645
Spotsylvania	618,966,133		442,504	1,103,255	0		104,796,531	959,564
Stafford	694,789,545		14,842,690	111,320		*	224,778,282	1,870,750
Surry	38,322,944			2,753	0	0	1,651,268	
Sussex	64,306,869		19,619,610	951,551	6,684,265	66,843	54,235,183	377,983
Tazewell	349,434,014	6,577,640	34,503,100	690,062	21,888,000	941,184	104,902,133	639,471
Warren	418,543,458		20,185,300	453,942	0	0	54,718,870	433,852
Washington	382,169,644		197,201,225	3,056,619	6,643,500	102,974	191,812,627	1,154,458
Westmoreland	124,665,860		4,905,060	73,576	11,029,260	49,595	32,966,660	206,208
Wise	353,557,093		249,744,565	2,872,063	27,510,435	784,048	97,876,964	564,429
Wythe	228,166,564		87,162,558	1,307,438	68,077,543	381,234	131,674,743	712,895
York	506,773,577	17,631,227	35,465,105	1,418,604	0	0	417,537,222	3,241,540
Total Counties	\$45,050,483,780	\$1,484,527,220	\$6,201,434,283	\$111,678,805	\$917,965,365	\$11,471,158	\$21,544,300,699	\$187,824,521

## Table 5.4, continued

Tangible Personal Property, Machinery and Tools, Merchant's Capital, and Public Service Corporations Assesed Values and Levies by Locality - Tax Year 2004

	<b>Tangible Personal Property</b>		Machinery and Tools		Merchants' Capital		Public Service Corporations	
City	Values	Levies	Values	Levies	Values	Levies	Values	Levies
Alexandria	\$1,391,110,122	\$55,263,711	\$17,984,604	\$809,307	\$0	\$0	\$773,918,489	\$7,737,206
Bedford	41,589,550	706,026	30,429,900	395,589	0	0	10,437,161	89,709
Bristol	34,747,388	229,372	17,859,218	117,871	0	0	16,764,883	16,929,179
Buena Vista	27,986,920	1,308,907	8,876,662	377,258	0	0	10,406,172	94,087
Charlottesville	196,670,423	8,227,461	5,230,164	219,667	0	0	150,341,826	1,648,678
Chesapeake	1,456,763,635	57,814,421	82,422,030	2,637,505	0	0	878,685,271	11,265,730
Colonial Heights	103,173,251	3,611,096	4,125,320	82,606	0	0	31,005,049	372,085
Covington	18,875,265	991,281	77,683,500	4,295,898	0	0	20,225,603	134,187
Danville	256,502,968	7,216,989	97,002,334	1,455,035	0	0	106,464,056	440,544
Emporia	29,245,242	900,102	3,310,048	165,502	0	0	21,419,734	185,815
Fairfax	263,305,854	7,519,219	1,241,534	40,846	0	0	115,282,429	1,077,208
Falls Church	25,376,042	1,195,212	0	0	0	0	30,173,766	330,333
Franklin	46,194,545	2,078,756	718,196	14,364	0	0	8,656,346	79,316
Fredericksburg	177,086,933	5,290,972	13,571,190	108,570	0	0	81,681,301	727,609
Galax	50,665,602	707,036	61,559,890	874,150	0	0	14,540,055	102,410
Hampton	872,789,711	33,299,496	61,638,068	1,849,172	0	0	249,577,246	3,213,585
Harrisonburg	262,790,000	5,238,288	94,200,700	1,884,014	0	0	50,905,028	319,670
Hopewell	121,931,204	3,711,627	123,026,242	3,752,300	0	0	347,054,661	4,168,816
Lexington	35,018,627	1,100,194	40,745	1,609	0	0	15,928,357	104,628
Lynchburg	441,221,304	14,326,338	106,245,785	3,210,191	0	0	25,901,179	322,109
Manassas	280,563,530	8,541,199	147,543,575	3,688,589	0	0	78,835,958	915,931
Manassas Park	104,216,526	3,647,113	929,945	32,548	0	0	20,986,785	279,214
Martinsville	104,308,792	2,509,618	26,576,875	491,672	0	0	27,043,443	258,443
Newport News	1,033,631,456	40,679,018	335,470,646	11,741,474	0	0	148,484,398	1,920,948
Norfolk	1,608,268,554	52,317,019	172,990,323	6,955,569	0	0	724,270,297	10,244,715
Norton	2,155,600	15,089	3,394,875	62,805	0	0	31,361,047	221,967
Petersburg	199,300,129	6,249,593	60,010,774	2,278,907	0	0	95,840,293	1,326,870
Poquoson	120,706,479	3,612,056	0	0	0	0	12,490,832	136,987
Portsmouth	629,859,540	21,899,311	83,737,220	2,512,939	0	0	71,226,090	1,076,211
Radford	47,318,054	1,140,307	36,750,200	646,804	0	0	21,811,483	153,611
Richmond	981,158,807	34,118,010	667,443,587	15,349,781	0	0	256,652,458	3,357,445
Roanoke	647,908,812	22,139,380	84,482,233	2,914,640	0	0	329,280,177	4,152,754
Salem	293,042,288	10,883,405	75,122,937	2,403,934	0	0	33,617,167	396,683
Staunton	173,487,541	3,465,480	9,722,127	123,316	0	0	62,413,615	632,350
Suffolk	575,616,617	19,133,100	45,969,460	1,448,038	0	0	153,824,486	1,690,186
Virginia Beach	3,348,406,160	118,400,842	135,885,733	1,358,857	0	0	624,747,515	7,592,325
Waynesboro	74,787,402	3,686,632	91,713,850	2,751,416	0	0	73,817,123	635,704
Williamsburg	68,187,210	2,380,904	83,090	2,908	0	0	56,085,328	303,376
Winchester	153,081,264	5,004,026	114,813,086	1,492,570	0	0	52,846,395	333,891
Total Cities	\$16,299,049,347	\$570,558,606	\$2,899,806,666	\$78,548,222	\$0	\$0	\$5,835,003,502	\$84,972,515
Aggregate	\$61,349,533,127	\$2,055,085,826	\$9,101,240,949	\$190,227,027	\$917,965,365 \$	11,471,158	\$27,379,304,201	\$272,797,036

- A local license tax may be imposed on gross receipts under the Code of Virginia, Section 58.1-3706.
- Data are based on information provided by the local Commissioners of the Revenue and Assessors.
- Tangible personal property includes farm animals and machinery, automobiles, watercraft, aircraft, motor vehicles, household goods and personal effects, business property, etc.

## Table 5.4, continued

- Some localities exempt certain of these categories from taxation.
- Machinery and Tools includes machinery and equipment used in a manufacturing, mining, processing or reprocessing, radio and television broadcasting, dairy, or laundry business.
- Merchants' Capital includes inventory of stock on hand, daily rental property, and all tangible personal property for sale.
- Property of Public Service Corporations (PSCs) includes merchants' capital and real estate taxed at the real estate rate, and tangible personal property (motor vehicles, etc.) taxed at the tangible personal property rate.

### **Directory**

# Virginia Department of Taxation Administration

Main Street Centre 600 East Main Street Richmond, VA 23219

**Customer Services** 

3600 Centre 3610 West Broad Street Richmond, VA 23230

**General Mailing Address** 

Virginia Department of Taxation

P.O. Box 1880

Richmond, VA 23218-1880

This and other economic and demographic data may be found

on the University of Virginia's Weldon Cooper Center for

Public Service (CPS) website at

http://www.virginia.edu/coopercenter/vastat or contact John Knapp at (434) 982-5604 or by e-mail at knapp@virginia.edu.

This report prepared by the Virginia Department of Taxation Office of Policy Development

Internet: http://www.tax.virginia.gov

#### Virginia Department of Taxation - District Office

#### **Norfolk District Office**

6340 Center Drive, Building 7, Suite 101 Norfolk, VA 23502-4193 (757) 455-3810